## Umatilla County

Board of County Commissioners



#### **BOARD OF COMMISSIONERS' MEETING**

Wednesday, March 20, 2019, 1:30 p.m. Umatilla County Courthouse, Room 130

- A. Call to order
- B. Pledge of Allegiance
- C. Chair's introductory comments and opening statement
- D. Business items:
  - 1. COUNTY TEXT AMENDMENT #T-19-078, PLAN AMENDMENT #P-122-19, and ZONING MAP AMENDMENT #Z-313-19 to Co-adopt City of Stanfield Urban Growth Boundary (UGB) Adjustment.

The City of Stanfield requests the County co-adopt a proposed change to the city's UGB that would remove 110 acres of industrial land and 28 acres of open space from within the UGB and replace it with 110 acres of land to be rezoned from Exclusive Farm Use (EFU) to City Industrial, and annexed into the City. The criteria of approval are found in Umatilla County Development Code 152.750-152.755 and the Joint Management Agreement between the City and County.

2. **PLAN AMENDMENT #P-123-19**; Amend the Exception for Local Access Improvements set forth in Umatilla County Ordinance 2003-09, which Ordinance is a part of the County's Transportation System Plan.

The applicant, TA Operating, LLC, requests to amend County Ordinance 2003-09 and the Umatilla County Transportation System Plan, consistent with the Land Use Board of Appeals' opinion in Space Age Fuel. The proposed amendment addresses concerns found in Express and Space Age Fuels v. Umatilla County, 54 Or LUBA 571,597 (2007) and Space Age Fuel, Inc. v. Umatilla County, 72 Or LUBA 92, 100-01 (2015). The criteria of approval for amendments are found in Umatilla County Development Code 152.750-152.755.

J. Adjournment

## TEXT AMENDMENT #T-19-078, PLAN AMENDMENT #P-122-19, AND ZONING MAP AMENDMENT #Z-313-19

## CITY OF STANFIELD, C/O BLAIR LARSON, CITY MANAGER, APPLICANT

UNION PACIFIC RAILROAD & WINDBLOWN RANCH LLC, OWNERS

**Co-adopt City of Stanfield Urban Growth Boundary (UGB) Adjustment** 

# Umatilla County

Department of Land Use Planning



#### DIRECTOR ROBERT WALDHER

#### MEMO

LAND USE PLANNING, ZONING AND PERMITTING

CODE ENFORCEMENT

SOLID WASTE COMMITTEE

SMOKE MANAGEMENT

GIS AND MAPPING

RURAL ADDRESSING

LIAISON, NATURAL RESOURCES & ENVIRONMENT TO: Umatilla County Board of Commissioners (BCC)FROM: Bob Waldher, DirectorDATE: March 12, 2019

#### RE: March 20, 2019 BCC Hearing Co-adoption of City of Stanfield UGB Adjustment Plan Amendment, #P-122-19 Zone Map Amendment, #Z-313-19 Text Amendment, #T-19-078

#### **Background Information**

The City of Stanfield requests the County co-adopt a proposed change to the City's Urban Growth Boundary (UGB). The proposed change would remove land from the UGB located along the west boundary of the City's UGB and add an equal amount of land to the UGB from the southeast side of the City.

The proposal basically swaps land out of the UGB in one area and adds land to the UGB in another area. The proposal specifically removes 110 acres of industrial land along with 28 acres of Open Space from the UGB and rezones the land to Exclusive Farm Use (EFU). The removal of this land would be replaced by 110 acres of EFU zoned land, to be designated Industrial. This area added to the City's UGB is nearby available City services and is better situated for the City's future Industrial needs.

The UGB amendment is requested to support efforts to make City industrial-zoned property more attractive to industrial site selectors and the industries they represent, and to provide the City of Stanfield with large industrial parcels that are located closer to City utilities and ready for development.

#### Criteria of Approval

The criteria of approval for amendments are found in Umatilla County Development Code 152.750-152.755 and the Joint Management Agreement (JMA) between the City and County. Provisions for Adjusting a UGB are contained in Oregon Administrative Rules (OAR) 660-024-0070 (UGB Adjustments).

#### Conclusion

Per the provisions of the JMA, the City of Stanfield is responsible for preparing and/or reviewing all legislative and quasi-judicial amendments to the City Comprehensive Plan text and map(s). All adopted amendments to the City's Comprehensive Plan and/or maps affecting the Urban Growth Area (UGA) or UGB shall be referred to the County for

#### Memo

BCC Public Hearing – March 20, 2019 Co-adoption of City of Stanfield UGB Adjustment

adoption as amendments to the County Plan. The County has a responsibility to review and adopt the amendments approved by the City for these to be applicable in the UGA.

The process of approval by the County involves review by the County Planning Commission with a recommendation to the BCC. The Planning Commission recommended approval at a public hearing on February 28, 2019. The BCC must make a decision whether or not to co-adopt the proposed change to the City of Stanfield UGB.

#### Attachments

The following attachments have been included for review by the Planning Commission:

- County Preliminary Findings and Conclusions
- Property Identification Maps
- Stanfield Area Current Comprehensive Plan Map
- Stanfield Area Proposed Comprehensive Plan Map
- Stanfield Area Zoning Map
- Stanfield Subject Area Soil Types Map
- Traffic Impact Analysis
- City Planning Staff Report

#### UMATILLA COUNTY BOARD OF COMMISSIONERS FINAL FINDINGS AND CONCLUSIONS CO-ADOPTION OF CITY OF STANFIELD UGB ADJUSTMENT TEXT AMENDMENT (File #T-19-078) PLAN AMENDMENT (File #P-122-19) ZONING MAP AMENDMENT (File #Z-313-19)

#### I. OVERVIEW

Applicants:	City of Stanfield PO Box 369 Stanfield, OR 97875	Windblown Ranch, LLC 32327 Oregon Trail Road Echo, OR 97826
Property Owners:	Windblown Ranch, LLC 32327 Oregon Trail Road Echo, OR 97826	Union Pacific Railroad 1400 Douglas St #Stop 1690 Omaha, NE 68179
Proposed Action:	change to the City's Urban proposed change would rem	sts the County co-adopt a proposed Growth Boundary (UGB). The nove land from the UGB located along ty's UGB and add an equal amount of outheast side of the City.
	adds land to the UGB in and removes 110 acres of indust Space from the UGB and re (EFU). The removal of this EFU zoned land, to be desig	os land out of the UGB in one area and other area. The proposal specifically rial land along with 28 acres of Open zones the land to Exclusive Farm Use land would be replaced by 110 acres of mated Industrial. This area added to vailable City services and is better Industrial needs.
	industrial-zoned property mand the industries they repre	uested to support efforts to make City ore attractive to industrial site selectors esent, and to provide the City of al parcels that are located closer to City opment.
Subject Property:	29, Section 31, Tax Lot 130	Ided from UGB: Township 4N, Range 0 and portions of Tax Lot 1100; Fax Lot 1101 and portion of Tax Lots
		ded in UGB: Township 3N, Range 29, 2000, 2100, 2200, 2300, and 2400

designation of General Industrial. the City. Both tracts of land involved in the UGB adjustment are undeveloped. The area proposed to be included in the UGB is currently

Plan designation of North-South Agriculture.

The area proposed for inclusion into the UGB currently has a County Comprehensive Plan designation of North South Agriculture and will receive a new City Comprehensive Plan

(See attached mapping for an overview of the subject property

Current and proposed Comprehensive Plan designations are shown in the attached exhibits. The area proposed for removal from the UGB has a City Comprehensive Plan designation of General Industrial, Transportation Industrial and Open Space. The area removed from the UGB will receive a new County Comprehensive

included in the proposed request)

Current zoning designations are shown in the attached exhibits. The area proposed for removal from the UGB has a City zoning designation of General Industrial, Transportation Industrial and Open Space. The area removed from the UGB will receive a new County zoning designation of Exclusive Farm Use (EFU).

The area proposed for inclusion into the UGB currently has a County zoning designation of EFU and will receive a new City zoning designation of General Industrial as it will be annexed into

The area to be excluded from the UGB consists of un-cultivated land on the northern portion and is bisected on the southern portion by several Union Pacific and BNSF rail lines. Land surrounding this tract is also undeveloped and primarily uncultivated, with the exception of irrigated parcels to the south near the Umatilla River.

cultivated and was recently farmed for dryland wheat. However it is less productive than other nearby farmland as there are no irrigation water rights associated with the property. The tract is bisected by a Bonneville Power Administration Easement and the Furnish Ditch irrigation canal. Lands immediately adjacent to the tract are also primarily undeveloped and are either uncultivated, or farmed for dryland crops.

The subject property does not contain irrigation water rights.

**Comp. Plan Designation:** 

**Zoning:** 

Land Use:

Irrigation:

Soil Types:

High Value Soils are defined in UCDC 152.003 as Land Capability Class I and II. As shown in the attached soils map, neither the land proposed to be brought into the UGB nor the land proposed for removal is irrigated, and the subject property does not include water rights. In addition, it does not appear that the subject property historically had water rights. Therefore, the predominate soil types associated with the subject property are considered nonhigh value and are presented below:

Soil Name, Unit Number, Description	Land Capability Class		
	Dry	Irrigated	
89B: Shano silt loams, 2 to 7 percent slopes	IVe	IIe	
89D: Shano silt loams, 12 to 25 percent slopes	IVe	IVe	
1B: Adkins fine sandy loam, 0 to 5 percent slopes	IVe	IIe	
1C: Adkins fine sandy loam, 5 to 25 percent north slopes	IVe	IVe	
27A: Esquatzel silt loam, 0 to 3 percent south slopes	IIIc	Ι	
2C: Adkins fine sandy loam gravelly substratum, 5 to 25 percent slopes	IVe	IVe	
95B: Taunton fine sandy loam, 1 to 7 percent slopes	IVe	IVe	
	<b>C1</b> 1 1		

Soil Survey of Umatilla County Area, 1989, NRCS. The suffix on the Land Capability Class designations are defined as "e" – erosion prone, "c" – climate limitations, "s" soil limitations and "w" – water (Survey, page. 172).

**Utilities:** 

The area proposed to be excluded from the UGB is undeveloped and does not have nearby access to public utilities. The area proposed to be brought into the UGB is located in close proximity to existing City water and sewer mainlines along Highway 395.

The City of Stanfield includes there is sufficient capacity in the City's water and sewer systems to service the area for future industrial development.

**Transportation:** 

Lands proposed for removal from the UGB are generally located on the west side of Stanfield, along and adjacent to the Union Pacific and BNSF Railroad line. Access to area is from Highway 395, north of Stanfield.

Lands proposed for inclusion into the UGB are located near the northeast quadrant of the Interstate-84/Stanfield Interchange and must demonstrate compliance with the I-84/Highway 395 Interchange Area Management Plan (IAMP).

In order to comply with the requirements of Statewide Planning Goal 12 (transportation) and the requirements of the IAMP, the applicant has provided a Traffic Impact Analysis (TIA). (See attached TIA) Public Hearings:A Public Hearing to be held before the Umatilla County Planning<br/>Commission and City of Stanfield Planning Commission is<br/>scheduled for Wednesday, February 13, 2019 at 6:00 PM in the<br/>cafeteria of Stanfield Secondary School, 1120 N Main Street,<br/>Stanfield, OR.

A subsequent Public Hearing for Co-adoption of the request will be held before the Umatilla County Board of Commissioners and is scheduled for **Wednesday**, **March 20**, **2019** at 1:30 PM in Room 130 of the Umatilla County Courthouse, 216 SE Fourth Street, Pendleton, OR.

#### II. JOINT MANAGEMENT AGREEMENT

The City and County are authorized under the provisions of Oregon Revised Statutes (ORS) 190 to enter into intergovernmental agreements for the performance of any functions that the City or County has authority to perform. The City of Stanfield and Umatilla County entered into a Joint Management Agreement (JMA) on July 22, 2002. The JMA requires the City and County to have coordinated and consistent comprehensive plans which establish an UGB and a plan for the Urban Growth Area (UGA) within the UGB.

Statewide Planning Goal 2 (Land Use Planning) requires that the City and County maintain a consistent and coordinated plan for the UGA when amending their respective comprehensive plans, and Statewide Planning Goal 14 (Urbanization) requires that the establishment and change of a UGB shall be through a cooperative process between the City and County.

Per the provisions of the JMA, the City of Stanfield is responsible for preparing and/or reviewing all legislative and quasi-judicial amendments to the City Comprehensive Plan text and map(s). All adopted amendments to the City's Comprehensive Plan and/or maps affecting the UGA or UGB shall be referred to the County for adoption as amendments to the County Plan. The County must adopt the amendments approved by the City for these to be applicable in the UGA. The process of approval by the County involves review by the County Planning Commission with a recommendation to the Board of County Commissioners (BCC). The BCC must also hold a public hearing(s) and make a decision whether or not to co-adopt the proposed change to the City of Stanfield UGB.

Procedures for annexation shall be in accordance with relevant methods and procedures in ORS and city ordinances. At the time of annexation, the city shall apply the appropriate zoning designation to the property and amend the City Zoning Map accordingly.

#### III. AMENDMENT ANALYSIS

Provisions for Adjusting a UGB are contained in Oregon Administrative Rules (OAR) 660-024-0070 (UGB Adjustments). The following contains an analysis of why the proposed amendment meets the provisions of the OAR. The standards for approval are provided in <u>underlined text</u> and the responses are indicated in standard text.

#### Oregon Administrative Rules: 660-024-0070 UGB Adjustments

(1) A local government may adjust the UGB at any time to better achieve the purposes of Goal 14 and this division. Such adjustment may occur by adding or removing land from the UGB, or by exchanging land inside the UGB for land outside the UGB. The requirements of section (2) of this rule apply when removing land from the UGB. The requirements of Goal 14 and this division [and ORS 197.298] apply when land is added to the UGB, including land added in exchange for land removed. The requirements of ORS 197.296 may also apply when land is added to a UGB, as specified in that statute. If a local government exchanges land inside the UGB for land outside the UGB, the applicable local government must adopt appropriate rural zoning designations for the land removed from the UGB prior to or at the time of adoption of the UGB amendment and must apply applicable location and priority provisions of OAR 660-024-0060 through 660-020-0067.

**County Finding:** The proposed UGB adjustment is consistent with item (1) above as it exchanges land inside the UGB for land outside the UGB to better achieve the purposes of goal 14. The 110 acres of land to be removed from the UGB is currently zoned for industrial development. In order to meet the requirement to "adopt appropriate rural zoning designations," the 110 acres to be removed from the UGB will be rezoned to the County EFU zoning designation.

(2) <u>A local government may remove land from a UGB following the procedures and requirements of ORS 197.764</u>. Alternatively, a local government may remove land from the UGB following the procedures and requirements of 197.610 to 197.650, provided it determines:

**County Finding:** The City is submitting this proposed UGB amendment in accordance with the procedures and requirements of 197.610 to 197.650, as justified below.

(a) The removal of land would not violate applicable statewide planning goals and rules;

**County Finding:** As demonstrated in the attached City of Stanfield findings document, the proposed UGB adjustment is consistent with each of the statewide planning goals.

(b) The UGB would provide a 20-year supply of land for estimated needs after the land is removed, or would provide roughly the same supply of buildable land as prior to the removal, taking into consideration land added to the UGB at the same time;

**County Finding:** The proposed UGB adjustment is a 110-acre for 110-acre swap with no net gain or loss in developable land; therefore the 20-year land supply is unchanged.

(c) Public facilities agreements adopted under ORS 195.020 do not intend to provide for urban services on the subject land unless the public facilities provider agrees to removal of the land from the UGB and concurrent modification of the agreement;

**County Finding:** No urban services are currently provided to the area proposed to be removed from the UGB, nor would they be provided once it is removed until such time as this area is brought back into the UGB.

(d) <u>Removal of the land does not preclude the efficient provision of urban</u> services to any other buildable land that remains inside the UGB; and

**County Finding:** The subject properties are on the edge of the UGB and there are no properties within the UGB to the south or west of the area to be removed. Therefore, efficient provision of urban services to any other buildable land that remains inside the UGB is not precluded.

(e) The land removed from the UGB is planned and zoned for rural use consistent with all applicable laws.

**County Finding:** The 110 acres to be removed from the UGB will be rezoned to County EFU, the rural designation that it had prior to being included in the UGB. This criteria is met because the zone change is taking place concurrently with the UGB adjustment.

(3) Notwithstanding sections (1) and (2) of this rule, a local government considering an exchange of land may rely on the land needs analysis that provided a basis for its current acknowledged plan, rather than adopting a new need analysis, provided:

(a) The amount of buildable land added to the UGB to meet:

(A) A specific type of residential need is substantially equivalent to the amount of buildable residential land removed, or

(B) The amount of employment land added to the UGB to meet an employment need is substantially equivalent to the amount of employment land removed, and

(b) The local government must apply comprehensive plan designations and, if applicable, urban zoning to the land added to the UGB, such that the land added is designated:

(A) For the same residential uses and at the same housing density as the land removed from the UGB, or

(B) For the same employment uses as allowed on the land removed from the UGB, or

(C) If the land exchange is intended to provide for a particular industrial use that requires specific site characteristics, only land zoned for commercial or industrial use may be removed, and the land added must be zoned for the particular industrial use and meet other applicable requirements of ORS 197A.320(6).

**County Finding:** The amount of buildable land proposed to be added (110 acres) is equivalent to the amount of buildable land proposed to be removed from the UGB (110 acres). The land to be removed is currently zoned for industrial development; the land to be added will also be zoned for industrial development. These criteria are met; therefore no new population forecast or lands need analysis is required.

#### VI. DECISION

Based upon the foregoing Findings of Fact and Conclusions of Law, where it has been demonstrated the request is in compliance with the City and County Comprehensive Plans, The Stanfield Joint Management Agreement, and the State Administrative Rules for an Urban Growth Boundary Adjustment, the applicant's request is approved.

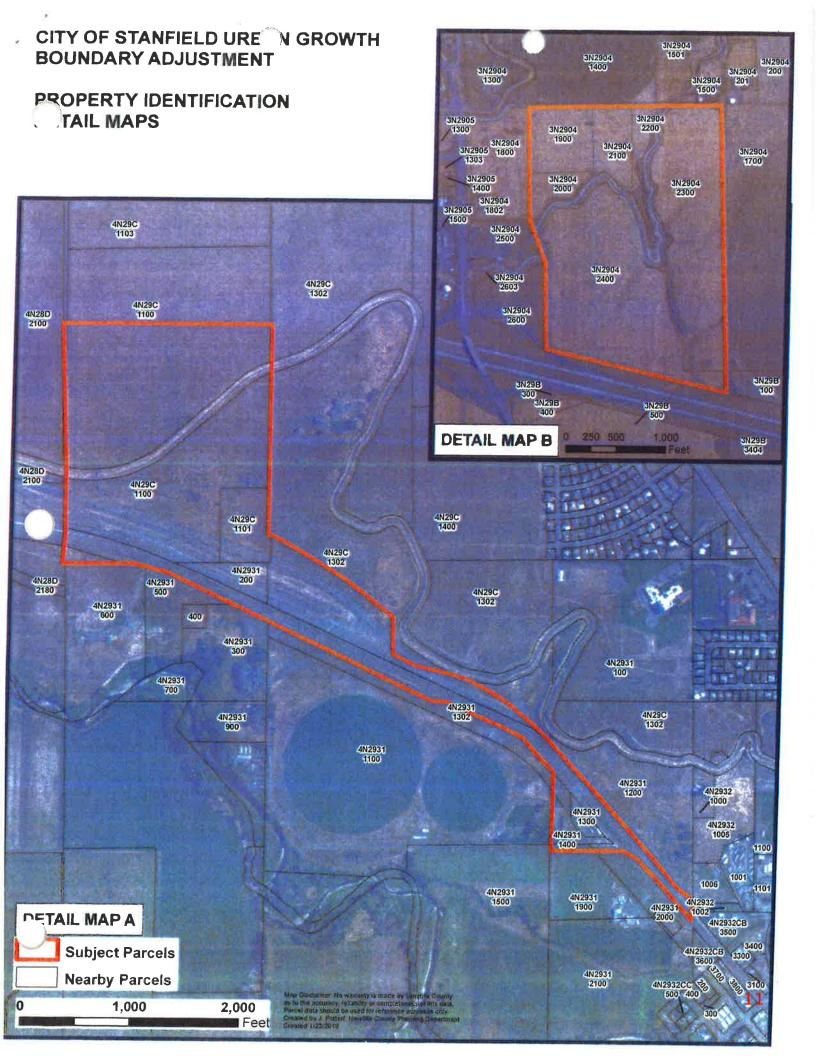
DATED this \_\_\_\_\_ day of \_\_\_\_\_\_, 20\_\_\_\_.

UMATILLA COUNTY BOARD OF COMMISSIONERS

William J. Elfering, Commissioner

George L. Murdock, Commissioner

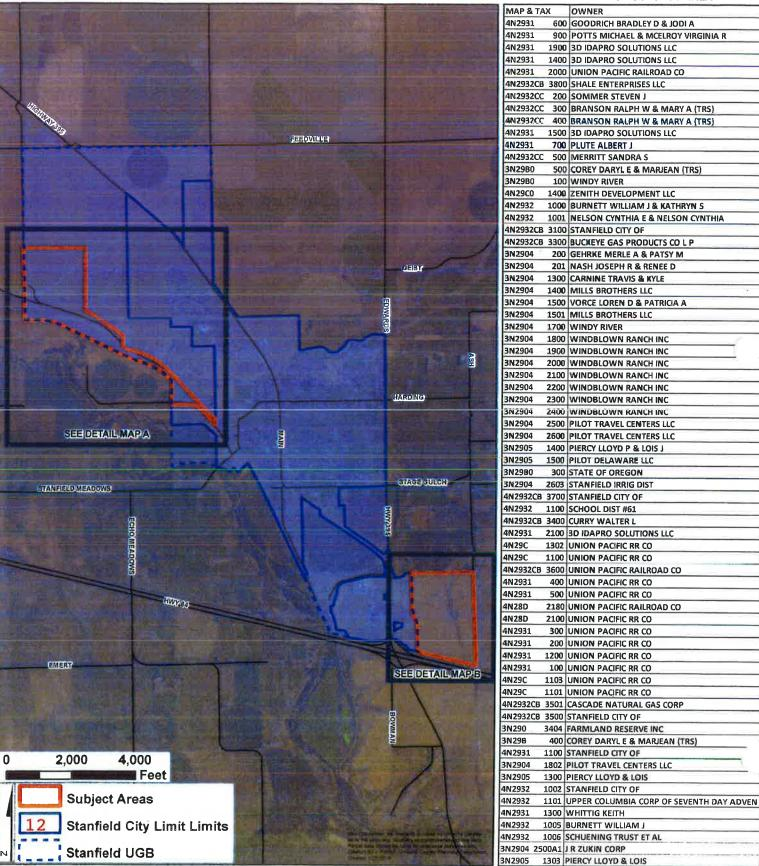
John Shafer, Commissioner

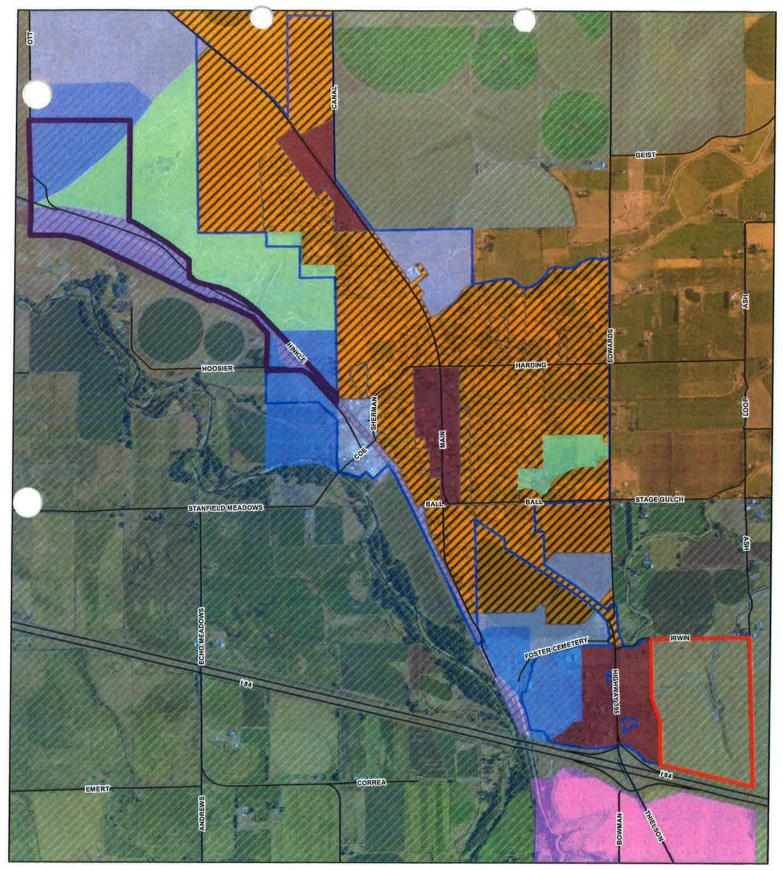


## APPLICANT: CITY OF STAN ELD & WINDBLOWN RANC OWNER: UNION PACIFIC RAILROAD & WINDBLOWN RANCH APPLICATION FOR: URBAN GROWTH BOUNDARY ADJUSTMENT

SEE ADDITIONAL PAGE FOR AREA DETAIL MAPS

#### NOTIFIED LANDOWNERS WITHIN 750 FEET OF SUBJECT AREA






## STANFIELD AREA CURRENT COMPREHENSIVE MAP




🔲 IN

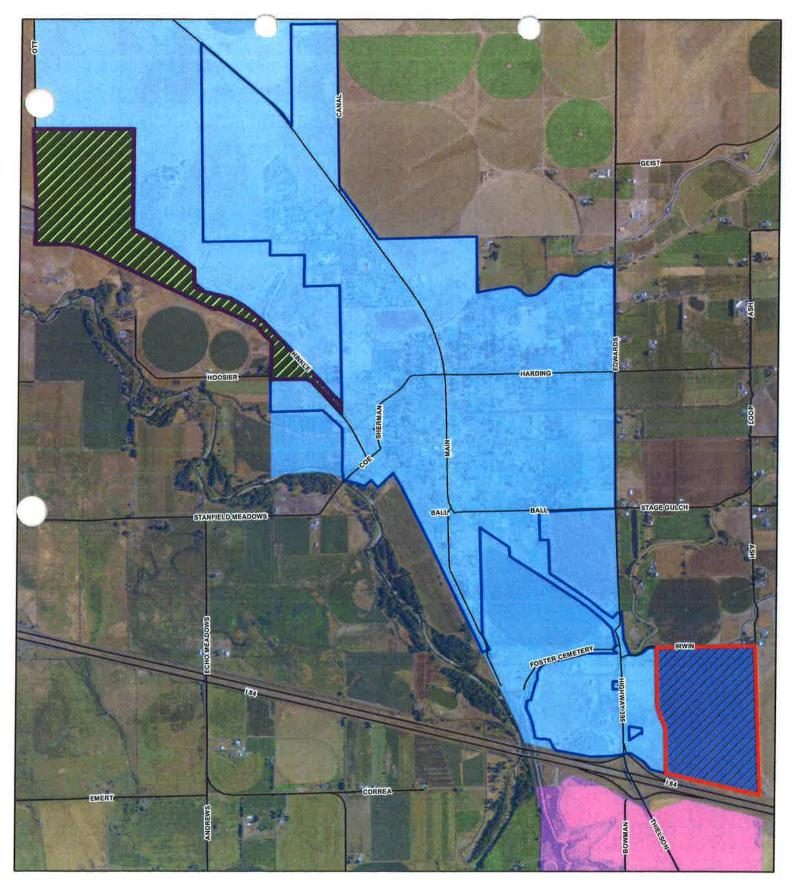
ea <u>City Zoning</u> Ceneral Industrial Transportation Industrial Open Space Residential

Light Industrial Downtown District Stanfield City Limits Echo UGB County Comprehensive Industrial North/South Ag Region West County Irrigation



West County Irrigation District Map Disclaimer: No warranty is made by Umalik Quity as to the accuracy, reliability or completeness of this data. Parcel data should be used for reference purposes only. Created by J. Potterf, Umatilla County Planning Department Created 11/7/2018





## STANFIELD AREA PROPOSED COMPREHENSIVE MAP



IN 🔼


City Zoning 🚾 General Industrial Stanfield City Limits

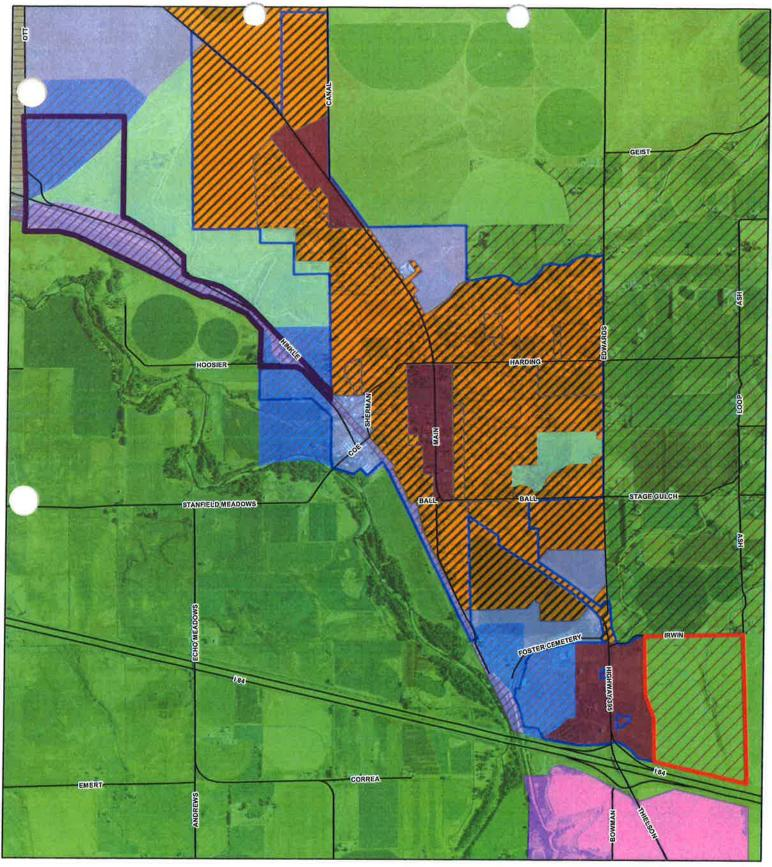
Echo UGB 120

County Comprehensive Plan Stanfield UGB Z North South Ag Region

Feet 500 1,000 2,000

Map Disclaimer: No warranty is made by Umatil Surty as to the accuracy, reliability or completeness of this data. Parcel data should be used for reference purposes only. Created by J. Potterf, Umatilia County Planning Department Created 11/5/2018





## STANFIELD AREA CURRENT ZONING MAP



**I**IN

City Zoning 🜌 General Industrial

📨 Transportation Industrial 🛛 🧱 Downtown District **Open Space** 🚧 Residential

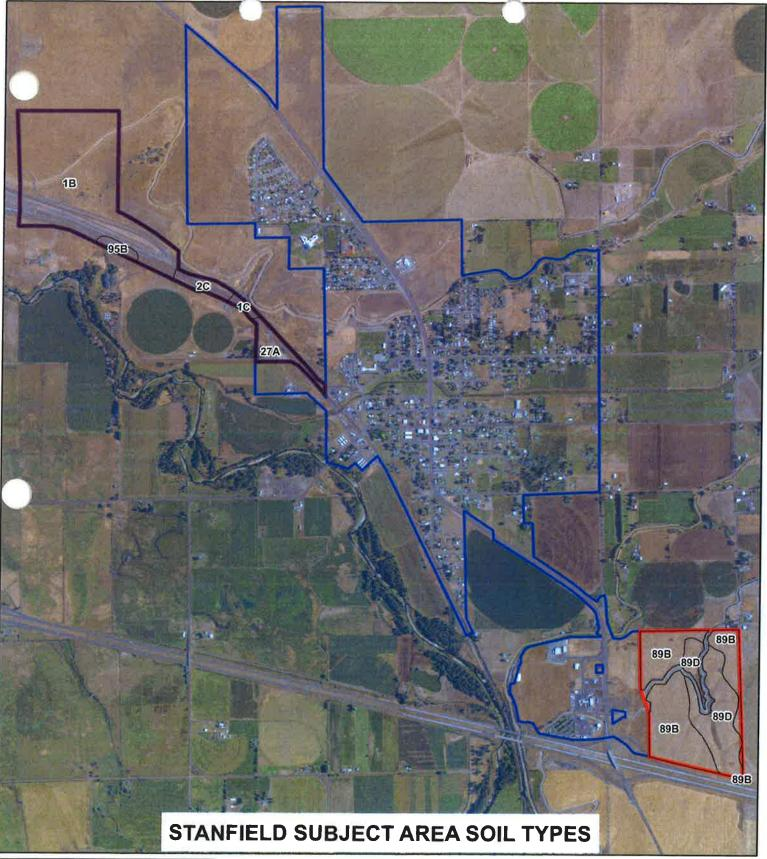
Light Industrial Stanfield City Limits Echo UGB

**County Zones** EFU 🗾 EFU-40 EFU/FI



Map Disclaimer: No warranty is made by Umalille County as to the accuracy, reliability or completeness of this data. Parcel data should be used for reference purposes only. Created by J. Potterf, Umalilla County Planning Department Created 11/6/2018






SOIL MAP	SOILNAME	LAI	ND CAPABILITY
SYMBOL	JULINAME		CLASS
89B	SHANO	DRY: IVe	IRRIGATED: Ile
189D	SHANO	DRY: IVe	IRRIGATED: IVe
/ 18	ADKINS	DRY: IVe	IRRIGATED: Ile
10	ADKINS	DRY: IVe	IRRIGATED: IVe
27A	ESQUATZEL	DRY: IIIc	IRRIGATED: I
2C	ADKINS	DRY: IVe	IRRIGATED: IVe
95B	TAUNTON	DRY: Vle	IRRIGATED: IVe

UGB Swap Area



Feet 0 500 1,000 2,000

Map Disclaimer: No warranty is made by Umatilia County as to the accuracy, reliability or completeness of this data. Parcel data should be used for reference purpose bely. Created by J. Potterf, Umatilia County Planning Department Created 11/5/2018



TRANSIGHT	
CONSULTING, LLB Transportation Engriseering and Planning Services	

Date:	February 19, 2018
To:	Blair Larsen, City Manager, City of Stanfield
	Jeff Wise, PE, ODOT
From:	Joe Bessman, PE
Project Reference No.:	1066
Project Name:	City of Stanfield UGB Amendment



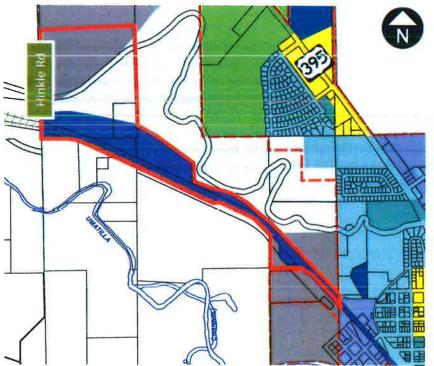
The purpose of this memorandum is to address the requirements within Oregon Administrative Rule 660-12 (commonly referred to as the Transportation Planning Rule) for a proposed 110-acre Urban Growth Boundary (UGB) amendment in the City of Stanfield, Oregon. The proposed plan is to add approximately 110.6 acres of land on the northeast quadrant of the I-84/US 395 service interchange that is currently designated *Exclusive Farm Use 40-acre Minimum* (EFU-40) into the UGB as *General Industrial*. Simultaneously, the City plans to remove 138 acres zoned *Open Space* (28 acres) and *Transportation Industrial/General Industrial* (110 acres) located along Hinkle Road and the Burlington Northern Santa Fe (BNSF) railroad. Figure 1 illustrates the location of the lands proposed to be included within the City's UGB, and Figure 2 illustrates the lands proposed for exclusion as part of the land exchange.


It is acknowledged that the proposed land exchange will need to demonstrate compliance with the Stanfield Interchange Area Management Plan (IAMP), a long-range plan on methods to manage property and land uses in the vicinity of the I-84/US 395 interchange. The IAMP was developed in 2005 and adopted as an amendment to the City's Transportation System Plan.

The lands that are proposed for removal from the UGB are generally those that are located linearly along the BNSF Railroad line, and land slopes and the narrow shape would not readily support the City's industrial/employment land needs. The proposed acreage near the I-84/US 395 interchange is located adjacent to Downtown/Tourist Commercial zoned lands, and the rectangular parcel would provide design flexibility that better supports industrial uses. Effectively, the removal of 138 acres of largely unproductive land (110 of which is zoned for industrial uses) will be replaced with 110.58 acres of developable land, with exception of lands along the Furnish Ditch and Bonneville Power Administration (BPA) easement that bisect the property. It is proposed that when the 138-acre parcel is removed from the UGB that it will be designated for farming uses or open space.



Figure 1. Illustration of proposed UGB Amendment lands.





22

### **REGIONAL TRAVEL IMPACTS COMPARISON**

The Oregon Transportation Planning Rule (TPR) implements Statewide Planning Goal 12. Oregon Administrative Rule 660-012-0060(1) and (2) apply to amendments to acknowledged comprehensive plans. OAR 660-012-0060(1) and (2) establish a two-step process for evaluating an amendment's impacts on transportation network of highways and streets. The first step in assessing an amendment's potential transportation impact is to compare the trip generation potential of the property assuming a "reasonable worst-case" development scenario under the existing and proposed land use. If the trip generation potential increases with the proposed zoning, additional operational analysis is required to assess whether the rezone will "significantly affect" the transportation system. Conversely, if the trip generational analysis is necessary to conclude that the proposal does not "significantly affect" the transportation system. A comparison between trip generation associated with the land exchange scenarios is discussed below.

#### **UGB AMENDMENT INCLUDED LANDS**

This section describes planning scenarios for the proposed lands on the northeast quadrant of the I-84/US 395 interchange.

#### Existing Zoning Land Use Scenario

Per Umatilla County Code 152.055, Exclusive Farm Use (EFU) lands are intended to preserve and maintain agricultural lands for farm use, including range and grazing uses, consistent with existing and future needs for agricultural products, forest and open spaces; to conserve and protect scenic resources; to maintain and improve the quality of air, water and land resources of the county and to establish criteria and standards for farm and non-farm uses and related and supportive uses which are deemed appropriate. Outright allowable uses within the EFU zone would generally allow a single residence on each established parcel and typical farming uses, accommodating up to six residences.

The ability to develop to this density within the existing EFU zoning is not encumbered by the BPA easement or Furnish Ditch. While these land constraints may limit where homesites or farming uses can occur on the property, the remaining usable portions of the property would support the residential/farming uses allowed under the existing zoning.

#### Proposed Zoning Land Use Scenario

Per City of Stanfield Development Code 2.3, the *General Industrial* (GI) District allows a broad range of uses. These include heavy and light manufacturing, warehousing, wholesale trade, transportation terminals, limited supporting retail ancillary to industrial uses, government facilities, utilities, and similar uses.

Unlike the limited impact with the EFU zoning, the Furnish Ditch and BPA easement will limit the developable acreage within the lands proposed for inclusion. The BPA easement is 250 feet wide and extends 2,600 feet through the property, encompassing a total of 14.92 acres. The alignment and width of Furnish Ditch, and the remnant portions of land between the ditch and BPA easement will render an additional 12.85 acres as non-buildable, leaving 82.81 acres of developable land within the overall 110.58-acre parcel.

To prepare a reasonable development scenario, we reviewed the Regional Economic Opportunities Analysis (EOA) for Morrow and Umatilla Counties that was prepared in 2013. The EOA projected cumulative industrial land needs for various employment sectors within the two Counties showing 275.6 acres needed through 2033. These were broken out by the classifications provided for cumulative industrial land needs within the EOA (Appendix C, Exhibit 1.06), as summarized in Table 1.

Employment Sector	Land Need (Acres)	Percentage of Total	
Construction	3.7	1%	
Manufacturing	75.9	28%	
Wholesale Trade	20.6	7%	
Transportation, Warehousing, Utilities (TWU)	158	57%	
Professional	4.4	2%	
Other	13.4	5%	

Table 1. Cumulative Morrow/Umatilla County Industrial Land Need (through 2033)

A range of potential site uses could occupy the entirety of the UGB expansion lands. This use could include a single tenant or multiple uses throughout the land area. To ensure that the scenario was based on projected Countywide land needs, it was assumed that development of the proposed UGB lands would generally follow this same distribution of uses as the EOA-projected needs. Table 2 summarizes the resultant land use assumptions for the proposed UGB amendment based on similar available ITE land-use classifications.

Employment Sector	ITE Classification	UGB Land (Acres)
Construction	General Light Industrial (110)	1.11
Manufacturing	Manufacturing (140)	22.77
Wholesale Trade	High-Cube Warehouse/ Distribution Center (152)	6.18
Transportation, Warehousing, Utilities (TWU)	Utilities (170)	47.41
Professional	General Light Industrial (110)	1.32
Other	General Light Industrial (110)	4.02
Total of Proposed Land-Uses		82.81

Table 2. Proposed UGB ITE Industrial Land Use Classifications and Land Area

As further discussed within this report, based on review of the Stanfield Interchange Area Management Plan, these lower-intensity assumptions in Table 2 are similar to the low-density Industrial Park classification of the 57-acre parcel south of the interchange, reflecting a much lower Floor Area Ratio (FAR) than those cited within the EOA.

#### Trip Generation Comparison

Comparative trip generation estimates were prepared based on data contained within the Institute of Transportation Engineers' standard reference *Trip Generation*, 9<sup>th</sup> Edition. Table 3 presents a comparison of the trips that could be generated by the existing and proposed zoning per the assumptions outlined above. As shown in this table, the proposed inclusion of these industrial lands within the City's UGB could substantially increase the trip generation potential of this area from its current EFU zoning.

	ITE		Weekday	Weekday PM Peak Hour		
Land Use	Code	Size	Daily Trips	Total Trips	In	Out
	102.00	Existing Exclusive	e Farm Use (EFL	J) Zoning		in the second
Single Family Detached Housing	210	6 Parcels/ Residences	57	6	3	3
Carl Stranger		Proposed Gener	al Industrial (GI	) Zoning	- And the second	
General Light Industrial	110	6.45 acres	334	47	10	37
Manufacturing	140	22.77 acres	885	190	101	89
High Cube Warehouse/ Distribution Center	152	6.18 acres (0.30 FAR) 80,760 SF	136	10	3	7
Utilities	170	47.41 acres	626	63	28	35
Total			1,981	309	142	168
Increase in Trips (Propose	ed – Exist	ting Zoning)	+1,924	+303	+139	+165

#### **Table 3. Comparison of Trip Generation Potential**

With the projected increase in trips associated with incorporation and rezoning of the developable 82.81 acres, the potential for a significant impact is present with the proposed amendment. Accordingly, the second step of the TPR process is required to identify whether the increase in trips will create new impacts on the transportation system.

#### **UGB AMENDMENT EXCLUDED LANDS**

This section provides a review of the development and trip potential of lands proposed for removal from the City of Stanfield UGB.

#### **Existing Zoning Land Use Scenario**

Lands that are currently in the UGB and proposed to be excluded as part of the land exchange include a mixture of 138 acres of *General Industrial, General/Transportation Industrial,* and *Open Space*. As shown in Figure 1, of the 138-total acre site, 28-acres are designated as *Open Space* and connect the *General/Transportation Industrial* with the *General Industrial* designated lands, creating a single contiguous parcel for the land exchange. The City of Stanfield *Open Space* District is described within City Code Section 2.6; City Code allows uses within this zoning district such as farming/grazing that provide negligible trip generation potential.

The City's *General Industrial* Zoning district was described within the preceding section as allowing land uses that store or produce products and materials. Code Section 2.3.170 identifies additional provisions for the *Transportation Industrial* Sub-District, which includes rail-related facilities, transportation terminals subject to special use standards. As these additional uses would generally be considered lower intensity than those also allowed within the *General Industrial* designation, the same land use assumptions would be applied to assess a reasonable worst-case scenario.

Of the remaining 110 acres in the existing land proposed to be exchanged for a more productive land-use, a significant portion of the property does not lend itself to development. Based on a review of aerial imagery, a portion of the land located along the BNSF rail line right-of-way does not have sufficient width to accommodate rail-supportive development. This multi-track railroad section consumes approximately 39 acres of land, and the Feed Canal alignment impacts approximately 3 additional acres, leaving

approximately 68 acres of developable industrial lands (110 Industrial acres – 42 non-productive acres = 68 developable acres).

Application of the same land use type assumptions as the proposed zoning scenario (Table 2, Page 4) results in the distribution of land provided within Table 4, with the resulting trip generation potential summarized in Table 5.

Employment Sector	ITE Classification	UGB Land (Acres)	
Construction	General Light Industrial (110)	0.91	
Manufacturing	Manufacturing (140)	18.7	
Wholesale Trade	High-Cube Warehouse/ Distribution Center (152)	5.08 38.9	
Transportation, Warehousing, Utilities (TWU)	Utilities (170)		
Professional	General Light Industrial (110)	1.1	
Other	General Light Industrial (110)	3.3	
Total Lands		68 Acres	

#### Table 5. Comparison of Trip Generation Potential

Land Use	ITE Code	Size	Weekday Daily Trips	Weekday PM Peak Hour		
				Total Trips	in	Out
		Proposed Gener	al Industrial (Gl	) Zoning		
General Light Industrial	110	5.31 acres	275	39	9	30
Manufacturing	140	18.70 acres	727	156	83	73
High Cube Warehouse/ Distribution Center	152	5.08 acres (0.30 FAR) 66,385 SF	112	8	3	5
Utilities	170	38.9 acres	513	51	23	28
Total		1,627	254	118	136	
WE & LASSES THE	F	Proposed Exclusiv	e Farm Use (EF	U) Zoning	Cale Participa	West Street
Single Family Detached Housing	210	3 Parcels/ Residences	29	3	2	1
Increase in Trips (Propos	ed – Exis	ting Zoning)	(1,598)	(251)	(116)	(135)

#### **UGB AMENDMENT TRIP GENERATION COMPARISON**

A comparison of the trip generation potential of lands proposed for inclusion into the UGB (as summarized within Table 3) and lands excluded from the UGB (as summarized within Table 5) is summarized in Table 6. Weekday p.m. peak hour trips were applied as the basis for comparison, consistent with planning conducted as part of the Stanfield Interchange Area Management Plan and City Transportation System Plan.

Scenario	Weekday	Weekday PM Peak Hour			
	Daily Trips	Total Trips	in	Out	
Proposed UGB	+1,924	+303	+139	+164	
Excluded UGB	(1,598)	(251)	(116)	(135)	
Trip Difference	+326	+52	+23	+29	

#### **Table 6. Comparison of Trip Generation Potential**

As shown in Table 6, there would be a minor increase in daily and weekday p.m. peak hour trips associated with the proposed UGB amendment based on the variance in developable lands the UGB land exchange provides. As the City's land supply was prepared to satisfy an overall City employment need, the more accessible and developable lands proposed for inclusion will better meet the City land needs and goals.

The location of the two separate sites will also influence regional transportation impacts. The lands excluded from the UGB are likely to rely on US 395 for their primary truck access, with trips impacting routes through Stanfield and Hermiston to access I-84 or I-82. The lands near the I-84/US 395 junction would benefit from improved access to the Interstate highway system, but the increased reliance on the interstate would impact the adjacent access points.

Based on this review and comparison of the proposed land exchange, the overall impacts to the City of Stanfield is provision of more developable industrial lands with improved interstate access. Overall traffic levels are expected to be reasonably similar, with differences in travel patterns and travel routes. The slightly increased number of daily and weekday p.m. peak hour trips is offset by the ability to rely on the Interstate System for regional trips, lessening impacts on the US 395 corridor through Stanfield and Hermiston (and potentially other nearby Cities).

While the regional impacts are expected to be neutral to positive overall, the point impacts of the included lands need to be addressed to ensure that safe and functional access to the lands can be provided given the adjacent land uses and system constraints. System impacts associated with the land exchange would show a reduction in through trips from I-84 onto US 395 that would have travelled to the excluded UGB lands.

### PROPOSED UGB INFRASTRUCTURE PLANNING ANALYSIS

This section of the report describes the functional and geometric transportation requirements necessary to serve the proposed UGB amendment. As the proposed UGB amendment extends east of undeveloped lands already designated for commercial and industrial uses and adjacent to an interchange with an adopted Interchange Area Management Plan, this review was initiated with a literature review of prior planning efforts and policies.

#### LITERATURE REVIEW

Based on discussions with City of Stanfield and ODOT Region 5 staff, the following documents were reviewed as part of this analysis:

- City of Stanfield Transportation System Plan
- Stanfield Interchange Access Management Plan (November 2005)
- Oregon Highway Plan

City of Stanford Development Code and Zoning

A summary of these materials and their relevance to the proposed UGB amendment is summarized below.

#### **Oregon Highway Plan**

The Oregon Highway Plan is a modal element of the Oregon Transportation Plan (OTP) and part of Oregon's Statewide Transportation Plan. It defines policy and investment strategies as well as implementation strategy and performance measures for the State highway system. The original document was prepared in 1999 and subsequently updated.

The first goal of the Oregon Highway Plan is to maintain and improve safe and efficient movement of people and goods and contribute to the health of the economy and community livability. Several policies and action items are provided to support this goal. Relevant to the proposed UGB amendment, Action 1F2 states that when developing State, regional, or local plans, a minimum 20-year planning horizon should be provided. When assessing highway mobility for amendments to transportation system plans or acknowledged comprehensive plans, the planning horizon should be the same as the adopted local/regional documents, or 15 years from the proposed date of amendment adoption, whichever is greater.

#### State Highway Classification System

Policy 1A defines the classification of the highway system. Highways are classified based on four levels of importance: 1) Interstate, 2) Statewide, 3) Regional, and 4) District. These classifications provide priority for funding strategies and improvements. Within the study area, I-84 is an *Interstate Highway* that is intended to provide connections to major cities, regions of the state, and other states. US 395 is classified as a *Statewide Highway* from the eastbound ramps north, and as a *District Highway* south of the eastbound ramps toward Echo.

#### **Mobility Standards**

The Oregon Highway Plan was revised following development of the Stanfield Interchange Area Management Plan. Key changes that have occurred that impact the area plans include the transition of performance standards into mobility targets and changes to the applicable targets (generally to accept higher levels of congestion). However, Action 1F.6 notes that for TPR purposes the mobility targets are to be considered "standards".

Due to the importance of interstate interchange ramp terminals, Action 1F.1 of the Oregon Highway Plan states the following:

Although an interchange serves both the mainline and the crossroad to which it connects, it is important that the interchange be managed to maintain safe and efficient operation of the mainline through the interchange area. The main objective is to avoid the formation of traffic queues on off-ramps which back up into the portions of the ramps needed for safe deceleration from mainline speeds or onto the mainline itself. This is a significant traffic safety concern. The primary cause of traffic queuing at off-ramps is inadequate capacity at the intersections of the ramps with the crossroad. These intersections are referred to as ramp terminals. In many instances where ramp terminals connect with another state highway, the mobility target for the connecting highway will generally signify that traffic backups onto the mainline can be avoided. However, in some instances where the crossroad is another state highway or a local road, the mobility target

will not be a good indicator of possible future queuing problems. Therefore, the better indication is a maximum volume to capacity ratio for the ramp terminals of interchange ramps that is the more restrictive volume to capacity ratio for the crossroad, or 0.85.

In the case of the I-84/US 395 interchange ramp terminals, the standards for US 395 (classified as a Statewide Highway and Freight Route) apply. ODOT performance standards for intersections surrounding the I-84/US 395 interchange are based on the posted speed, functional classification, and the location (whether within or outside of an urban growth boundary). Table 7 summarizes the area intersection characteristics and performance standards.

Intersection	Functional Classification	Locational Characteristics	Posted Speed	ODOT Mobility Standard	
I-84/US 395 Eastbound Ramps	Interstate Ramp Non-STA Terminal/Statewide Non-MPO Highway Rural Lands		45 mph	v/c < 0.70	
I-84/US 395/ Westbound Ramps	Interstate Ramp Non-STA Terminal/Statewide Non-MPO Highway Rural Lands		45 mph	v/c < 0.70	
US 395/ Pilot Restricted Access	Statewide Highway/ Local Interest Road	Non-STA Non-MPO City ≥ 45 mph	45 mph	v/c < 0.90	
US 395/ Stanfield Avenue	Statewide Highway/ Local Interest Road	Non-STA Non-MPO City ≥ 45 mph	45 mph	v/c < 0.90	
US 395/ Irwin Road	Statewide Highway/ Local Interest Road	Non-STA Non-MPO City ≥ 45 mph	45 mph	<sup>∞</sup> v/c < 0.90	

Table 7. Oregon I	Highway Plan Mo	bility Targets (	TPR Standards.	. OHP Table 6)

With the existing two-way stop-control in place at area intersections, these performance standards are generally based on the classification of the minor approach. With exception of the interchange terminals, changes in traffic control that impacts mainline operations would revert to the Statewide Highway performance standard within an urban area (v/c ratio < 0.80).

#### **Access Spacing**

The Oregon Highway Plan also provides access spacing standards for highways within Appendix C. With an Annual Average Daily Traffic (AADT) of 9,600 vehicles on US 395 north of the I-84 interchange the applicable spacing standard is 800 feet within the urban area and 990 feet in the rural area. More critically, standard access spacing from the interchange ramp terminal is 1,320 feet (freeway interchange with twolane crossroad, OHP Table 17) whether to a restricted access or full-access location.

#### Relevance to the UGB Amendment

Based on this review, the Oregon Highway Plan provides several relevant elements related to the proposed UGB amendment. It defines the horizon forecast year for the analysis as 2033 (15-year horizon for a plan amendment versus the typical 20-year horizon for development of a plan), it classifies highways

Stanfield UGB Amendment

based on their function and purpose, and it establishes performance standards and access spacing standards based on these classifications.

With the adopted Interchange Access Management Plan guiding future development plans and property access at the I-84/US 395 interchange, compliance with the IAMP is expected to be consistent with ODOT access policies. The location of Stanfield Avenue complies with current ODOT access spacing policies from the ramp terminal, but the right-in, right-out for the Pilot Travel Center or the identified right-in, right-out to serve the future development of lands on the east side of US 395 would not comply with current access spacing standards.

#### CITY OF STANFIELD TRANSPORTATION SYSTEM PLAN

The City of Stanfield's Transportation System Plan (TSP) was prepared in June 2001 following completion of the US 395 Corridor Plan. The TSP assessed future year 2020 conditions and projected population to increase from 1,770 persons in 1997 to 2,490 persons by 2020, with annual growth of 1.44 percent throughout the County and 1.9 percent in Stanfield, resulting in a 60-percent traffic volume increase across the planning horizon. The TSP assessed only a single intersection (Main Street and Coe Avenue) which showed acceptable long-term operations.

Within the alternatives analysis, a project to construct a new access and traffic signal on US 395 north of the I-84 interchange (at Stanfield Avenue serving both the east and west side of US 395 per Figure 6-2) was identified, along with new multi-use pathways from the interchange into the City of Stanfield. The TSP identifies that in 2001 there were ongoing discussions about the potential siting of a truck stop on the east side of the US 395 corridor opposite the Pilot Travel Center, along with hotel, truck wash, truck repair facility, and restaurant. When the TSP was prepared the median along US 395 had not been constructed, and Stanfield Avenue was not relocated to its current alignment.

The TSP identified that the cost of installing a traffic signal and left- and right-turn lanes were estimated at \$250,000 and the construction should be a joint effort between the City of Stanfield, ODOT, and private developers in the area. Driveways and streets (including closures/relocations) were not included within this cost (it is assumed that the associated costs would be the responsibility of developers).

#### STANFIELD INTERCHANGE AREA MANAGEMENT PLAN

The Stanfield Interchange Access Management Plan (IAMP) was prepared in November 2005 and updates the findings of the City's TSP with more current plans and policies, implementing elements of the Oregon Highway Plan based on the specific land use and transportation needs and constraints. This document included a detailed literature review of several prior planning efforts that had occurred along the US 395 corridor surrounding the interchange. The Plan was prepared prior to the construction of Stanfield Avenue, and the relocation of the Pilot Travel Center truck access to this facility. Key findings of the IAMP that pertain to this property includes the following:

- Structural improvements were required in 2005 at the interchange overcrossing. These were • planned for construction in 2006/2007.
- Sight distance deficiencies were identified at the interchange ramp terminals due to the crest • vertical curve of the structure. The planned structural retrofit improvements to the interchange were not intended to address the sight distance deficiencies.
- Freight movements are of paramount importance given the designation of area highways and • their role in interstate commerce. In addition, pedestrian and bicycle connectivity was

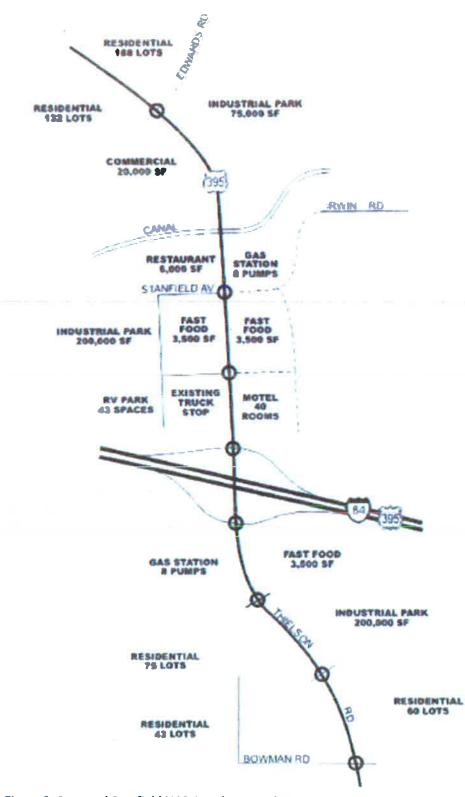
10

encouraged within the IAMP, particularly as a means to link the City of Stanfield to the City of Echo. Multi-use pathways along both the west and east side of the interchange were recommended.

- Operational conditions at the interchange terminals were adequate in 2005, with critical delays
  for the ramps operating at Level of Service "B" or "C". Crash rates, a measure of safety of the
  various roadway users, were slightly higher at the interchange than Statewide averages, though
  this did not reflect the addition of a raised median that limits turning movements and cross-over
  crashes along Stanfield Avenue, or the relocation of access to the current Stanfield Avenue
  alignment.
- Approximately 30 to 35 percent of trips from lands within the surrounding area are expected to travel to the I-84/US 395 interchange.
- Access from lands east of the US 395 corridor were assumed to occur from a signalized US 395/Stanfield Avenue Irwin Road intersection and a restricted (right-in, right-out) access aligned with the Pilot Travel Center right-in, right-out access (see Figure 3). The new signalized Stanfield Avenue intersection was identified to more safely accommodate truck turning movements and to serve future area growth. A local street network connecting to the new signal was recommended on the east side of the highway, with signalization to occur when warranted.
- The IAMP also recommended signalization of the eastbound I-84/US 395 ramps (when warranted) to address increasing delays.
- Growth rates were identified within the IAMP as well as build-out of adjacent lands. Figure 1
  shows the assumed growth assumptions for the areas surrounding the interchange. This includes
  build-out of the adjacent lands with the development assumptions shown in Figure 3 and
  application of 1 percent annual growth.

Generally, the IAMP provides the overall access recommendations to serve potential development surrounding the interchange. The analysis of the UGB amendment builds on these assumptions and maintains consistency with the access spacing provisions that were identified within the IAMP and adopted as an amendment to the City's Transportation System Plan.

It should be noted that subsequent to the IAMP, ODOT revised its policies related to roundabouts on State Highways. Based on emerging research, ODOT will now require consideration of a roundabout and comparison to a traffic signal as part of the Design Acceptance Package. This change in policy reflects the significant reduction in fatal and serious injury crashes at roundabouts due to the lower entry speeds and reduced conflict points.



14

Figure 3. Assumed Stanfield UGB Development (IAMP Figure 1).

32

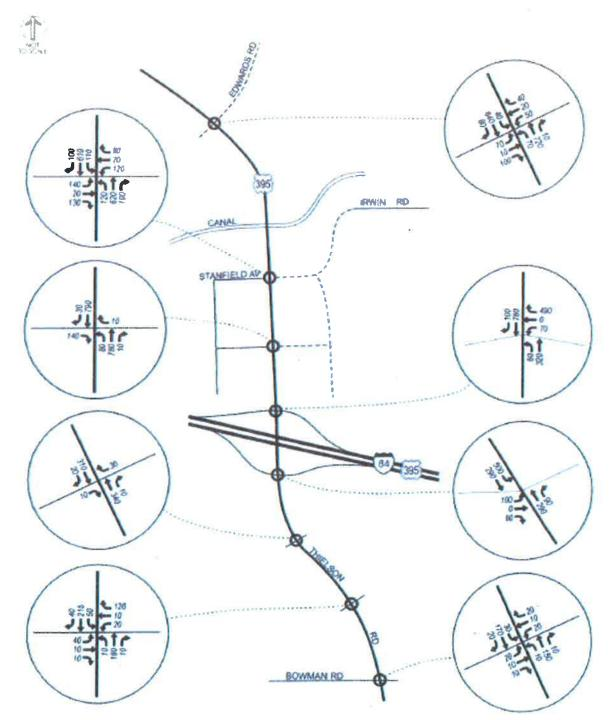


Figure 4. Stanfield IAMP Forecast Year 2024 Traffic Volumes (IAMP Figure 2)

)

#### **EXISTING CONDITIONS**

The existing conditions analysis is intended to describe the current geometric, operational, and safety characteristics of area roadway facilities. This is intended to help prioritize area needs and deficiencies, and also serves to calibrate the existing analysis models to field conditions. The existing conditions review was based on field data collected on November 2, 2017 and data collection efforts in late September 2017 as further described below.

#### **Existing Conditions Safety Review**

Review of area safety was provided through review and summary of reported crashes from the ODOT Crash Analysis and Reporting Unit. Within the State of Oregon crashes that are required for reporting include those that involve at least one motor vehicle, result in any level of personal injury, or property damage exceeding \$1,500. The most recent five-year period available was reviewed as part of this analysis (January 2011 through December 2015) as shown in Table 8. As there have been no significant geometric or operational changes within the interchange area or along US 395 during this time period, these crash patterns are expected to reflect the current safety conditions, and were used as a screening method to identify issues for field review.

Intersection	# of Crashes	Crash Severity		Crash Type			Crash		
		Fatal	Injury	Non- Injury	Rear-End	Turning/ Angle	Fixed Object	Other	Rate Per MEV
I-84/US 395 Eastbound Ramps	6	0	3	3	1	4	0	1	0.64
I-84/US 395 Westbound Ramps	5	0	3	2	Û	4	1	Ŭ	0.34
US 395/ Pilot Restricted Access	3	0	1	2	0	1	1	1	0.19
US 395/ Stanfield Avenue	3	0	1	2	0	3	0	0	0.22
US 395/ Irwin Road	1	0	0	1	0	0	1	0	0.09

Table 8. Summary of Reported Crashes (January 2011 through December 2015)

Review of the crash patterns by overall crash characteristics, vehicle types, movement types, driver factors, and environmental factors did not identify any crash patterns. The sight distance deficiencies noted within the IAMP at the ramp terminals did not appear to influence the crash patterns. The measured crash rates were relatively low, and none were considered indicators of geometric or operational issues at any of the study area intersections.

## **INTERSECTION SIGHT DISTANCE**

Field review was conducted along the US 395 frontage to identify whether there were any existing constraints to achieving minimum American Association of State Highway Officials (AASHTO) recommendations for stop-controlled sight distance at the US 395/right-in, right-out access identified within the IAMP or the realigned US 395/Stanfield Avenue intersection. It is assumed that side-street stop-control would remain, at least on an interim basis. Sight distance information and minimum recommendations are based on the standard reference *A Policy on Geometric Design of Highways and Streets, 6<sup>th</sup> Edition* published by the AASHTO in 2011, commonly referred to as the *Green Book*.

#### Intersection Sight Triangles

Given the minor-street stop-control that will be installed at the new intersections, sight triangles were developed based on guidance cited within Conditions B1 (left-turn from minor road) and B2 (right-turn from minor road) of the *Green Book*. All distances were measured from a vertex point located 14.5 feet from the major-road travel way along the center of the approaching travel lane, accounting for comfortable positioning distance from the travel way (6.5 feet) and the distance from the front of the vehicle to the driver eye (8.0 feet). The assumed eye height is 3.5 feet above the departing road and the object height is also 3.5 feet above the major road, which allows the motorists entering the roadway, to see and identify an approaching vehicle.

Intersection sight triangles vary based on the speed of the roadway and the number of travel lanes that a driver entering the roadway must cross. The posted speed on US 395 is 45 miles per hour. Figure 5 illustrates the recommended measurements at each access.

#### Case B1: Left-Turn From Stop

Recommended intersection sight distances are based on the distance an approaching vehicle travels during the time it takes a motorist on the side-street to make a decision and safely accelerate into the travel lane without unduly interfering with major-street traffic. Given the generally flat slopes and five-lane cross-section, a time gap of 8.5 seconds was applied based for a typical passenger car, 10.9 seconds for a single-unit truck, and 12.9 seconds for a combination truck. AASHTO Formula 9-1 summarizes the recommended sight distances.

Passenger Vehicle Intersection Sight Distance =  $1.47 V_{major (mph)} t_{gap (sec)} = 562.3$  feet Single-Unit Truck Intersection Sight Distance =  $1.47 V_{major (mph)} t_{gap (sec)} = 721.0$  feet Combination Truck Intersection Sight Distance =  $1.47 V_{major (mph)} t_{gap (sec)} = 853.3$  feet

Field review identified that sight lines are limited from the east side of US 395 toward the north by the horizontal curve and roadside vegetation. However, from Stanfield Avenue approximately 960 feet of sight distance is available, exceeding the minimum requirements to serve combination trucks.

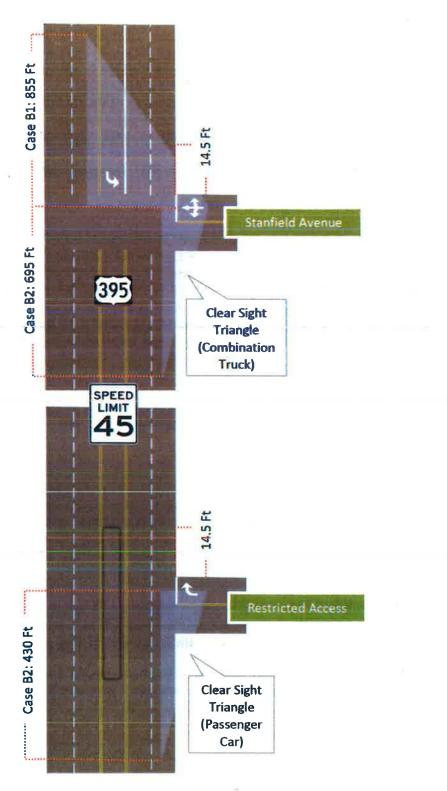


Figure 5. Intersection Sight Triangle Measurements for Case B1 (Left-Turn from Stop) and Case B2 (Right-Turn from Stop) at the right-in, right-out (left) and Stanfield Avenue access (right) connections identified in the IAMP.

36

#### Case B2: Right Turn from the Minor Road

Views for motorists entering the major roadway toward the drivers' left must be adequate to accommodate a right-turn. The right-turn maneuver requires that the driver select a gap in traffic flow toward the oncoming motorist, enter the roadway and accelerate. A time gap of 6.5 seconds is applied to account for this maneuver at the proposed future right-in, right-out access. Accesses designed as right-in, right-out only are much safer than full movement accesses as it reduces the amount of time that the entering motorist crosses one or more lanes of travel and eliminates the likelihood of severe crashes. A longer time gap of 8.5 seconds is recommended for single unit trucks and 10.5 seconds for combination trucks. These higher values were also reviewed at the Stanfield Avenue intersection based on the industrial designation of lands to the east.

Passenger Vehicle Intersection Sight Distance =  $1.47 V_{major (mph)} t_{gap (sec)} = 430.0$  feet Single-Unit Truck Intersection Sight Distance =  $1.47 V_{major (mph)} t_{gap (sec)} = 562.3$  feet Combination-Unit Truck Intersection Sight Distance =  $1.47 V_{major (mph)} t_{gap (sec)} = 694.6$  feet

Field review showed that from both accesses there are clear sight lines to the top of the interchange overcrossing, which is located approximately 1,000 feet to the south of the identified proposed right-in, right-out access and approximately 1,920 feet south of Stanfield Avenue. Recommended intersection sight distance is met at both access locations.

## TRAFFIC OPERATIONS

#### STUDY AREA

As previously discussed within this report, regional trip impacts are expected to be minor with the proposed land exchange. The proposed UGB amendment will reduce trips from I-84 along the US 395 corridor but shows a slightly higher overall trip generation potential based on the equivalent acreage and more developable lands. Accordingly, the study area assessed includes the portion of US 395 extending from the I-84 eastbound ramp terminal north to Irwin Road. Confirmation of this scope was obtained from ODOT based on the May 22, 2017 correspondence included within the attachments.

#### INTERSECTION OPERATIONS

To ensure consistency with the TPR and OHP requirements, analysis was conducted of year 2033 conditions. This forecast year meets the Oregon Highway Plan requirements for a 15-year analysis for Transportation Planning Rule amendments, and exceeds the horizon period of both the adopted IAMP and City TSP. The results of the operational analysis are summarized in Table 9. Additional details on the analysis methodology and scenarios are presented below.

#### Stanfield UG8 Amendment

#### Table 9. Summary of Intersection Operations

	ODOT Mobility	E	disting D	esign Ho	ur	Yes	ar 2033 (	Current U	GB	Year				
Intersection	Standard	CM	LOS	Del	v/c	CM	LOS	Del	v/c	CM	LOS	Del	v/c	Acceptable?
I-84/US 395 Eastbound Ramps	v/c<0.70	EB LTR	с	24.7	0.40	EB LTR	F	>100	>1.0	EB LTR	F	>100	>1.0	No
I-84/US 395 Westbound Ramps	v/c<0.70	WB LT	В	12.8	0.01	WB LT	F	89.8	0.71	WB LT	F	95.0	0.73	Yes
US 395/Pilot LI-RIRO Access	v/c < 0.90	EB R	B	10.0	0.12	EB R	С	15.2	0.33	EB R	8	14.7	0.32	Yes
US 395/ Stanfield Ave	v/c<0.90	EB LT	с	16.5	0.12	EB LT	F	>100	>1.0	EBLT	F	>100	>1.0	No
US 395/ Irwin Road	v/c<0.90	21	×.		τ.	1	ntersect	ion Close	đ	1	ntersecti	ion Close	d	N/A

Traffic counts were collected on Wednesday, September 27, 2017. These traffic counts reflect travel patterns the week after the re-opening of the I-84 corridor following wildfire related closures. The system peak was identified between 4:25 p.m. and 5:25 p.m., with approximately 650 vehicles north of Irwin Road and 800 vehicles near the I-84 westbound ramps.

To reflect 30<sup>th</sup> highest hourly design volumes, the existing counts were factored based on ODOT Automatic Traffic Recorder (ATR) Station 30-019, located on US 395 northwest of Feedville Road. This shows that September counts are two percent lower than the peak July month, and October counts are three percent lower. A 2.5 percent adjustment was applied to reflect existing year 2017 30<sup>th</sup> highest hourly design conditions.

Analysis of existing design hour conditions showed that all of the unsignalized study area intersections currently operate with low delays, with side-streets operating at Level of Service "C" or better and well within ODOT mobility standards. Existing operations are summarized in Table 9.

## YEAR 2033 EXISTING UGB TRAVEL FORECASTS

Travel forecasts were prepared as part of the IAMP showing the impact of UGB build-out and continued regional growth. Review of the travel forecasts show that the current traffic volumes along US 395 would need to double within the next seven years to achieve the forecast 2024 projections shown. Review of the ODOT Future Volume Tables projects volumes on US 395 (ODOT Highway 54) will experience nearly flat growth trends between 2015 and 2035 immediately north of the I-84 interchange (9,600 vehicles increasing to 9,700 vehicles) and north of Tuttle Avenue (6,000 vehicles increasing to 6,100 vehicles).

Despite the aggressive growth assumptions within the IAMP, for purposes of this analysis these projected volumes were further increased for an additional nine years to reflect year 2033 conditions with build-out of the current UGB.

Revised travel projections were developed as follows:

- Projected year 2024 traffic volumes from the IAMP reflecting UGB build-out were increased to reflect year 2033 forecast conditions through the application of a one-percent annual growth rate.
- Traffic volumes were rounded to the nearest five vehicles to reflect the relative imprecision of forecast volumes.
- Volumes along the US 395 corridor were balanced between intersections. It was observed that traffic projections within the adopted IAMP were not balanced along the corridor, resulting in significant volume disparities between Stanfield Avenue and the I-84 eastbound ramp terminal.

Comparison of the seasonally adjusted year 2017 design hour volumes and projected 2033 forecasts are summarized in Table 10.

Intersection	2017 Design Hour TEV	Forecast 2024 IAMP TEV	2033 Projected & Balanced TEV	Cumulative Growth	Effective Annual Growth Rate (Compounding)
I-84/ US 395 Eastbound Ramps	511	1,330	1,450	284%	7%
I-84/ US 395 Westbound Ramps	817	1,820	1,930	236%	6%
US 395/ Pilot Restricted Access	850	1,840	1,835	216%	5%
US 395/ Stanfield Avenue	745	2,170	2,095	281%	7%
US 395/ Irwin Road	643	1,660	1,545	240%	6%

#### **Table 10. Growth Rate Review**

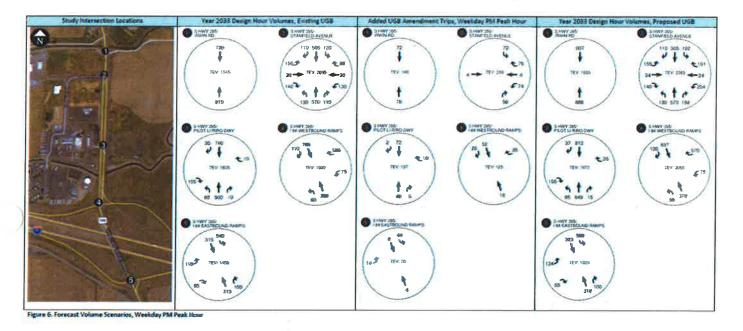
The revised year 2033 design hour travel projections are illustrated in Figure 6, and a summary of the resultant operational analysis is summarized in Table 9.

## YEAR 2033 PROPOSED UGB AMENDMENT TRAVEL FORECASTS

Travel forecasts with the UGB Amendment were developed by assigning the forecast trip generation potential (as shown in Table 3) onto the transportation system. This analysis assumed the same roadway configuration identified within the IAMP, which includes an eastern extension of Stanfield Avenue and restricted access opposite the Pilot Travel Center passenger car access. Within this analysis it was assumed that the restricted access would include right-in, right-out movements only, though provision of a left-in to mirror the configuration of the Pilot Travel Center could also be considered as part of future land use applications. The internal roadway connections identified within the IAMP allow the UGB lands access to both US 395 connections, though Stanfield Avenue is expected to generally serve the UGB expansion and the restricted access will primarily serve lands already within the UGB.

Travel patterns for the UGB expansion lands were developed based on current travel patterns, with some modifications to better reflect the regional employment trends provided with *General Industrial* uses versus those of the Pilot Travel Center. This resulted in approximately 55 percent of all trips oriented toward the north along the US 395 corridor, and 45 percent oriented south toward I-84. The resultant trip assignment and the projected year 2033 design hour traffic volumes with the UGB amendment are shown in Figure 6.

Stanfield UG8 Amendmen



## INTERSECTION MITIGATION

The operations analysis shows mitigation needs at the I-84/US 395 Eastbound Ramp Terminal and the US 395/Stanfield Avenue intersection. Both locations show that without improvements build-out of the UGB lands will result in long delays and congestion. While the I-84/US 395 ramp terminal is forecast to meet ODOT mobility standards, long delays approaching nearly 100 seconds per vehicle are shown for the westbound left-turn movements. Mitigation options at each location are further discussed below.

## I-84/US 395 Eastbound Ramp Terminal

The unsignalized eastbound ramp terminal provides free-flow movements on US 395 and stop-control on the eastbound approach, typical of a diamond service interchange. The design of the ramp provides a single-lane stop-controlled approach with adequate width to easily accommodate truck maneuvers. US 395 provides a three-lane cross-section at the intersection, separating left-turns entering the I-84 Eastbound Ramp. The northbound US 395 approach provides only a right-turn taper. An aerial view of the intersection is shown in Figure 7.




Figure 7. I-84/US 395 Eastbound Ramp. Source: Maps.google.com.

Sight lines from the stop sign are clear toward the south but somewhat constrained toward the north (particularly for passenger cars) due to the grade of the overcrossing and presence of guardrail, as shown in Figure 8.




Figure 8. Views of the I-84/US 395 Eastbound Ramp facing north toward Stanfield.

Delays and congestion at the eastbound ramp terminal were previously forecast within the IAMP and the Transportation System Plan (as well as the preceding US 395 Corridor Plan). Within each of these plans signalization was identified as the long-term mitigation measure, with implementation to occur when Manual on Uniform Traffic Control Devices (MUTCD) signal warrants are met. Per MUTCD Section 4B.02, signal warrants represent the minimum conditions to consider intersection signalization. For planning purposes, MUTCD Volume-Based Warrants 1, 2, and 3 were reviewed for both existing and build-out conditions, as summarized in Table 11.

#### Table 11. MUTCD Signal Warrant Analysis Summary

Warrant	Warrant Description	Existing Conditions	Forecast Conditions
#1	Eight-Hour Vehicular Volume	No	Yes
#2	Four-Hour Vehicular volume	No	Yes
#3	Peak Hour	No	Yes

With build-out of the UGB lands, volume-based signal warrants will be met. To meet the volume-based warrant criteria, the existing traffic volumes would need to increase approximately 52-percent. This rate of growth at the interchange ramp is not likely to occur without substantial development of the surrounding lands within the current and expanded UGB.

Operational analysis of the existing intersection configuration with signalization shows that changes to the ramp terminal geometry beyond signalization would be required to meet ODOT mobility standards with full build-out of the amended UGB. The critical issue at the ramp terminal is the southbound left-turn demand onto I-84 eastbound. During the 30<sup>th</sup> highest design hour today there are approximately 220 vehicles that make this left-turn maneuver. The IAMP shows that with build-out of the current UGB there

would be 500 forecast left-turning vehicles during the peak hour, which increases to 545 with continued regional growth and balancing, and 589 with the UGB amendment. While reaching this volume of leftturns within the planning horizon seems unlikely, if these forecasts were realized (particularly with the existing 20% truck volume) dual left-turn lanes and dual receiving/merge lanes would be required with or without the proposed UGB amendment.

Level of Service worksheets within the adopted IAMP assumed that signalization would include only widening along the eastbound approach, providing a separate left- and right-turn lane. However, it appears that the 2024 weekday p.m. peak hour scenario erroneously analyzed the existing volumes rather than the projected conditions shown in the report. Accordingly, additional geometric improvements were not identified.

Review of the signalized ramp terminal intersection based on existing design hour volumes show that the current geometric configuration would be capable of supporting a 210-percent increase in current traffic volumes before exceeding a volume to capacity ratio of 0.85. The ability to serve more than double the current traffic volume at the interchange terminal is reasonably expected to serve area needs through the planning horizon.

To comply with current ODOT policies, review was also conducted of a single-lane roundabout at the ramp terminal intersection. This analysis shows that with the HCM 6th Edition calibration a single-lane roundabout would operate over capacity and the intersection would require a multilane design to serve projected volumes. Similar to a traffic signal, substantial reserve capacity would be available to accommodate growth from the current traffic levels with implementation of a single-lane design. Assuming uniform and linear growth at the intersection a single-lane roundabout could accommodate a 244-percent increase in traffic before the eastbound approach would exceed a v/c ratio of 0.85.

Based on review of the forecasts and consistent with prior IAMP recommendations, signalization of the US 395/I-84 eastbound ramp terminal should continue to serve as the first phase of improvements and occur when warranted. Signalization with the current geometric configuration is expected to provide adequate reserve capacity to accommodate growth through the planning horizon. If additional capacity is needed, the required regrading and reconstruction of the ramp terminal could provide the opportunity to either widen for a larger traffic signal or a roundabout capable of accommodating UGB build-out.

## US 395/I-84 Westbound Ramp Terminal

The unsignalized I-84 Westbound Ramp Terminal with US 395 meets ODOT mobility standards with the proposed UGB amendment but operates with excessively long delays with full build-out of area lands. As discussed above, the timing of this congestion is expected to be delayed beyond the 2033 horizon period as it is dependent on absorption of lands surrounding the interchange.

Due to the available movements and directional patterns, the need for improvements at the westbound ramps will occur after improvements are required at the eastbound ramps. The critical turning movements are provided at the ramp terminal as right-turns. Long-term projections show that the westbound left-turn toward Echo will ultimately result in delays approaching 100 seconds per vehicle.

The need for improvements at the ramp terminal could be influenced by improvements at the eastbound ramp terminal and at Stanfield Avenue. If the traffic signals identified within the IAMP were installed north and south of the westbound ramps the additional gaps in platooned traffic could provide lower delays

than the random arrivals assumed with the Highway Capacity Manual methodology applied. The signalization of the ramp terminal

would likely increase overall intersection delays (and the v/c ratio due to stopping the major street through movements) but could be coordinated with the adjacent traffic signals. It is recommended that the need for improvements at the westbound ramps be considered as part of any future upgrades to the eastbound ramps, and a consistent intersection form (roundabout or traffic signal) should be prioritized to assist in driver understanding and expectation.

Consideration of signalizing the westbound ramps would need to carefully consider signal head placement and visibility due to the location of the intersection near the apex of the vertical curve. Northbound vehicles may not be able to clearly view the signal displays when following other vehicles, so auxiliary or supplemental displays should be considered as part of any future signalization plans. If a roundabout were constructed the extension of the splitter islands and other approach treatments could provide the appropriate driver awareness cues.

## US 395/Stanfield Avenue Intersection

The most critical intersection within the study area is the US 395/Stanfield Avenue intersection, as it is likely to be the first location within the corridor to experience congestion within the higher-speed and higher-volume section of US 395. Conditions at the intersection are worsened by the number of trucks that rely on this intersection for access from the Pilot Truck Stop. New industrial or commercial uses along the east side of US 395 would trigger the need for capacity improvements.

As part of any future connection to serve the development of properties to the east, Irwin Avenue should be relocated to align with Stanfield Avenue (see Figure 9). The current intersection of US 395/Irwin Road does not provide a southbound left-turn bay, and with the adjacent 70-foot wide bridge structure over the Stanfield Drain there is no cost-effective way to provide the left-turn bay at Irwin Avenue. Restriping of US 395 will likely be required, potentially coupled with additional improvements, even with the relocated access at Stanfield Avenue to provide an adequate southbound



Figure 9. US 395/Stanfield Avenue constraints

left-turn storage bay of approximately 300-feet, similar to the turn bay on the northbound approach to accommodate truck storage needs.

The current intersection of Stanfield Avenue was constructed by ODOT to improve the original access spacing from 970-feet to 1,560 feet from the center of the westbound ramp terminal. This spacing exceeds ODOT's 1,320-foot access spacing, but in doing so provides limited storage for a new southbound left-turn bay despite the adopted planning efforts that were in place and had identified this needed connection. If Stanfield Avenue were located at 1,320 feet from the ramp terminal the necessary southbound left-turn storage could be acquired without changes to roadway striping or impacts to the bridge structure. To provide the necessary southbound left-turn storage bay the two following options were identified:

- Narrow the inside through lanes to 11-feet and the outside lanes to 12-feet. Provide a 14-foot
  wide center turn lane, leaving five-foot shoulders along the structure. This design would require
  a separate structure to cross the Stanfield Drain as part of any future multi-use pathway.
  However, provision of a separate ped/bike structure would provide a more comfortable and
  desirable route compared to travel along the US 395 shoulder.
- Relocate Stanfield Avenue south to provide 1,320 feet of spacing from the center of the westbound ramp terminal and modify the raised median to maintain the current northbound leftturn storage bay length. This intersection relocation will comply with ODOT spacing standards and accommodate an approximately 350-foot southbound left-turn storage bay.

In addition to identifying a location suitable to provide the lane configurations required to serve the industrial lands, capacity needs were also reviewed. Without improvements the existing stop-control will be unable to serve trucks accessing US 395 from either side of the highway. Prior plans have identified a need for signalization when warranted, which would require increasing the overall intersection volumes by 50 percent to achieve (to meet Warrant 1 Condition A thresholds), or increasing the mainline US 395 volumes by 40 percent (to meet Warrant 1 Condition B thresholds).

Review of the forecast UGB build-out volumes shows that signalization of the intersection maintaining a five-lane cross-section on US 395 and three-lane section on Stanfield Avenue provides adequate long-term capacity to serve travel demands. 95<sup>th</sup> percentile left-turn queues can be accommodated within the existing turn bays. The new approaches should include a new southbound left-turn bay with a minimum storage length of 300 feet, and the westbound approach should provide a minimum left-turn storage bay length of 250 feet.

Installation of a new traffic signal on the US 395 corridor should also include driver awareness treatments as there are no other signals in the site vicinity today. This could include Signal Ahead signs, reflectorized signal backplates, and auxiliary signal heads that are visible from behind semi-trucks. As part of urbanization, ODOT standards will also include installation of marked crosswalks on all sides of the intersection, pedestrian push buttons with accessible landings and ramps, and overhead illumination. It is recommended that the signal include protected and permissive left-turn signal displays with flashing yellow arrows, which will allow time of day flexibility with left-turn control. If a signal is installed, communication equipment should also be provided to allow ODOT staff the ability to remotely view conditions and settings, and to provide future interconnect to the ramp terminal intersections. Passenger car U-turn provisions may also be useful in conjunction with the future restricted access to the south.

While signalization has previously been identified as the long-range traffic control improvement at Stanfield Avenue, ODOT policies require that an analysis also assess the feasibility of a roundabout based on the higher overall safety benefits. For this analysis, it was assumed that the highway approaches would maintain two through lanes, and the Stanfield Avenue approaches would be single-lane approaches. This configuration could accommodate forecast demands with the mainline approaches operating below 60 percent of the intersection's capacity, and side-streets operating at nearly 75 percent of their capacity.

The primary geometric and functional benefits of a roundabout is that the four-lane highway bridge section and location of Stanfield Avenue could be maintained, and it would easily accommodate U-turns, allowing motorists using the restricted access opposite the Pilot Travel Center passenger car entrance to return to the freeway. In addition, the roundabout would not require meeting MUTCD signal warrants to install, potentially allowing it to serve the truck needs much sooner.

Ultimately, the selection of either a traffic signal or a roundabout could adequately serve travel demands at a four-legged Stanfield Avenue intersection with US 395. While the up-front costs of a multi-lane roundabout are likely higher than those of a traffic signal, there may be additional grant or partnership opportunities to help bridge the funding gap. The specific design needs of either treatment would be developed within a Design Acceptance Package (DAP) process and would be subject to the design standards in place at the time.

#### **Restricted Access Review**

Future access opposite the Pilot Travel Center left-in, right-in, right-out will not allow minor street leftturns toward the I-84 ramps. Operationally a left-in access toward the east would function acceptably, and depending on the ultimate land uses could help to separate passenger cars from trucks similar to what occurs at the Pilot Travel Center, providing more efficient operations at the future Stanfield Avenue intersection if signalized. The decision of whether the left-in is permitted should be made following the design of the southbound Stanfield Avenue left-turn lane, as a southerly relocation of Stanfield Avenue and the northbound left-turn lane could preclude the left-in opportunity.

## TRANSPORTATION PLANNING RULE COMPLIANCE

OAR Section 660-012-0060 of the Transportation Planning Rule (TPR) sets forth the relative criteria for evaluating plan and land use regulation amendments. Table 12 summarizes the criteria in Section 660-012-0060 and the applicability to the proposed rezone application.

Section	Criteria	Applicable?
1	Describes how to determine if a proposed land use action results in a significant impact.	Yes
2	Describes measures for complying with Criteria #1 where a significant impact is determined.	Yes
3	Describes measures for complying with Criteria #1 and #2 without assuring that the allowed land uses are consistent with the function, capacity and performance standards of the facility.	No
4	Determinations under Criteria #1, #2, and #3 are coordinated with other local agencies.	Yes
5	Indicates that the presence of a transportation facility shall not be the basis for an exception to allow development on rural lands.	No
6	Indicates that local agencies should credit developments that provide a reduction in trips.	No
7	Outlines requirements for a local street plan, access management plan, or future street plan.	Yes
8	Defines a mixed-use, pedestrian-friendly neighborhood.	No
9	Outlines requirements under which a local government may find that an amendment to a zoning map does not significantly affect an existing and planned transportation facility.	No
10	Outlines requirements under which a local government may amend a plan without applying performance standards related to motor vehicle traffic congestion, delay or travel time.	No
11	Outlines requirements under which a local government may approve an amendment with partial mitigation.	Not Requested

Table 12. Summa	ry of Criteria in	n OAR 660-012-0060
-----------------	-------------------	--------------------

As noted in Table 12, there are eleven criteria that apply to Plan and Land Use Regulation Amendments. Of these, Criteria #1, #2, and #4 are applicable to the proposed land use action. In addition, Section 11 (partial mitigation for industrial/traded sector jobs) could be applied for if required. Criteria #1 and #2 are

28

provided below in italics with responses shown in standard font. Criteria #4 is summarized in Table 4 with a response provided in the "applicable" column.

OAR 660-012-0060 (1) Where an amendment to a functional plan, an acknowledged comprehensive plan, or a land use regulation (including a zoning map) would significantly affect an existing or planned transportation facility, the local government must put in place measures as provided in section (2) of this rule, unless the amendment is allowed under section (3), (9) or (10) of this rule, to assure that allowed land uses are consistent with the identified function, capacity, and performance standards (e.g. level of service, volume-to-capacity ratio, etc.) of the facility. A plan or land use regulation amendment significantly affects a transportation facility if it would:

(a) Change the functional classification of an existing or planned transportation facility (exclusive of correction of map errors in an adopted plan);

(b) Change standards implementing a functional classification system; or

(c) As measured at the end of the planning period identified in the adopted transportation system plan:

(A) Allow land uses or levels of development that would result in types or levels of travel or access that are inconsistent with the functional classification of an existing or planned transportation facility;

**Response:** The proposed UGB land exchange provides negligible regional impacts on the transportation system. The trip generation potential of the existing and proposed lands are similar, and the difference in locations provides the potential to reduce the trip length required along US 395 to access the industrial lands. The types of travel are consistent with the identified facility classifications, and access is consistent with the findings and recommendations of the adopted IAMP.

(B) Degrade the performance of an existing or planned transportation facility such that it would not meet the performance standard identified in the TSP or comprehensive plan; or

**Response:** Capacity needs were previously identified within the study area as part of the IAMP. These include improvements to the I-84 Eastbound Ramp terminal with US 395 and improvements at the US 395/Stanfield Avenue intersection. The previously identified access management strategies and improvements remain adequate to serve area needs through the planning horizon. The proposed land exchange does not change the necessary sizing or control types of identified improvements.

> (C) Degrade the performance of an existing or planned transportation facility that is otherwise projected to not meet the performance standard identified in the TSP or comprehensive plan.

**Response:** Area intersections are forecast to meet performance standards through the planning horizon. Revised analysis as part of this UGB amendment identified that additional minor transportation improvements may be required at the I-84 eastbound ramp terminal with US 395 beyond those identified within the IAMP to meet the previously projected UGB build-out demands. These needs are a result of corrections to the IAMP analysis and not the UGB

amendment and based on current TPAU travel projections are unlikely to be required within the planning horizon.

OAR 660-012-0060 (2) Where a local government determines that there would be a significant effect, compliance with section (1) shall be accomplished through one or a combination of the following unless the amendment meets the balancing test in subsection (2)(e) of this section or qualifies for partial mitigation in section (11) of this rule. A local government using subsection (2)(e), section (3), section (10) or section (11) to approve an amendment recognizes that additional motor vehicle traffic congestion may result and that other facility providers would not be expected to provide additional capacity for motor vehicles in response to this congestion.

(a) Adopting measures that demonstrate allowed land uses are consistent with the planned function, capacity, and performance standards of the transportation facility.

(b) Amending the TSP or comprehensive plan to provide transportation facilities, improvements or services adequate to support the proposed land uses consistent with the requirements of this division; such amendments shall include a funding plan or mechanism consistent with section (4) or include an amendment to the transportation finance plan so that the facility, improvement, or service will be provided by the end of the planning period.

(c) Amending the TSP to modify the planned function, capacity or performance standards of the transportation facility.

(d) Providing other measures as a condition of development or through a development agreement or similar funding method, including but not limited to transportation system management measures or minor transportation improvements. Local governments shall as part of the amendment, specify when measures or improvements provided pursuant to this subsection will be provided.

(e) Providing improvements that would benefit modes other than the significantly affected mode, improvements to facilities other than the significantly affected facility, or improvements at other locations, if the provider of the significantly affected facility provides a written statement that the system-wide benefits are sufficient to balance the significant effect, even though the improvements would not result in consistency for all performance standards.

Response: The previously identified improvements are anticipated to meet area needs throughout the planning horizon with the access management strategies identified within the IAMP. Further refinement of the recommended improvements within the IAMP (and City TSP) may be appropriate to respond to current ODOT policies and to accommodate the previously identified intersection design needs. These design issues would also be required with the current UGB, and do not represent a change as part of the proposed UGB land exchange.

(4) Determinations under sections (1) - (3) of this rule shall be coordinated with affected transportation facility and service providers and other affected local governments.

(a) In determining whether an amendment has a significant effect on an existing or planned transportation facility under subsection (1)(c) of this rule, local governments shall

rely on existing transportation facilities and services and on the planned transportation facilities, improvements and services set forth in subsections (b) and (c) below.

(c) Within interstate interchange areas, the improvements included in (b)(A)–(C) are considered planned facilities, improvements and services, except where:

(A) ODOT provides a written statement that the proposed funding and timing of mitigation measures are sufficient to avoid a significant adverse impact on the Interstate Highway system, then local governments may also rely on the improvements identified in paragraphs (b)(D) and (E) of this section; or

(B) There is an adopted interchange area management plan, then local governments may also rely on the improvements identified in that plan and which are also identified in paragraphs (b)(D) and (E) of this section.

**Response:** The materials presented within this letter have been scoped and prepared in accordance with ODOT procedures, and in review of the adopted IAMP. There are several improvements identified within the IAMP to serve the current UGB, and these general improvements will provide adequate capacity to support the proposed UGB land exchange. As identified within this report, an update to the IAMP is recommended for the following reasons:

- To respond to current ODOT mobility targets;
- To revise the analysis prepared for the US 395/I-84 Eastbound Ramp Terminal;
- To address current ODOT policies related to safety, mobility, and roundabouts; and
- To address the geometric constraints in implementing the previously recommended mitigation measures.

#### FINDINGS AND RECOMMENDATIONS

This section describes the overall findings and recommendations of the proposed UGB Amendment. A summary of these recommendations is provided in Figure 10.

- The City's UGB was coordinated with the State to support forecast population and employment growth. However, acreage along the BNSF rail line is unlikely to serve as productive industrial land due to the ownership, narrow parcel shape, and slopes. The proposed land exchange will incorporate an equivalent acreage of land that is readily developable and situated near the I-84 and US 395 corridors.
- Trip generation comparison of the proposed UGB amendment shows that the trip generation
  potential of both sites is similar. The location of the current industrial lands near the BNSF
  mainline and farther from the I-84 corridor are likely to increase the trip lengths, particularly for
  heavy trucks. The proposed UGB amendment will situate the industrial lands adjacent to the I-84
  corridor.
- A detailed review was conducted to ensure that the UGB amendment could be served by the existing and planned transportation infrastructure identified within the adopted IAMP.

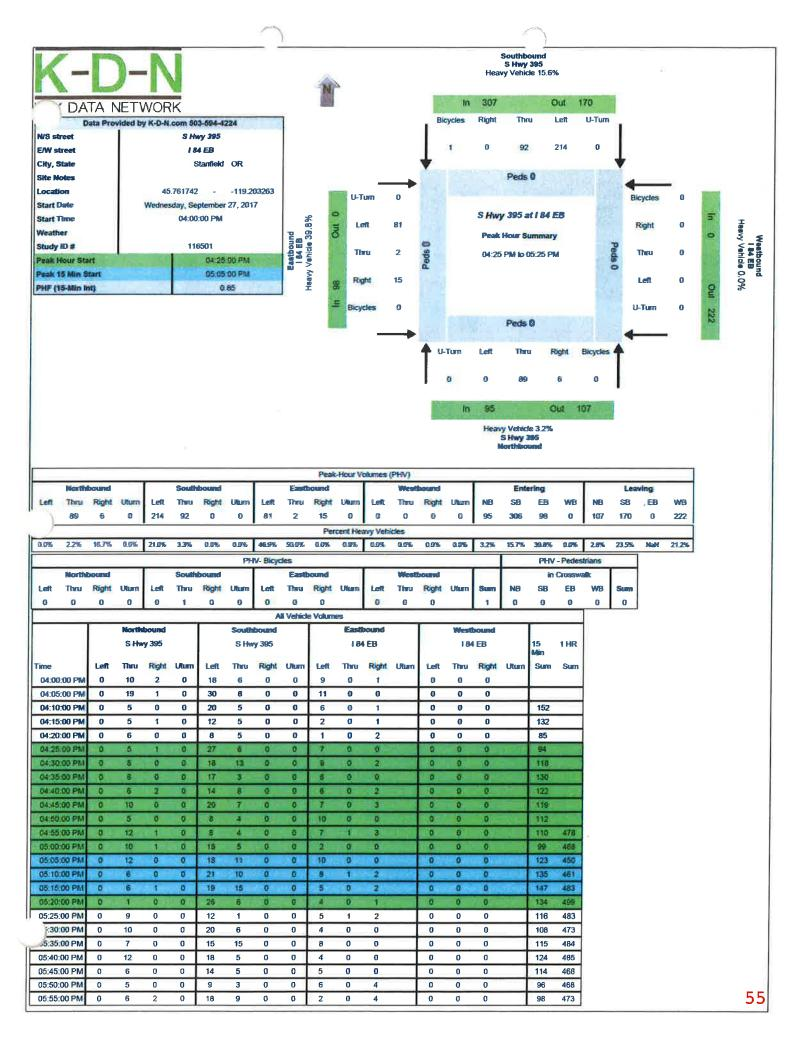


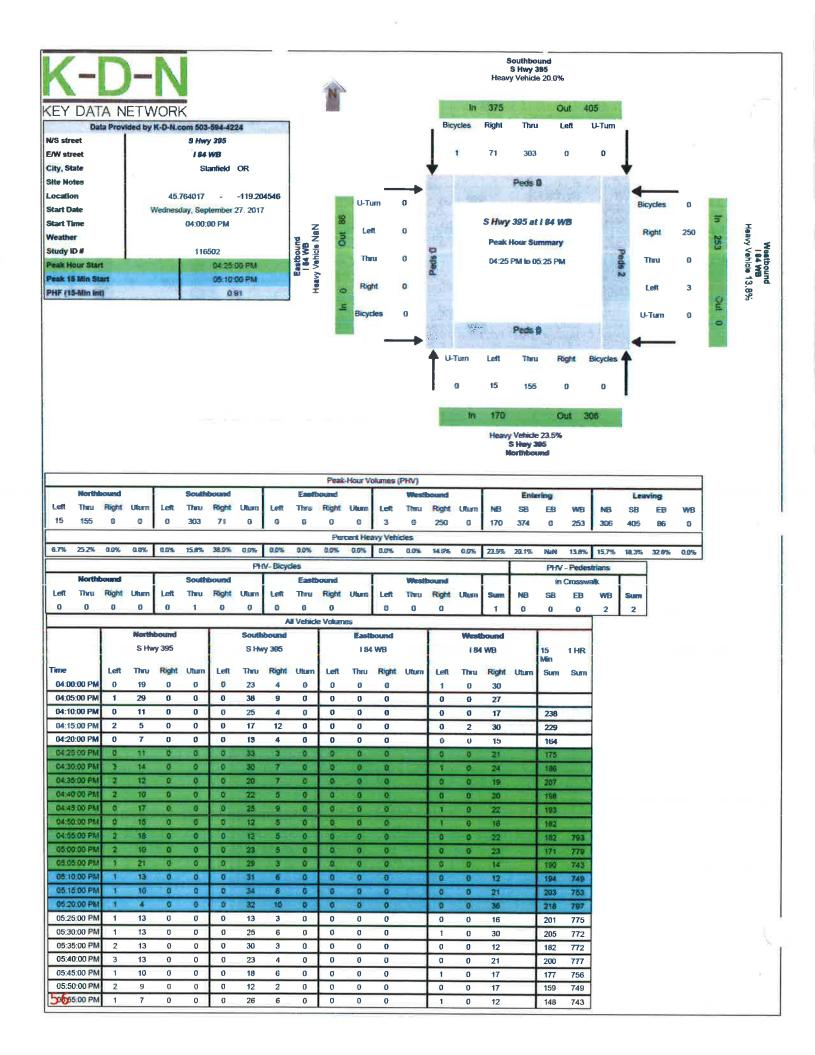
Figure 10. Summary of Findings and Recommendations

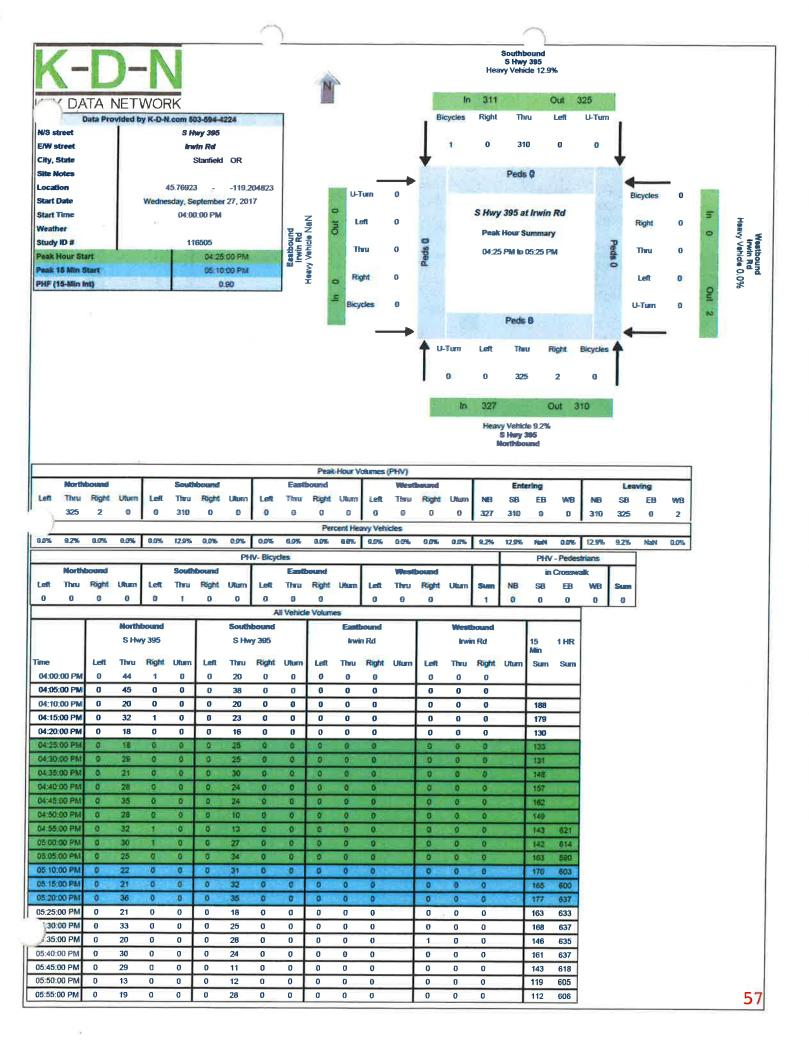
- The IAMP prepared in 2005 projected much higher growth rates than the historical trends that followed its adoption. The change in forecasts reduces the need, scale, and timing of improvements. Further, since the adoption of the IAMP, ODOT policies related to roundabouts, mobility targets, safety, and multimodal provisions have been revised. While the IAMP provides a long-range assessment of interchange access strategies, specific projects and timing will need to be revisited as part of future development.
- As part of the UGB Amendment, refinements to the IAMP (consistent with the general recommendations) are necessary to address functional area needs required to appropriately implement the study recommendations. These include the following:
  - To serve existing UGB lands and amended UGB lands east of US 395, Irwin Road should be closed as part of any initial development, and an eastern extension of Stanfield Avenue should serve as the primary access to these lands.
  - Improvements are required at the US 395/Stanfield Avenue intersection to serve longterm needs. This could either take the form of a multi-lane roundabout or a traffic signal. The ultimate selection of an intersection treatment could be based on available grants, private/public funding partnerships, and coordination with a wide range of modal and jurisdictional stakeholders.
    - -If signalization of the US 395/Stanfield Avenue intersection is selected (as identified in the current IAMP and TSP), this will require the provision of a threelane cross-section to the east (to provide separate left- and through/right-turn lanes) and a new southbound left-turn lane along US 395. The new southbound left-turn lane should provide a minimum storage length of 250 feet, but with the truck demands a longer storage bay would be preferred. The ability to develop a southbound left-turn bay is limited by the proximity to the four-lane (70-foot width) bridge over the Stanfield Drain to the north. To provide the necessary southbound left-turn storage bay, the Stanfield Avenue intersection should either be relocated to the south (to 1,320 feet to maintain ODOT interstate interchange spacing standards), or striping changes will be required along the bridge that will narrow the existing shoulders. This decision should consider potential modifications to adopted plans for a multi-use trail system along US 395 and could require either bridge widening or separate bicycle and pedestrian bridges along the corridor. Consistent with the recommendations within the IAMP, signalization would occur when warranted.
    - If a roundabout is selected (consistent with ODOT's current "roundabout first" policies) the multilane design should accommodate a four-lane section along US 395 (with raised splitter islands) and single-lane approaches from Stanfield Avenue. Appropriate freight accommodations will be critical within this design, both to accommodate over-dimensional loads and to allow typical interstate trucks to maintain their own lane while maneuvering through the roundabout.
  - Signalization of the US 395/I-84 eastbound ramps in their current configuration (as identified within the IAMP) is not adequate to accommodate the forecast demands with or without the UGB amendment. If the high projected demands for southbound to I-84 eastbound travel are realized, the intersection will require additional turn lanes or a modified partial cloverleaf interchange design. As noted above, the demand projections within the IAMP are significantly higher than historical or projected area growth trends. Updates to the IAMP are recommended to address this deficiency. Signalization with the existing configuration could accommodate 210% overall intersection volume growth, which is expected to meet area demands beyond the planning horizon.

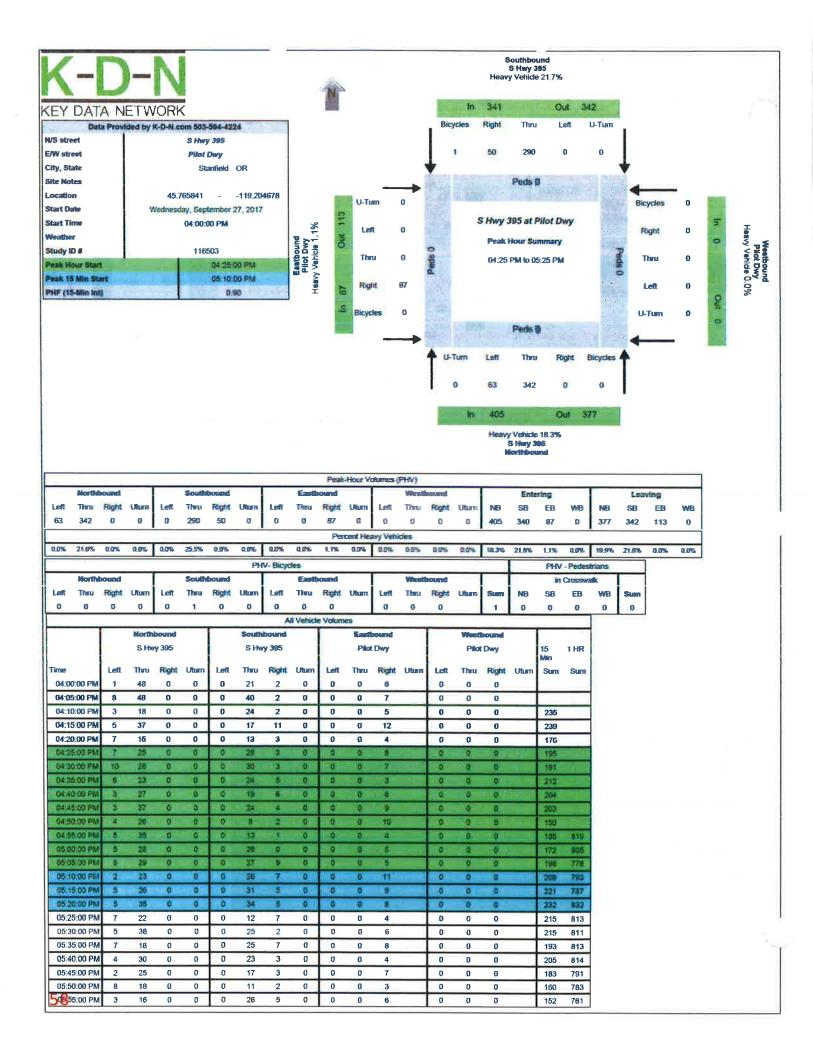
- While projected to meet ODOT mobility standards, high left-turn delays are forecast at the US 395/I-84 westbound ramps based on the travel projections within the IAMP with or without the UGB amendment. The increased delays are dependent on growth toward the south within Echo and may not fully materialize within the planning horizon based on historical and current forecast travel projections. The provision of a roundabout at the US 395/Stanfield Avenue intersection could provide mitigation by supporting a U-turn, providing a travel alternative for peak period left-turn demands.
- The restricted access opposite the Pilot Travel Center passenger car access is anticipated to serve right-in, right-out movements. The ability to also serve left-in maneuvers from the north will be dependent on the ultimate location of the Stanfield Avenue intersection. If the intersection is relocated to the south to accommodate a new southbound left-turn bay for the signalized US 395/Stanfield Avenue intersection the remaining median space may be inadequate to accommodate the southbound left-in maneuver.

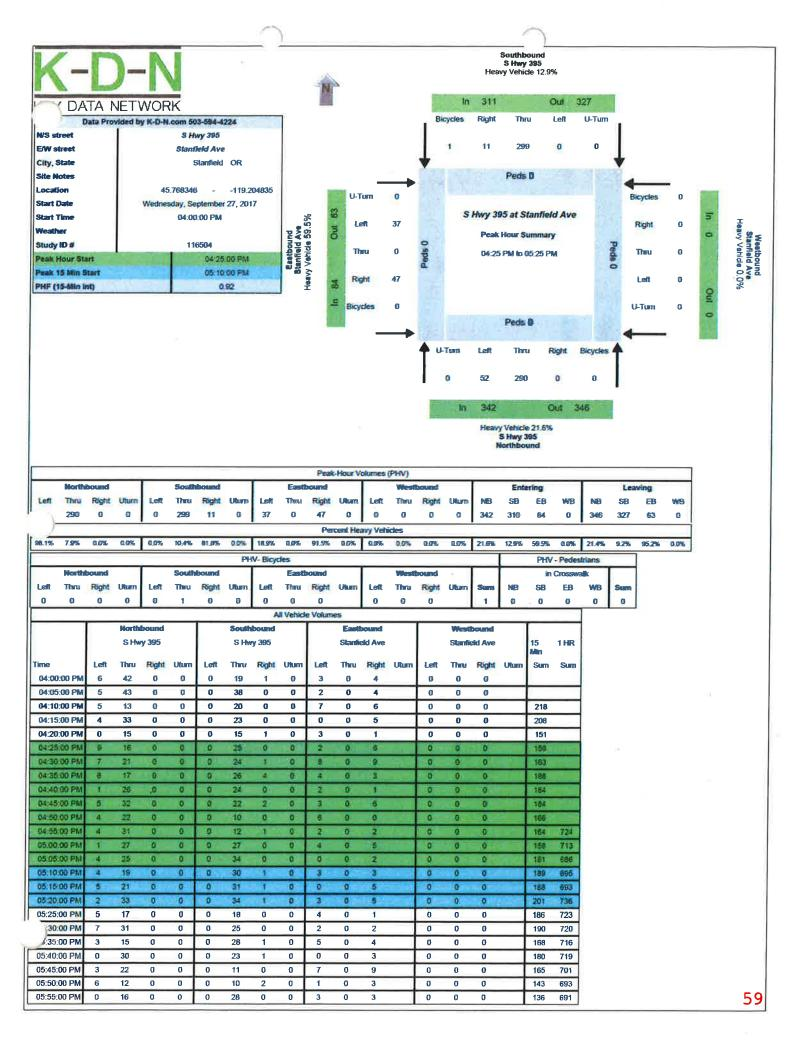
The proposed UGB amendment does not significantly impact the transportation system as it does not change area needs or improvements. However, changes in ODOT policies, functional geometric requirements to implement the IAMP recommendations, and significantly lower historical and projected travel projections along the US 395 corridor indicate that the need and timing of improvements may be delayed beyond the original forecasts. In addition, as development occurs it is expected that further refinement of the improvement designs will be required to fully address the multimodal and geometric needs.

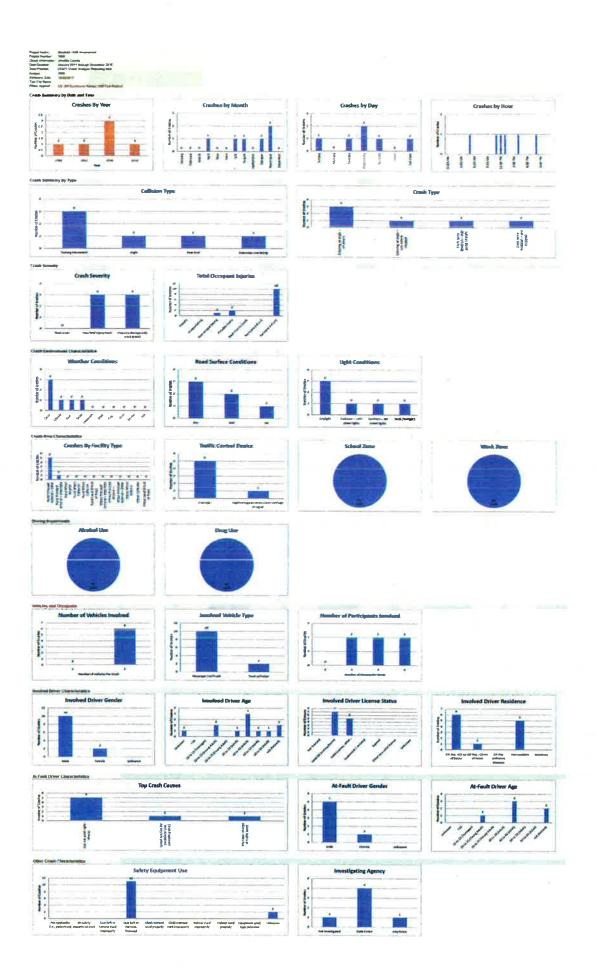





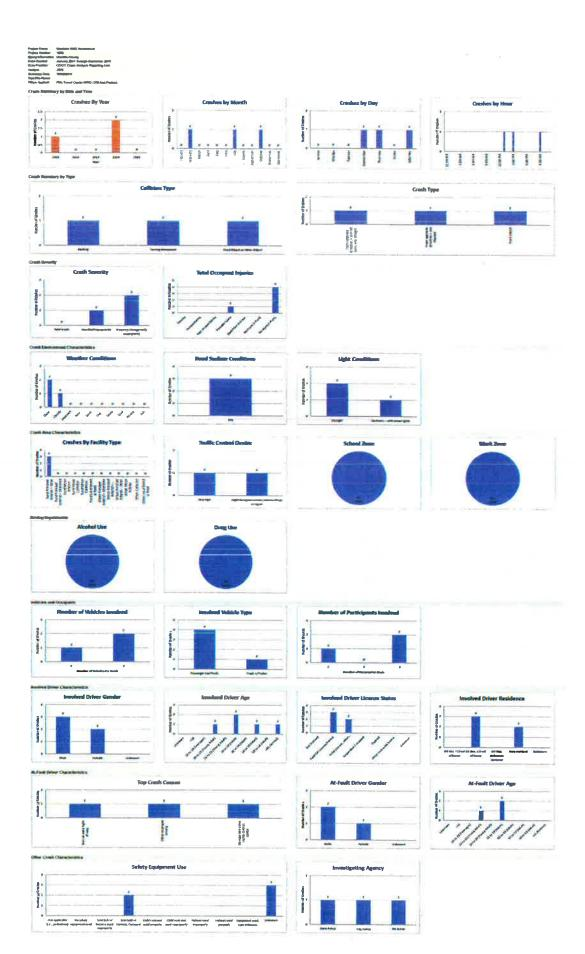


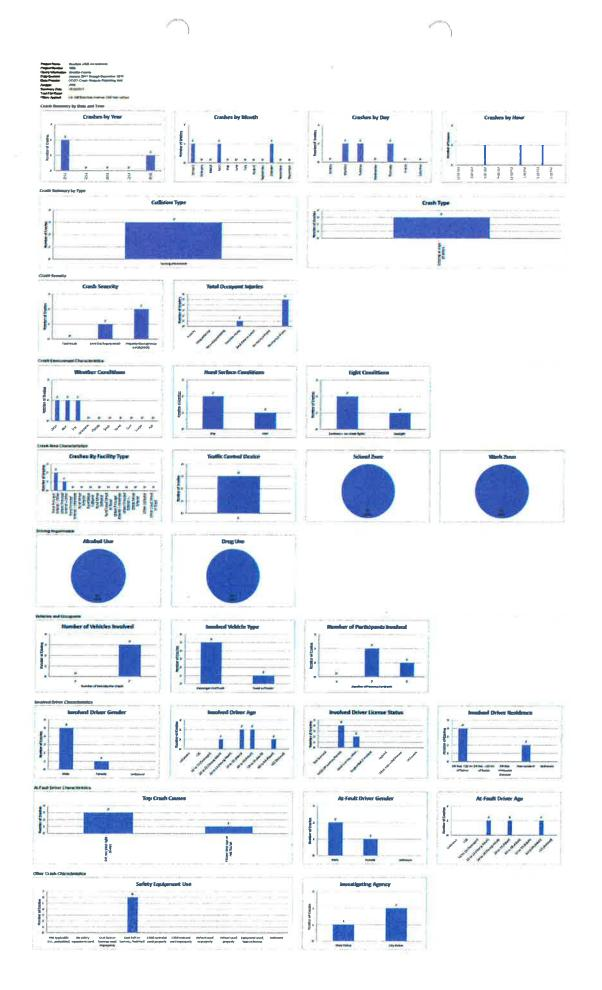


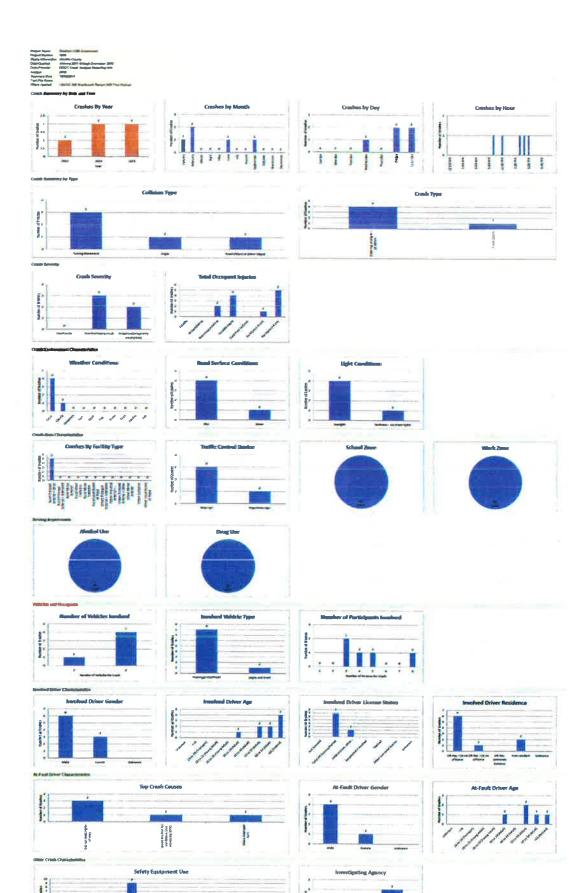












Ľ

rama Halmad want

rauri Childre

The spectration is required to a set by the spectration of the spectra

Intersection	ist	a incha		44.20			din				2.13	Valence -	
Int Delay, s/veh	0												
Movement	EBL	EBT	EBR	WBL	WBT	WBR	NBL	NBT	NBR	SBL	SBT	SBR	
ane Configurations		4			4	-		414	1		412		
Traffic Vol, veh/h	0	0		0	0	0	0	340	2	0	311	0	
Future Vol, veh/h	0	0	0	0	0	0	0	340	2	0	311	0	
Conflicting Peds, #/hr	0	0	0	0	0	0	0	0	0	0	0	0	
Sign Control	Stop	Stop	Stop	Stop	Stop	Stop	Free	Free	Free	Free	Free	Free	
RT Channelized	-		None			None	-	16	None	*	-	None	
Storage Length	14	-		1	5					-	÷.	-	
/eh in Median Storage,	# -	0	1.10	-	0	-		0			0	1.4	
Grade, %	-	0	-	-	0	-	-	0	-	-	0	-	
Peak Hour Factor	90	90	90	90	90	90	90	90	90	90	90	90	
leavy Vehicles, %	0	0	0	0	0	0	0	11	0	0	13	0	
Vivint Flow	0	0	0	0	0	0	Ő	378	2	0	346	0	
	-			all states									
	inor2		_	dinor1	100		lajor1	N. N. D		Aajor2		100	
Conflicting Flow All	535	726	173	552	725	190	346	0	0	380	0	0	
Stage 1	346	346		379	379	16				16		S. 180	
Stage 2	189	380		173	346		-			*			
Critical Hdwy	7.5	6.5	6.9	7.5	6.5	6.9	4.1	1,5 (*)	1. 1. 19	4.1		14. 34	
Critical Howy Stg 1	6.5	5.5		6.5	5.5	-1	-	•		•	-	-	and the second second
Critical Hdwy Stg 2	6.5	5.5	1.18	6.5	5.5				10.5	u des	5.8		
ollow-up Hdwy	3.5	4	3.3	3.5	4	3.3	2.2		•	2.2	*	•	
ot Cap-1 Maneuver	433	354	847	421	354	826	1224	1		1190	1.00	CV 188	
Stage 1	649	639		620	618	-	•			15		*	
Stage 2	800	617	100	818	639						1941	· •	
latoon blocked, %		100.000.00							-			-	
lov Cap-1 Maneuver	433	354	847	421	354	826	1224		3. Sett	1190	1 ( 10)		
Nov Cap-2 Maneuver	433	354		421	354	•	•		-		( <b>*</b> )	-	
Stage 1	649	639	1	620	618	1.04	0.00	. ×.		( ). ()		- e.	and a second second
Stage 2	800	617		818	639	-	0-0-0	-		2.2			
pproach	EB			WB		11.50	NB		1.1.1.1.1.1	SB	11 152	A-13/	
ICM Control Delay, s	0	-		0		11000	0			0	1010		
ICM LOS	A		2112	A			U			U		4,214	
ICM LOS	A		5.813	A					"Theod	51 E 9 E	134.5	6 - 6	8168-810-5-38
linor Lane/Major Mymt	10	NBL	NBT	NBR E	BLn1V	BLnt	SBL	SBT	SBR	8120	102.000		
apacity (veh/h)		1224				12-35	1190		- ÷				
CM Lane V/C Ratio		-	-	-		i i	-						
CM Control Delay (s)	1.64	0		-	0	0	0		100	100	S and		
CM Lane LOS		A		-	A	A	A		-				
CM 95th %tile Q(veh)	100	0		100		1	0	EN.				-	Community of the Owner of the O

Synchro 10 Report Page 1

2: S Hwy 395 & Stanfield Avenue 10/31/2017

		_				5 H 2	_						_	
at Delay alust	2.3				- «u	1530	1.1		a Canada					18
nt Delay, s/veh	2.3													
lovement	EBL	EBR	NBL	NBT	SBT	SBR		5 10	1	26 fee		Sn E	4	14
ane Configurations	٦	1	1	**	仲									
raffic Vol, veh/h		48	53	297	306	11				1.1	ð	20.12	1997	n e
uture Vol, veh/h	38	48	53	297	306	11				_				
onflicting Peds, #/hr	. 0	۲	. 0	150	7 B	0		- 1	1.000	2.1	1.1		. 441 P	10
ign Control	Stop	Stop	Free	Free	Free	Free								
T Channelized		None	-	None		None			2.06	20.5	20112	1.50	- 1-5	185
orage Length	300	0	325											
eh in Median Storage				0	0				1.5		1 N U	100	1911	
rade, %	0	-	-	0	0	-							_	
eak Hour Factor	92	92	92	92	92	92			100	128.		- UM	"Exc"	8 fe
eavy Vehicles, %	19	91	98	8	10	82						_		
Ivmt Flow	41	52	58	323	333	12	2		1.57.5			비가리면		
lajor/Minor	Minor2		Majori		Major2					i - ile	1001			1.5
onflicting Flow All	617	173	345	0	major 2	0								
Stage 1	339	115	040			-		-				-		8
Stage 2	278										07			
ritical Hdwy	7.18	8.72	6.06			-			and the state					-
ritical Hdwy Stg 1	6.18	-	0.00	-	-								_	
ritical Hdwy Stg 2	6.18			11		-		111						
ollow-up Hdwy	3.69	4.21	3.18		-									- 11
ot Cap-1 Maneuver	385	621	735	-		10.00	100	-				- 15		
Stage 1	645	-			-									
Stage 2	696	1155		- 20		60 E								
atoon blocked, %	000		100 A.											
ov Cap-1 Maneuver	355	621	735			1. 1. 207	di da		Dub E		204			
lov Cap-2 Maneuver	355	021	100	-	-	-	104 040				04 A (6)			
Stage 1	594		114				11 - T	100	-	-	10.00		1.00	
Stage 2	696		~		-				Decale		10.1			11-12-1
	300	-		Sant S			<b>E</b> hone a	i nac		100				
pproach	EB		NB	_	00	-	T Court	-						
	_	ALC: NO. OF	1.6	-	SB				-		-	a state of the		
ICM Control Delay, s ICM LOS	13.0 B		1.0		U	1		1000						
ICM LUS	Б		- 4	1	1997 - 1997 1997 - 1997	1.0	-	en S		- 14 K - 7			-	1.5
Ainor Lane/Major Myn	of	NBL	NOT	EBLn1	E91 -2	SBT	SBR							
apacity (veh/h)		735									-			-
ICM Lane V/C Ratio	10.00		Sup#	355 0.116	621	1. 2	n tip et				-			11
		0.078				-		1 1 1 1 1 1 1 1 1 1 1 1 1 1 1 1 1 1 1	-					
ICM Control Delay (s ICM Lane LOS		10.3			11.3									
ICM Lane LUS ICM 95th %tile Q(veh		B		~	B	9 <b>7</b> 8								
ICM ADDI WILLS CITABL		0.3	() = ( <del>*</del>	0.4	0.3	1.1	1.15		- خدیده این	- الباسطة				

HCM 6th TWSC Transight Consulting LLC Synchro 10 Report Page 2

# 3: S Hwy 395 & Pilot RIRO Dwy 10/31/2017

· · · · · · · · · · · · · · · · · · ·	_		_			
Intersection	2.00			01510	enatori (	13/12-1
Int Delay, s/veh	1.7					
		100	Arms	AUTOT	ODT	000
Movement	EBL	EBR	NBL	NBT	SBT	SBR
Lane Configurations		1	7	**	41	
Traffic Vol, veh/h	0	89	65	351	297	51
Future Vol, veh/h	0	89	65	351	297	51
Conflicting Peds, #/hr	0	0	0	0	0	0
Sign Control	Stop	Stop	the second se	Free	Free	Free
RT Channelized	-	None		a sectored.	1 - 1	
Storage Length		0	125	-	-	-
Veh in Median Storage,				0	0	
Grade, %	0	-	-	0	0	-
Peak Hour Factor	90	90	90	90	90	. 90
Heavy Vehicles, %	0	1	0	22	26	0
Mvmt Flow	0	99	72	390	330	57
Major/Minor N	linor2		Major1		Major2	Sec. 2.
Conflicting Flow All		194	387	0	najoi z	0
Stage 1	-	134	307			U
		-		1.00		
Stage 2	-		-	-	-	-
Critical Hdwy		6.92	4.1			*
Critical Hdwy Stg 1	-		-	-	-	-
Critical Hdwy Stg 2		1		1.1.1		-
Follow-up Hdwy	-	3.31	2.2	-	-	
Pot Cap-1 Maneuver		818	1183		1. 1. 1.	1
Stage 1	0	-	-	-	-	-
Stage 2	0			0.64	100	100 4
Platoon blocked, %				-	-	-
Mov Cap-1 Maneuver	- 1.2	818	1183	81 <b>*</b>		
Mov Cap-2 Maneuver		-	-			-
Stage 1	1. *			554		25.44
Stage 2	-	-	-	-	-	-
		13.5	19		S	
A second second	-	di seren	110		00	-
Approach	EB	10.712	NB	Street Store	SB	1000
HCM Control Delay, s	10	<b>TEN</b>	1.3	10	0	
HCM LOS	B	-	-			
Minor Lane/Major Mvmt	1000	NBL	NBTE	BLn1	SBT	SBR
Capacity (veh/h)		1183	-		-	-
HCM Lane V/C Ratio		0.061		0.121		
HCM Control Delay (s)	a Maha	8.2	-	1000		Sec.
HCM Lane LOS		A		B		
HCM 95th %tile Q(veh)		0.2	-	Contractor of	-	Central P
TOW Sour 76the G(ven)		U.Z		0.4		10 E

	1.21	1000	1		9.94	1 - * sf		al and				1	20 A 4	
0.3														
EBL	EBT	EBR	WBL	WBT	WBR	NBL	NBT	NBR	SBL	SBT	SBR	10.50	1 - 1 - 2	200
				र्स	1	7	+			4	1			
0	0	0	3	0	256	15	159	0	0	311	73	1.0		2.5.27
0	0	0	3	0	256	15	159	0	0	311	73			
• 0		- 1		14.0		1	. 0			-	1	4 <sup>100</sup>	<u>e</u>	
Stop	Stop	Stop	Stop	Stop	Stop	Free	Free	Free	Free	Free	Free			
		None		19132	Free	1.1	-	None	1	-	None	i state		1
	¥		180	-	0	115		-	14	-	0			
# -	0		-	0		1.00	0	1948	02	0	-	12.0		
-	0	-	-	0	-	-	0	-	14	0	-			
91	91	91	91	91	91	91	91	91	91	91	91	12114	2	1.1.1.1
0	0	0	0	0	14	7	25	0	0	16	38			
0	0	0	3	0	281	16	175	0	0	342	80	1.11	12.01	100
					- 1		-14		Aajor2		12.12	2 a kak	No. 14	10.00
		-	589	631		424	0	-		*	0			
	14		207	207							÷ .			100
_	_	_						-	9 <b>1</b> 1					
	4					4.17			11 10					122
			5.4		-	-	-	-	-	-	-			
Contract of the	1.54	1 1 N			n .	1.18				1	TON:			
_	_			-				-	0)•:					
		14-1			0	1109		0	0		1.000			
_	_	_				-		0	0			_		
838		1	694	590	0	1. 195		0	0					8. R. S.
_	_	_		_			-	_		-	-			
Play		21				1109		-		11.2	1.00			
				0				-	390	~	- (*	_		
	- 74	100		0										
-			694	0	-		-		100	-				
					2002				- e		4			
	1000	200	and the second			the second s	1.1	-	SB				-	11. A
	1			4		0.7	1 - 6 -		0			1.1		
			B	dir P	1.175	0.000			in the second	53.005			1993	
	NPI	NET	VELET	MBL 62	007	SPD		CZ II.Z		A CONTRACTOR				-
· Propriet t	_									*				
												- 110	n sa ha	
							241		_			_		-
	0.3	1.1.1.1.1.1.1.1.1.1.1.1.1.1.1.1.1.1.1.1.	12.8	U										
	Α		В	Α	-	2						-	24643	
	EBL 0 0 5top - - - - - - - - - - - - - - - - - - -	EBL         EBT           0         0           0         0           Stop         Stop           -         -           -         -           -         0           91         91           0         0           91         91           0         0	EBL         EBT         EBR           0         0         0           0         0         0           0         0         0           10         0         0           -         -         None           -         0         -           -         0         -           91         91         91           0         0         0           0         0         0           0         0         0           0         0         0           0         0         0           0         0         0           0         0         0           0         0         0           0         0         0           0         0         0           0         0         0           0         0         0           0         0         0           0         0         0           0         0         0           0         0         0	EBL         EBT         EBR         WBL           0         0         0         3           0         0         0         3           0         0         0         3           Stop         Stop         Stop         Stop           -         -         None         -           -         0         -         -           91         91         91         91           0         0         0         0         3           0         0         0         0         3           0         0         0         0         3           0         0         0         0         3           0         0         0         0         3           0         0         0         0         3           207         382         64         5.4           3.5         474         3.5         474           832         694         694           467         467         820           694         12.8         B           NBL         NBTWBLIN         12.8           NBL	EBL         EBT         EBR         WBL         WBT           0         0         0         3         0           0         0         0         3         0           0         0         0         3         0           0         0         0         3         0           0         0         0         3         0           0         0         0         3         0           -         Norre         -         -         0           -         0         -         0         -         0           -         0         0         0         0         0         0           91         91         91         91         91         91         0           0         0         0         0         0         0         0         0           0         0         0         0         0         0         0         0           0         0         0         0         0         0         0         0         0         0         0         0         0         0         0         0         0	EBL         EBT         EBR         WBL         WBT         WBR           0         0         0         3         0         256           0         0         0         3         0         256           0         0         0         3         0         256           0         0         0         3         0         256           0         0         3         0         256           0         0         5top         Stop         Stop         Stop           -         None         -         -         Free           -         0         -         -         0         -           91         91         91         91         91         91           0         0         0         3         0         281           0         0         0         3         0         281           -         207         207         -         -           382         424         -         -         5.4         -           -         5.4         5.5         -         -         -           467	EBL         EBR         WBL         WBT         WBR         NBL           0         0         0         3         0         256         15           0         0         0         3         0         256         15           0         0         0         3         0         256         15           0         0         0         3         0         256         15           0         0         5top         Stop         Stop         Stop         Free         -           -         -         -         180         -         0         115           #         0         -         -         0         -         -           0         0         -         0         0         115           #         0         0         0         0         14         7           0         0         0         3         0         281         16           #         #         10         115         -         -         382         424         -         -           589         631         -         424         -         - </td <td>EBL         EBT         EBR         WBL         WBT         WBR         NBL         NBT           0         0         0         3         0         256         15         159           0         0         0         3         0         256         15         159           0         0         0         3         0         256         15         159           0         0         0         3         0         256         15         159           0         0         0         5top         Stop         Stop         Free         -         -           -         None         -         -         0         115         -           -         0         -         -         0         115         -           -         0         -         -         0         115         -           0         0         0         0         0         14         7         25           0         0         0         3         0         281         16         175           -         589         631         -         424         0</td> <td>EBL         EBT         EBR         WBL         WBT         WBR         NBL         NBT         NBR           0         0         0         3         0         256         15         159         0           0         0         0         3         0         256         15         159         0           0         0         3         0         256         15         159         0           Stop         Stop         Stop         Stop         Stop         Stop         Free         Free</td> <td>EBL         EBT         EBR         WBL         WBT         WBR         NBL         NBT         NBR         SBL           0         0         0         3         0         256         15         159         0         0           0         0         0         3         0         256         15         159         0         0           0         0         3         0         256         15         159         0         0           0         0         3         0         256         15         159         0         0           0         0         16         15         159         0         0         0         0         0         0         0         0         0         0         0         0         0         0         0         0         0         0         0         0         0         0         0         0         0         0         0         0         0         0         0         0         0         0         0         0         0         0         0         0         0         0         0         0         0         0         0<!--</td--><td>EBL         EBT         EBR         WBL         WBT         WBR         NBL         NBT         NBR         SBL         SBT           0         0         0         3         0         256         15         159         0         0         311           0         0         0         3         0         256         15         159         0         0         311           0         0         5top         Stop         Stop         Stop         Free         Free</td><td>EBL         EBR         WBL         WBT         WBR         NBL         NBT         NBR         SBL         SBT         SBR           0         0         0         3         0         256         15         159         0         0         311         73           0         0         0         3         0         256         15         159         0         0         311         73           0         0         0         3         0         256         15         159         0         0         311         73           0         0         0         3         0         256         15         159         0         0         311         73           0         0         None         -         Free         Free</td><td>EBL         EBR         WBL         WBL         WBR         NBL         NBR         NBR         SBL         SBT         SBR           0         0         0         3         0         256         15         159         0         0         311         73           0         0         0         3         0         256         15         159         0         0         311         73           0         0         0         3         0         256         15         159         0         0         311         73           0         0         5top         Stop         Stop         Stop         Free         Free         Free         Free         Free         Free         Free         Free         None         -         0         -         0         -         0         -         0         -         0         -         0         -         0         -         0         -         0         -         0         -         0         -         0         -         -         0         -         -         0         -         -         0         0         -         -</td><td>EBL         EBR         WBL         WBT         WBR         NBL         NBT         NBR         SBL         SBT         SBR           0         0         0         3         0         256         15         159         0         0         311         73           0         0         0         3         0         256         15         159         0         0         311         73           0         0         0         3         0         256         15         159         0         0         311         73           0         0         0         28         0         0         32         28         28         28         28         28         28         28         28         28         28         28         28         28         28         28         28         28         28         28         28         28         28         28         28         28         28         28         28         28         28         28         28         28         28         28         28         28         28         28         28         28         28         28         28</td></td>	EBL         EBT         EBR         WBL         WBT         WBR         NBL         NBT           0         0         0         3         0         256         15         159           0         0         0         3         0         256         15         159           0         0         0         3         0         256         15         159           0         0         0         3         0         256         15         159           0         0         0         5top         Stop         Stop         Free         -         -           -         None         -         -         0         115         -           -         0         -         -         0         115         -           -         0         -         -         0         115         -           0         0         0         0         0         14         7         25           0         0         0         3         0         281         16         175           -         589         631         -         424         0	EBL         EBT         EBR         WBL         WBT         WBR         NBL         NBT         NBR           0         0         0         3         0         256         15         159         0           0         0         0         3         0         256         15         159         0           0         0         3         0         256         15         159         0           Stop         Stop         Stop         Stop         Stop         Stop         Free         Free	EBL         EBT         EBR         WBL         WBT         WBR         NBL         NBT         NBR         SBL           0         0         0         3         0         256         15         159         0         0           0         0         0         3         0         256         15         159         0         0           0         0         3         0         256         15         159         0         0           0         0         3         0         256         15         159         0         0           0         0         16         15         159         0         0         0         0         0         0         0         0         0         0         0         0         0         0         0         0         0         0         0         0         0         0         0         0         0         0         0         0         0         0         0         0         0         0         0         0         0         0         0         0         0         0         0         0         0         0         0 </td <td>EBL         EBT         EBR         WBL         WBT         WBR         NBL         NBT         NBR         SBL         SBT           0         0         0         3         0         256         15         159         0         0         311           0         0         0         3         0         256         15         159         0         0         311           0         0         5top         Stop         Stop         Stop         Free         Free</td> <td>EBL         EBR         WBL         WBT         WBR         NBL         NBT         NBR         SBL         SBT         SBR           0         0         0         3         0         256         15         159         0         0         311         73           0         0         0         3         0         256         15         159         0         0         311         73           0         0         0         3         0         256         15         159         0         0         311         73           0         0         0         3         0         256         15         159         0         0         311         73           0         0         None         -         Free         Free</td> <td>EBL         EBR         WBL         WBL         WBR         NBL         NBR         NBR         SBL         SBT         SBR           0         0         0         3         0         256         15         159         0         0         311         73           0         0         0         3         0         256         15         159         0         0         311         73           0         0         0         3         0         256         15         159         0         0         311         73           0         0         5top         Stop         Stop         Stop         Free         Free         Free         Free         Free         Free         Free         Free         None         -         0         -         0         -         0         -         0         -         0         -         0         -         0         -         0         -         0         -         0         -         0         -         0         -         -         0         -         -         0         -         -         0         0         -         -</td> <td>EBL         EBR         WBL         WBT         WBR         NBL         NBT         NBR         SBL         SBT         SBR           0         0         0         3         0         256         15         159         0         0         311         73           0         0         0         3         0         256         15         159         0         0         311         73           0         0         0         3         0         256         15         159         0         0         311         73           0         0         0         28         0         0         32         28         28         28         28         28         28         28         28         28         28         28         28         28         28         28         28         28         28         28         28         28         28         28         28         28         28         28         28         28         28         28         28         28         28         28         28         28         28         28         28         28         28         28         28</td>	EBL         EBT         EBR         WBL         WBT         WBR         NBL         NBT         NBR         SBL         SBT           0         0         0         3         0         256         15         159         0         0         311           0         0         0         3         0         256         15         159         0         0         311           0         0         5top         Stop         Stop         Stop         Free         Free	EBL         EBR         WBL         WBT         WBR         NBL         NBT         NBR         SBL         SBT         SBR           0         0         0         3         0         256         15         159         0         0         311         73           0         0         0         3         0         256         15         159         0         0         311         73           0         0         0         3         0         256         15         159         0         0         311         73           0         0         0         3         0         256         15         159         0         0         311         73           0         0         None         -         Free         Free	EBL         EBR         WBL         WBL         WBR         NBL         NBR         NBR         SBL         SBT         SBR           0         0         0         3         0         256         15         159         0         0         311         73           0         0         0         3         0         256         15         159         0         0         311         73           0         0         0         3         0         256         15         159         0         0         311         73           0         0         5top         Stop         Stop         Stop         Free         Free         Free         Free         Free         Free         Free         Free         None         -         0         -         0         -         0         -         0         -         0         -         0         -         0         -         0         -         0         -         0         -         0         -         0         -         -         0         -         -         0         -         -         0         0         -         -	EBL         EBR         WBL         WBT         WBR         NBL         NBT         NBR         SBL         SBT         SBR           0         0         0         3         0         256         15         159         0         0         311         73           0         0         0         3         0         256         15         159         0         0         311         73           0         0         0         3         0         256         15         159         0         0         311         73           0         0         0         28         0         0         32         28         28         28         28         28         28         28         28         28         28         28         28         28         28         28         28         28         28         28         28         28         28         28         28         28         28         28         28         28         28         28         28         28         28         28         28         28         28         28         28         28         28         28         28

8.4

## 5: S Hwy 395 & I-84 Eastbound Ramps 10/31/2017

## Intersection Int Delay, s/veh

Movement	EBL	EBT	EBR	WBL	WBT	WBR	NBL	NBT	NBR	SBL	SBT	SBR	S STOLLE	
Lane Configurations		\$			2			1	1	7	*			
Traffic Vol, veh/h	83	2	15	1.51	0	. 0		91	6	219	94	0	1.1.2	and the states
Future Vol, veh/h	83	2	15	Ő	0	0	0	91	6	219	94	0		
Conflicting Peds, #/hr		0					.0	0			. 0		1-13115	CONCEPT:
Sign Control	Stop	Stop	Stop	Stop	Stop	Stop	Free	Free	Free	Free	Free	Free		
RT Channelized	19.76		None			None	1.1.3		None			None	i i veze	1. 1. 1. 1. 1.
Storage Length	-	-	4			-	-	-	125	420	14-	-		
Veh in Median Storage,	# -	0			16979			0			0	1.10	G- 674	Mary Last
Grade, %	-	0	-	-	0	-		0	-	-	0	-		
Peak Hour Factor	85	85	85	85	85	85	85	85	85	85	85	85		
leavy Vehicles, %	47	50	0	0	0	0	0	2	17	21	3	0		
Wymt Flow	98	2	18	0	0	0	0	107	7	258	111	0	2012/07	1.110.000

Major/Minor	Minor2			y en	Me	ijor1	15 2 1	1	Major2	N HER	2.15	6.25		- 1 - C
Conflicting Flow All	738	741	111			~	0	0	114	0	0			
Stage 1	627	627	and the second second					- 14	1	100			in the star	18 W - V
Stage 2	111	114	-					-	•	-	-			
Critical Hdwy	6.87	7	6.2			1.00			4.31					
Critical Hdwy Stg 1	5.87	6				( <b>.</b>	9 <b>4</b>		×.,	(#)	-			
Critical Hdwy Stg 2	5.87	6	an set the				17.00				1.4			
Follow-up Hdwy	3.923	4.45	3.3			-		-	2.389		÷			
Pot Cap-1 Maneuver	327	292	948			0	and seeing	1	1365	- 14 A	0			
Stage 1	456	409	-			0	-	*		5 <b>8</b> 1	0			
Stage 2	813	717				0			1.5 26.3		0			
Platoon blocked, %														
Mov Cap-1 Maneuver	265	0	948			1.18	1		1365	1.000	1.4			
Mov Cap-2 Maneuver	265	0	-			-	1	-		-	-			
Stage 1	370	0					100				-			
Stage 2	813	0	-	21211212	2012	2210			-	-	-	14-24		
Approach	EB		1917 7 10	1453	8	NB	1.22		SB					
HCM Control Delay, s	24.7	19.0	2.01.125			0	No.		5.8	10.15	Sec. 19	Sec.		11611
HCM LOS	С			SERVE	- 2 - 1 <sup>-</sup>	1.0	585 EV	1.00						
Minor Lane/Major Mvm	ıt	NBT	NBR EBLn1	SBL	SBT		i and	E più la			in in	n sa njuh	1. 1. 1.	NO.
Capacity (veh/h)	7.111.1		- 298	1365					1.0		1.000	T. 14 (01.)	and the second	
HCM Lane V/C Ratio		-	- 0.395	0.189	-									
HCM Control Delay (s)	98243	100	- 24.7	8.2	1	12	1.6	18/5	1.25		a	Sec	la de	1.00
HCM Lane LOS		-	- C	Α	-									
HCM 95th %tile Q(veh)	1111	5	- 1.8	0.7	5.3.1	3153	5.4	deriv		- S.		323	9 . j.e.,	a billion

-low-allast	10-0-1											-	
ntersection nt Delay, s/veh	0	1000			nt Sin H		10.00			2.00			A STATE OF A STATE OF
Vovement	EBL	EBT	EBR	WBL	WBT	WBR	NBL	NBT	NBR	SBL	SBT	SBR	
ane Configurations		4			4			412			412		
Traffic Vol, veh/h	0	0	0	0	0	0	0	886	- 0	0	807	0	State of the
Future Vol, veh/h	0	0	0	0	0	0	0	886	0	0	807	0	
Conflicting Peds, #/hr	0	. 0	. 0	10.0	NR 🐠	18 - <b>B</b>					meter O	0	CLEEP STOCKWOOD PARP
Sign Control	Stop	Stop	Stop	Stop	Stop	Stop	Free	Free	Free	Free	Free	Free	
RT Channelized		11.22	None			Nona	1	-	None	1.0	-	None	The Martin States
Storage Length		-	-	-	-	<b>.</b>	-		-		-		
/eh in Median Storage	# -	0	to la		0			0			0	-	the second distance of
Grade, %	-	0	-	-	0	-	-	0	-	-	0	-	
Peak Hour Factor	90	90	90	90	90	90	90	90	90	90	90	90	ellen i de la companya
leavy Vehicles, %	0	0	0	0	0	0	0	11	0	0	13	0	
Wymt Flow	0	0	0	0	0	0	0	984	0	0	897	0	이 말 같이 가 다 가 다 가 다.
Major/Minor	finor2		and the	Minort	-	1000	dajort		1	Aajor2			
Conflicting Flow All	1389	1881	449	1433	1881	492	897	0	0	984	0	0	
Stage 1	897	897	-	984	984	10.00	-		THE CASE	101 102		1	en en en en en en en en en
Stage 2	492	984		449	897	-	2	1	- 2			-	
Critical Hdwy	7.5	6.5	6.9	7.5	6.5	6.9	4.1		21 - A.	4.1	1	1112	
Critical Hdwy Stg 1	6.5	5.5	-	6.5	5,5	-	-			-	-	-	
Critical Hdwy Stg 2	6.5	5.5	1	6.5	5.5		bei i	out be		1	-	0.06	
Follow-up Hdwy	3.5	4	3.3	3.5	4	3.3	2.2	-	-	2.2	-		
Pot Cap-1 Maneuver	104	72	563	96	72	528	765		100	710	- 2	-	
Stage 1	305	361	-	270	329	-	-	-		-	-	-	
Stage 2	532	329		564	361					1.10		1	
Platoon blocked, %				2.4.5	- 6540			_	<u>.</u>	8 Q Q	-	-	<ul> <li>Part and human states and set of the</li> </ul>
Nov Cap-1 Maneuver	104	72	563	96	72	528	765	-	-	710			
Nov Cap-2 Maneuver	104	72		96	72	-		-		-	-	-	
Stage 1	305	361		270	329			-					a second second second
Stage 2	532	329		564	361	~			-	-	-	-	
			51 - L				11					100	The second second
Approach	EB	1000		WB	V	10.55	NB	200		SB			The last strategy
ICM Control Delay, s	0	1000	U	0			0			0	10.00		
HCM LOS	A			A									
	1.1	NG BY	- Post	8124	- 1. N			1.5	4 - L AL		81.1		
Minor Lane/Major Mvm	ıt	NBL	NBT	NBR	EBLniV	VBLn1	SBL	SBT	SBR	10.7.1			
Capacity (veh/h)		765					710						
HCM Lane V/C Ratio			۲	÷.		-	-	70	5				
HCM Control Delay (s)		0			0	0	0		12.	2. C. S.			eranning storen gans servi
HCM Lane LOS		А	-		Α	А	А	<b>2</b> 1		÷			and a second
HCM 95th %tile Q(veh)	011.0	0			1.16		0				1 - I (	5 I R. 1	

Intersection	0.28	1		107 3	1.12.30	the second		Alternation and the second	
Int Delay, s/veh	52.8					1.00	Average of the second second second		THE ALL DEPENDENCES IN CALLS AND
Movement	EBL	EBR	NBL	NDT	SBT	SBR			
Lane Configurations	COL		NOL	NBT		DDR			
Traffic Vol, veh/h				1		400	27 Contemport 21-1	a strange and the	
	153	142	131	676			and the state of the second second	Second States of	
Future Vol, veh/h	153		131	676					
Conflicting Peds, #/hr		. 0			· · · · · · · · · · · · · · · · · · ·		ti na tingi na s		Bet Beter Start
Sign Control	Stop		Free	Free					
RT Channelized		1. 1. 1. 1. 1. 1.		None		1.0.0			
Storage Length	300	0	325	-	-				
Veh in Median Storage	Carlot and a second			0		- 1 - E	2.171,Sec. 162-161		-see beward en om
Grade, %	0	-	-	0		-			
Peak Hour Factor	92	92	92	92	92	92			
Heavy Vehicles, %	25	25	25	8	10	25			
Mymt Flow	166	154	142	735	723	118	이 가지 않는지 한다		김 영상은 이 것이 많았는
IninthEner	line				Maint	SU NON			
the second se	Minor2		Major1		Major2	-	18-2 - 1 <u>N</u>		2882 VII
Conflicting Flow All	1434	421	841	0		0		0	
Stage 1	782		1.		이 유민				
Stage 2	652	-			-	1.0			
Critical Hdwy	7.3	7.4	4.6	11.9			<i>\$</i>	A DECKER OF THE	
Critical Hdwy Stg 1	6.3	*	-	-	*	9 <b>2</b>			
Critical Hdwy Stg 2	6.3					1.11			
Follow-up Hdwy	3.75	3.55	2.45	-	-				
Pot Cap-1 Maneuver	~ 101	522	659	-			Contraction of the second		
Stage 1	357					-			
Stage 2	423		10.4	-		-	a S., Yes Bay?	and the second	
Platoon blocked, %				-	_	-			
Nov Cap-1 Maneuver	~ 79	522	659	51 Q.			States Shires 14		
Nov Cap-2 Maneuver	~ 79	-	141	-	-				
Stage 1	280	S	100		81.14	1			
Stage 2	423	-			-			SWITH A POST OF	
Citago 2	ILU	12.0	15.9	3ª S		10.0		U.C.LESCO.	
pproach	EB		NB		SB				
ICM Control Delay, s\$	330.4		1.9		0	10			WALLS STOLEN. THE
ICM LOS	F								
		1.6.3	ан, 1		a and				en ling sinder f
tinor Lane/Major Mvmt		NBL	NBTE	BLn1	EBLn2	SBT	SBR		
apacity (veh/h)		659	-	79	522				
CM Lane V/C Ratio		0.216	-	2.105	0,296		-		
CM Control Delay (s)	1	12		623.3	14.8	Torie!	1 1	154.24	
CM Lane LOS		В		F	В				
ICM 95th %tile Q(veh)	r si s	0.8	13.43		1.2	167 e			100 A 100 A 100 A 100
otes			nutio.			16			
Volume exceeds capa	acity	S Del	ay exce	eds 30	00s 4	Com	utation Not Defined	*: All major volum	e in platoon

Synchro 10 Report Page 2

ntersection	-			M. R.C.	1.2.1	1955	
nt <mark>Delay</mark> , s/veh	1.6						
lovement	EBL	EBR	NBL	NBT	SBT	SBR	
ane Configurations		1	٦	种	1p		
raffic Vol, veh/h	12	153	87	850	861	33	
uture Vol, veh/h	0	153	87	850	861	33	
Conflicting Peds, #/hr		1	0		0	0	
ign Control	Stop	Stop	Free	Free	Free	Free	
T Channelized		None		None	1.	None	
torage Length	~	0	125	-	( <b>.</b>	-	
eh in Median Storage, 1	# 0			0	0		الهاروي و عاده در استوالاستانون التوسي و استوالا ما د و کلو درواردن
Grade, %	0	-	-	0	0	-	
eak Hour Factor	90	90	90	90	90	90	
leavy Vehicles, %	0	1	0	22	26	0	
funt Flow	0	170	97	944	957	37	
lajor/Minor Mi	nor2		lajor1	1	Aajor2	10.5	
Conflicting Flow All		497	994	0		0	
Stage 1				-	1	1.1	
Stage 2				-	1.4		
Critical Howy	10	6.92	4.1	-	-	Sec.	
Critical Hdwy Stg 1			-	-		-	
Critical Hdwy Stg 2							
ollow-up Hdwy		3.31	2.2	*	-	-	
Pot Cap-1 Maneuver	0	521	704		-		
Stage 1	0	-	-	-	-	-	
Stage 2	0	100					the second second second second for the
latoon blocked, %				-	-	-	
Nov Cap-1 Maneuver		521	704		19.00	111.000	
Nov Cap-2 Maneuver	-	-	-	-	-	-	
Stage 1	1.1.4		1112	-	1. 1		and the second se
Stage 2	-	-	-	-	-	-	
the state of the state		1.24	1-4-5	n <sup>483</sup> 0	V8 95	in a	
Approach	EB	1.01	NB	1000	SB	520	
ICM Control Delay, s	15.2	1.10	1	12014	0		
HCM LOS	С		1.00				
Contraction of the second			1.1	t pu			
Minor Lane/Major Mvmt	5.0	NBL	NBT	EBLn1	SBT	SBR	· 같은 것 같은 것 같은 것 같은 것 같은 것 같은 것 같이 것 같이 것
Capacity (veh/h)		704	-		-	-	
ICM Lane V/C Ratio		0.137		0.326	-		
ICM Control Delay (s)		10.9	1	10000		in the second	and the second
CM Lane LOS		B	-		-	-	
ICM 95th %tile Q(veh)	-	0.5	17.				

HCM 6th TWSC Transight Consulting LLC

Synchro 10 Report Page 3

### 4: S Hwy 395 & I-84 Westbound Ramps 10/31/2017

Int Delay, siveh         5.2           Movement         EBL         EBL         EBL         EBR         WBL         WBT         WBR         NBL         NBT         NBR         SBL         SBR           Lane Configurations	0.5
Lane Configurations         I         I         I         I         I         I         I         I         I         I         I         I         I         I         I         I         I         I         I         I         I         I         I         I         I         I         I         I         I         I         I         I         I         I         I         I         I         I         I         I         I         I         I         I         I         I         I         I         I         I         I         I         I         I         I         I         I         I         I         I         I         I         I         I         I         I         I         I         I         I         I         I         I         I         I         I         I         I         I         I         I         I         I         I         I         I         I         I         I         I         I         I         I         I         I         I         I         I         I         I         I         I         I         I         I	
Traffic Vol, veh/h       0       0       0       76       0       534       65       349       0       0       850       109         Future Vol, veh/h       0       0       0       76       0       534       65       349       0       0       850       109         Conflicting Peds, #/nr       0       0       0       0       0       0       0       0       2       0       0       0       2         Stor age Length       -       -       None       -       Free       Free       Free       Free       Free       Free       Free       Free       None       -       -       0       115       -       -       0       -       0       -       0       -       0       -       0       -       0       -       0       -       0       -       0       -       0       -       0       -       0       -       0       -       -       0       -       0       0	
Traffic Vol, veh/h       0       0       0       76       0       534       65       349       0       0       850       109         Future Vol, veh/h       0       0       0       76       0       534       65       349       0       0       850       109         Conflicting Peds, #/nr       0       0       0       0       0       0       2       0       0       0       2         Sign Control       Stop       Stop       Stop       Stop       Stop       Free       None       -       None         Storage Length       -       -       180       -       0       115       -       -       0       -       0       -       0       -       0       -       0       -       0       -       0       -       0       -       0       -       0       -       0       -       0       -       0       -       0       -       0       -       0       -       -       0       -       0       0	
Conflicting Peds, #hr         0         0         0         0         0         2         0         0         0         2           Sign Control         Stop         Free         Free <td></td>	
Sign Control         Stop         Stop         Stop         Stop         Stop         Stop         Stop         Free         Free	
RT Channelized       -       None       -       Free       -       None       -       None         Storage Length       -       -       180       -       0       115       -       -       0         Veh in Median Storage, #       0       -       0       -       0       -       0       -       0       -         Grade, %       -       0       -       0       -       0       -       0       -       0       -       0       -       0       -       0       -       0       -       0       -       0       -       0       -       0       -       0       -       0       -       0       -       0       -       0       -       0       -       0       -       0       -       0       -       0       -       -       0       -       116       38       -       -       0       -       -       0       -       -       0       -       -       0       -       -       0       -       -       0       -       120       -       -       0       -       -       0       0       -	1
RT Channelized       -       None       -       Free       -       None       -       None         Storage Length       -       -       180       -       0       115       -       -       0         Veh in Median Storage, #       0       -       0       -       0       -       0       -       0       -         Grade, %       -       0       -       0       -       0       -       0       -       0       -       0       -       0       -       0       -       0       -       0       -       0       -       0       -       0       -       0       -       0       -       0       -       0       -       0       -       0       -       0       -       0       -       0       -       0       -       -       0       -       116       38       -       0       934       120       -       0       -       -       0       -       -       0       -       -       0       -       -       0       -       120       -       -       0       -       -       0       0       -	
Weh in Median Storage, #       0       -       0       -       0       -       0       -       0       -       0       -       0       -       0       -       0       -       0       -       0       -       0       -       0       -       0       -       0       -       0       -       0       -       0       -       0       -       0       -       0       -       0       -       0       -       0       -       0       -       0       -       0       -       0       -       0       -       0       -       0       -       0       -       0       -       0       -       0       -       -       0       -       -       0       -       -       0       -       -       0       -       -       0       -       -       0       0       0       0       0       0       0       0       0       0       0       0       0       0       0       0       1056       105       105       105       105       105       105       105       105       105       105       105       105	
Grade, %       -       0       -       -       0       -       -       0       -       -       0       -       -       0       -       0       -       0       -       0       -       0       -       0       -       0       -       0       -       0       -       0       -       0       -       0       -       0       -       0       -       0       -       0       -       0       -       0       -       0       -       0       -       0       -       0       -       0       0       1       1       1       1       1       1       1       1       1       1       1       1       1       1       1       1       1       1       1       1       1       1       1       1       1       1       1       1       1       1       1       1       1       1       1       1       1       1       1       1       1       1       1       1       1       1       1       1       1       1       1       1       1       1       1       1       1       1       1<	
Peak Hour Factor         91         91         91         91         91         91         91         91         91         91         91         91         91         91         91         91         91         91         91         91         91         91         91         91         91         91         91         91         91         91         91         91         91         91         91         91         91         91         91         91         91         91         91         91         91         91         91         91         91         91         91         91         91         91         91         91         91         91         91         91         91         91         91         91         91         91         91         91         91         91         91         91         91         91         91         91         91         91         91         91         91         91         91         91         91         91         91         91         91         91         91         91         91         91         91         91         91         91         91         91	1.01
Heavy Vehicles, %       0       0       0       0       0       14       7       25       0       0       16       38         Mvmt Flow       0       0       0       84       0       587       71       384       0       0       934       120         Major/Minor       Minor1       Major1       Major2       1056       0       -       -       0       0         Conflicting Flow All       1520       1582       -       1056       0       -       -       0       0         Stage 1       526       526       -       -       -       -       -       0         Stage 2       994       1056       -       -       -       -       -       -         Critical Hdwy       6.4       6.5       -       4.17       -       -       -       -       -       -       -       -       -       -       -       -       -       -       -       -       -       -       -       -       -       -       -       -       -       -       -       -       -       -       -       -       -       -       - <th< td=""><td></td></th<>	
Momt Flow         0         0         0         84         0         587         71         384         0         0         934         120           Major/Minor         Minor1         Major1         Major2         Major2         Major3         Major2           Conflicting Flow All         1520         1582         -         1056         0         -         -         0           Stage 1         526         526         -         -         -         -         -         0           Stage 2         994         1056         -         -         -         -         -         -         -         -         -         -         -         -         -         -         -         -         -         -         -         -         -         -         -         -         -         -         -         -         -         -         -         -         -         -         -         -         -         -         -         -         -         -         -         -         -         -         -         -         -         -         -         -         -         -         -         -         <	
Momt Flow         0         0         0         84         0         587         71         384         0         0         934         120           Major/Minor         Minor1         Major1         Major2         Major2         Major3         Major2           Conflicting Flow All         1520         1582         -         1056         0         -         -         0           Stage 1         526         526         -         -         -         -         -         0           Stage 2         994         1056         -         -         -         -         -         -         -         -         -         -         -         -         -         -         -         -         -         -         -         -         -         -         -         -         -         -         -         -         -         -         -         -         -         -         -         -         -         -         -         -         -         -         -         -         -         -         -         -         -         -         -         -         -         -         -         -         <	
Conflicting Flow All       1520       1582       -       1056       0       -       -       0         Stage 1       526       526       -       -       -       -       -       -       0         Stage 2       994       1056       -       -       -       -       -       -       -         Critical Hdwy       6.4       6.5       -       4.17       -       -       -       -       -         Critical Hdwy Stg 1       5.4       5.5       -       -       -       -       -       -         Critical Hdwy Stg 2       5.4       5.5       -       -       -       -       -       -         Critical Hdwy Stg 2       5.4       5.5       -       -       -       -       -       -         Critical Hdwy Stg 2       5.4       5.5       -       -       -       -       -       -       -         Collow-up Hdwy       3.5       4       - 2.263       -       -       -       -       -       -       -       -       -       -       -       -       -       -       -       -       -       -       -       - </td <td>21/2</td>	21/2
Stage 2       994       1056       -       -       -       -       -       -       -       -       -       -       -       -       -       -       -       -       -       -       -       -       -       -       -       -       -       -       -       -       -       -       -       -       -       -       -       -       -       -       -       -       -       -       -       -       -       -       -       -       -       -       -       -       -       -       -       -       -       -       -       -       -       -       -       -       -       -       -       -       -       -       -       -       -       -       -       -       -       -       -       -       -       -       -       -       -       -       -       -       -       -       -       -       -       -       -       -       -       -       -       -       -       -       -       -       -       -       -       -       -       -       -       -       -       -       - <t< th=""><th></th></t<>	
Stage 1       526       526       -       -       -       -       -       -       -       -       -       -       -       -       -       -       -       -       -       -       -       -       -       -       -       -       -       -       -       -       -       -       -       -       -       -       -       -       -       -       -       -       -       -       -       -       -       -       -       -       -       -       -       -       -       -       -       -       -       -       -       -       -       -       -       -       -       -       -       -       -       -       -       -       -       -       -       -       -       -       -       -       -       -       -       -       -       -       -       -       -       -       -       -       -       -       -       -       -       -       -       -       -       -       -       -       -       -       -       -       -       -       -       -       -       -       - <th< td=""><td></td></th<>	
Stage 2       994       1056       -       -       -       -       -       -       -       -       -       -       -       -       -       -       -       -       -       -       -       -       -       -       -       -       -       -       -       -       -       -       -       -       -       -       -       -       -       -       -       -       -       -       -       -       -       -       -       -       -       -       -       -       -       -       -       -       -       -       -       -       -       -       -       -       -       -       -       -       -       -       -       -       -       -       -       -       -       -       -       -       -       -       -       -       -       -       -       -       -       -       -       -       -       -       -       -       -       -       -       -       -       -       -       -       -       -       -       -       -       -       -       -       -       -       - <t< td=""><td></td></t<>	
Critical Hdwy       6.4       6.5       -       4.17       -       -       -       -       -       -       -       -       -       -       -       -       -       -       -       -       -       -       -       -       -       -       -       -       -       -       -       -       -       -       -       -       -       -       -       -       -       -       -       -       -       -       -       -       -       -       -       -       -       -       -       -       -       -       -       -       -       -       -       -       -       -       -       -       -       -       -       -       -       -       -       -       -       -       -       -       -       -       -       -       -       -       -       -       -       -       -       -       -       -       -       -       -       -       -       -       -       -       -       -       -       -       -       -       -       -       -       -       -       -       -       -       -	1000
Critical Hdwy Stg 1       5.4       5.5       -       -       -       -       -       -       -       -       -       -       -       -       -       -       -       -       -       -       -       -       -       -       -       -       -       -       -       -       -       -       -       -       -       -       -       -       -       -       -       -       -       -       -       -       -       -       -       -       -       -       -       -       -       -       -       -       -       -       -       -       -       -       -       -       -       -       -       -       -       -       -       -       -       -       -       -       -       -       -       -       -       -       -       -       -       -       -       -       -       -       -       -       -       -       -       -       -       -       -       -       -       -       -       -       -       -       -       -       -       -       -       -       -       -       - <td>22</td>	22
Critical Hdwy Stg 2         5.4         5.5         -         -         -         -         -         -         -         -         -         -         -         -         -         -         -         -         -         -         -         -         -         -         -         -         -         -         -         -         -         -         -         -         -         -         -         -         -         -         -         -         -         -         -         -         -         -         -         -         -         -         -         -         -         -         -         -         -         -         -         -         -         -         -         -         -         -         -         -         -         -         -         -         -         -         -         -         -         -         -         -         -         -         -         -         -         -         -         -         -         -         -         -         -         -         -         -         -         -         -         -         -         -         -	
Follow-up Hdwy         3.5         4         - 2.263         -         -         -         -         -         -         -         -         -         -         -         -         -         -         -         -         -         -         -         -         -         -         -         -         -         -         -         -         -         -         -         -         -         -         -         -         -         -         -         -         -         -         -         -         -         -         -         -         -         -         -         -         -         -         -         -         -         -         -         -         -         -         -         -         -         -         -         -         -         -         -         -         -         -         -         -         -         -         -         -         -         -         -         -         -         -         -         -         -         -         -         -         -         -         -         -         -         -         -         -         -         -	
Pot Cap-1 Maneuver         132         110         0         641         -         0         0         -         -           Stage 1         597         532         0         -         -         0         0         -         -           Stage 2         361         305         0         -         -         0         0         -         -	
Stage 1         597         532         0         -         0         0         -         -           Stage 2         361         305         0         -         -         0         0         -         -	1
Stage 2 361 305 0 0 0	
Nov Cap-1 Maneuver 117 0 - 641	5.5
Nov Cap-2 Maneuver 117 0	
Stage 1 531 0	
Stage 2 361 0	
warach WB NB SB	

HCM Control Delay, s 89.8 1.8 0 **HCM LOS** F Minor Lane/Major Mvmt NBTWBLn1WBLn2 NBL SBT SBR Capacity (veh/h) 117 641 5 -\* . HCM Lane V/C Ratio 0.111 - 0.714 -. .

HCM Control Delay (s) 11.3 89.8 0 4 5 HCM Lane LOS В -F A ¥ . HCM 95th %tile Q(veh) 0.4 3.9 . . ÷

Intersection	
int Delay, s/veh	450.7

11														
Movement	EBL	EBT	EBR	WBL	WBT	WBR	NBL	NBT	NBR	SBL	SBT	SBR		2-16-1
Lane Configurations		4						1	1	٦	4			
Traffic Vol, veh/h	109	0	65			2	- 4	316	98	545	316	0	2.50	- 2. PC
Future Vol, veh/h	109	0	65	0	0	0	0	316	98	545	316	0		
Conflicting Peds, #/hr	0	0	0	0		1	Q	0	0	. 0	. 0	0.		- 10 3
Sign Control	Stop	Stop	Stop	Stop	Stop	Stop	Free	Free	Free	Free	Free	Free		
RT Channelized		100	None			None	П.Ч.);		None			None	1. (F. 1997)	
Storage Length		14		-	•	9	1.	÷	125	420		1.00		
Veh in Median Storage,	# +	0	min's		16979			0		- 14	0	- 1.		
Grade, %		0	-	-	0	<del>-</del> -	-	0	_	-	0	-		
Peak Hour Factor	85	85	85	85	85	85	85	85	85	85	85	85	1.0.1199.375	
Heavy Vehicles, %	47	50	0	0	0	0	0	2	17	21	3	0		-
Mymt Flow	128	0	76	0	0	0	0	372	115	641	372	0	125.28.2	A.I., 5
	1000	1.64				1.192.1								

Major/Minor	Minor2	-			Ma	ort		-	Aajor2		1.000			36.
Conflicting Flow All	2084	2141	372				0	0	487	0	0			
Stage 1	1654	1654		11.21		26			1	1.1.00	104	1000		5 X)1
Stage 2	430	487	-			-	-	4		-	1/20			
Critical Holwy	6.87	7	6.2		0.2	194	*	2. 8	4.31		200 1		200	P 16
Critical Hdwy Stg 1	5.87	6	-				-	-	-	-				
Critical Holwy Stg 2	5.87	6				1.00			-				1.1.1	
Follow-up Hdwy	3.923	4.45	3.3			-		~	2.389	-	14			
ot Cap-1 Maneuver	~ 44	36	678			0	10,000		984	11 14 14	0	1	a _ 0 -	
Stage 1	134	121	-			0	-	-	-	-	0			
Stage 2	570	478	11 (#211 - 51).			0				-	0	in the		1.7
latoon blocked, %								-		-				
Mov Cap-1 Maneuver		0	678			The A			984		10 m			20
Mov Cap-2 Maneuver		0				20	-	-	-	-	1944 - C			
Stage 1	~ 47	0	1. N. C. C.				28.1		14	10.04	14. 11	1218	1.17	1
Stage 2	570	0	-			-	-	-	-	-	-			
		1.00										ref is	11/24	
Approach	EB	البائه	1919 24		- 3 - 53	NB			SB	1024	- <u>1</u>			
ICM Control Delay. \$	3705.4		1.2.2		10- 10- I	0	-		9.6	Trois -			- 111	
HCM LOS	F													
		8 E V			1. 1998 - 1998 - 1998 - 1998 - 1998 - 1998 - 1998 - 1998 - 1998 - 1998 - 1998 - 1998 - 1998 - 1998 - 1998 - 1998 - 1998 - 1998 - 1998 - 1998 - 1998 - 1998 - 1998 - 1998 - 1998 - 1998 - 1998 - 1998 - 1998 - 1998 - 1998 - 1998 -		i de la composición d	متبط	a witte		31 i b	1	Zilet,	
Minor Lane/Major Mvn	nt	NBT	NBR EBLn1	SBL	SBT				1-107		11.0	1000		
Capacity (veh/h)		1	- 24	984	0.184	- 13	. 124	100		-	in white	12.00	19-31-54	1
HCM Lane V/C Ratio			- 8.529	0.652	3									
HCM Control Delay (s	)		\$ 3705.4	15.2		- 191	2415	1	1.1	100	8 F	J2 1 5		
HCM Lane LOS		-	- F	С							-			
HCM 95th %tile Q(veh	)	1.4	- 25.6	5	1	17.5	2010			226.2		. F 18	H	
Notes		- Maria	and the second								-		1.	1.100
· Volume exceeds ca	pacity	S De	lay exceeds 3	00s	+: Comput	ation I	Not Defin	hed	* All n	naior vol	ume in pl	atoon		

HCM 6th TWSC Transight Consulting LLC Synchro 10 Report Page 5

EQ.	1 21mX	andii A	n sier		10.12	1122	102.0	2 112 E	2 H.V.	100	1.55%	State of the state
0												
EBL	EBT	EBR	WBL	WBT	WBR	NBL	NBT	NBR	SBL	SBT	SBR	Server in all strates
a	4			4	_	-	412			412		
0	0	0	0	0	0	0	886	0	0	807	0	and and a starting
0	0	0	0	0	0	0	886	0	0	807	0	
0	0	0	0	0	0	0	0	0	0	0	0	
Stop	Stop	Stop	Stop	Stop	Stop	Free	Free	Free	Free	Free	Free	
		None		1	None			None	1	1922	None	
-			-		-	0-		-				
# -	0			0			0			0		
-	0	-	-	0	-	-	0	-	-	0	-	
90	90	90	90	90	90	90	90	90	90	90	90	
0	0	0	0	0	0	0	11	0	0	13	0	
	0	0	0	0	0	0	11 984	0	0	13 897	0	
0				-	-	-			-			
0		0		-	0	-		0	0			
0 0 linor2		0	0	-	0	0		0	-			
0	0	0	0 Jinor1	0	0	0 Najor1	984	0	0 lajor2	897	Q	
0 0 linor2 1389	0	0 <u>N</u> 449	0 //inor1 1433	0	0 A 492	0 Najor1	984	0	0 1ajor2 984	897	0	
0 0 linor2 1389 897	0 1881 897	0 	0 /inor1 1433 984	0 1881 984	0 	0 Aajor1 897	984	0 	0 1ajor2 984	897	0	
0 0 1389 897 492	0 1881 897 984	0 449 -	0 4inor1 1433 984 449	0 1881 984 897	0 A 492	0 <u>Aajor1</u> 897	984	0 	0 1ajor2 984	897	0	
0 0 1389 897 492 7.5	0 1881 897 984 6.5	0 449 - 6.9	0 1433 984 449 7.5	0 1881 984 897 6.5	0 492 6.9	0 Aajor1 897 4.1	984 0 - -	0 • •	0 4ajor2 984 - - 4.1	897 0 - -	0	
0 0 1389 897 492 7.5 6.5	0 1881 897 984 6.5 5.5	0 449 - - 6.9	0 <u>Ainor1</u> 1433 984 449 7.5 6.5	0 1881 984 897 6.5 5.5	0 492 6.9	0 Aajor1 897 4.1	984	0	0 1ajor2 984 	897 0 - -	0	
0 0 1389 897 492 7.5 6.5 6.5	0 1881 897 984 6.5 5.5 5.5	0 449 - 6.9	0 Alinor1 1433 984 449 7.5 6.5 6.5	0 1881 984 897 6.5 5.5 5.5	0 492 6.9	0 Aajor1 897 4.1	984	0	0 1ajor2 984 	897 0 - - -	0	
0 0 1389 897 492 7.5 6.5 6.5 3.5	0 1881 897 984 6.5 5.5 5.5 5.5 4	0 449 - 6.9 - 3.3	0 4inor1 1433 984 449 7.5 6.5 6.5 3.5	0 1881 984 897 6.5 5.5 5.5 5.5 4	0 492 6.9 	0 <u>Asjor1</u> 897 - - - - - - - - - - - - -	984	0	0 1ajor2 984 - 4.1 - 2.2	897 0 - - -	0	
0 0 1389 897 492 7.5 6.5 6.5 3.5 104	0 1881 897 984 6.5 5.5 5.5 5.5 4 72	0 449 - 6.9 - 3.3 563	0 1433 984 449 7.5 6.5 6.5 3.5 96	0 1881 984 897 6.5 5.5 5.5 5.5 4 72	0 <u>N</u> 492 - 6.9 - 3.3 528	0 <u>Asjor1</u> 897 - - - - - - - - - - - - -	984	0	0 1ajor2 984 - 4.1 - 2.2	897	0	
	EBL 0 0 Stop - # -	EBL         EBT           0         0           0         0           0         0           0         0           0         0           0         0           0         0           0         0           0         0           0         0           -         -           -         -           #         0           -         0	EBL         EBT         EBR           0         0         0           0         0         0           0         0         0           0         0         0           0         0         0           0         0         0           0         0         0           10         0         0           10         0         0           1         -         None           1         -         0           1         0         -	EBL         EBT         EBR         WBL           0         0         0         0           0         0         0         0           0         0         0         0           0         0         0         0           0         0         0         0           0         0         0         0           0         0         0         0           1         -         None         -           -         -         -         -           #         0         -         -           0         -         -         -	EBL         EBT         EBR         WBL         WBT           0         0         0         0         0           0         0         0         0         0           0         0         0         0         0           0         0         0         0         0           0         0         0         0         0           0         0         0         0         0           0         0         0         0         0           -         None         -         -           -         -         -         0         -           #         0         -         -         0           -         0         -         -         0	EBL         EBT         EBR         WBL         WBT         WBR           0         0         0         0         0         0           0         0         0         0         0         0         0           0         0         0         0         0         0         0         0           0         0         0         0         0         0         0         0           Stop         Stop         Stop         Stop         Stop         Stop         Stop           -         -         None         -         -         None         -         -           -         0         -         -         0         -         -         -	EBL         EBR         WBL         WBT         WBR         NBL           0         0         0         0         0         0         0           0         0         0         0         0         0         0         0           0         0         0         0         0         0         0         0         0           0         0         0         0         0         0         0         0         0           0         0         0         0         0         0         0         0         0           Stop         Stop         Stop         Stop         Stop         Stop         Free           -         -         -         -         -         None         -         -           #         0         -         -         0         -         -         -         -           -         0         -         -         0         -         -         -         -         -	EBL         EBT         EBR         WBL         WBT         WBR         NBL         NBT           0         0         0         0         0         0         0         886           0         0         0         0         0         0         886           0         0         0         0         0         0         886           0         0         0         0         0         0         886           0         0         0         0         0         0         0         886           0         0         0         0         0         0         0         886           0         0         0         0         0         0         0         0           Stop         Stop         Stop         Stop         Stop         Stop         Free         Free           -         -         -         -         -         -         -         -         -           -         -         -         -         -         -         -         -         -           -         0         -         0         -         0	EBL         EBR         WBL         WBT         WBR         NBL         NBT         NBR           0         0         0         0         0         0         886         0           0         0         0         0         0         0         886         0           0         0         0         0         0         0         0         886         0           0         0         0         0         0         0         0         0         0         0           Stop         Stop         Stop         Stop         Stop         Stop         Free         Free         Free           -         -         None         -         -         None         -         -         None           -         -         0         -         0         -         0         -         -         None           -         -         -         0         -         -         0         -         -         None	EBL         EBT         EBR         WBL         WBT         WBR         NBL         NBT         NBR         SBL           0         0         0         0         0         0         0         0         0         0         0         0         0         0         0         0         0         0         0         0         0         0         0         0         0         0         0         0         0         0         0         0         0         0         0         0         0         0         0         0         0         0         0         0         0         0         0         0         0         0         0         0         0         0         0         0         0         0         0         0         0         0         0         0         0         0         0         0         0         0         0         0         0         0         0         0         0         0         0         0         0         0         0         0         0         0         0         0         0         0         0         0         0         0         0	EBL       EBT       EBR       WBL       WBT       WBR       NBL       NBT       NBR       SBL       SBT         0       0       0       0       0       0       0       886       0       0       807         0       0       0       0       0       0       886       0       0       807         0       0       0       0       0       0       886       0       0       807         0       0       0       0       0       0       0       886       0       0       807         0       0       0       0       0       0       0       0       886       0       0       807         0       0       0       0       0       0       0       0       0       0       0       0       0       0       0       0       0       0       0       0       0       0       0       0       0       0       0       0       0       0       0       0       0       0       0       0       0       0       0       0       0       0       0       0       0 <td>EBL         EBR         WBL         WBT         WBR         NBL         NBT         NBR         SBL         SBT         SBR           0         0         0         0         0         0         0         0         0         0         0         0         0         0         0         0         886         0         0         807         0           0         0         0         0         0         0         0         886         0         0         807         0           0         0         0         0         0         0         0         886         0         0         807         0           0         0         0         0         0         0         0         0         0         0         0         0         0         0         0         0         0         0         0         0         0         0         0         0         0         0         0         0         0         0         0         0         0         0         0         0         0         0         0         0         0         0         0         0         0</td>	EBL         EBR         WBL         WBT         WBR         NBL         NBT         NBR         SBL         SBT         SBR           0         0         0         0         0         0         0         0         0         0         0         0         0         0         0         0         886         0         0         807         0           0         0         0         0         0         0         0         886         0         0         807         0           0         0         0         0         0         0         0         886         0         0         807         0           0         0         0         0         0         0         0         0         0         0         0         0         0         0         0         0         0         0         0         0         0         0         0         0         0         0         0         0         0         0         0         0         0         0         0         0         0         0         0         0         0         0         0         0         0

a nato off brooting, 70															
Mov Cap-1 Maneuver	104	72	563	96	72	528	765	to the		710	-	20 2 2	S	33.64	
Mov Cap-2 Maneuver	104	72	÷.	96	72	-	-		-		-				
Stage 1	305	361	1	270	329		1.0	10	1	1 S. 10		1962	S. TAT	1 . A	
Stage 2	532	329	÷.	564	361	-	-	÷.		-		-	_		
Entres and the first					118 21	56 146		it - S		Sec. 2			263		
Approach	EB	1211		WB			NB	No.		SB	8 ag	at - 233			
HCM Control Delay, s	0	1.1.1		0			0	1.5.2.2		0	1	2 L S.		1.4	
HCM LOS	Α			Α											
And the Real Property lies a	and a second second	1 1 1 1 1 m	-	the second se											1 1 1 1

	- U.S. Constantin							1. S.	
Minor Lane/Major Mvmt	NBL	NBT	NBR E	BLn1WE	3Ln1	SBL	SBT	SBR	and see land Mile
Capacity (veh/h)	765			*	-	710	1 (P		的时候,他们的时候, 1997年———————————————————————————————————
HCM Lane V/C Ratio	-	-	-	-	-	-	~	4.1	
HCM Control Delay (s)	0	-	2.14	0	0	0	*	Sec.	
HCM Lane LOS	A	-		Α	Α	A	-	2	
HCM 95th %tile Q(veh)	0		- T			0		-	

ntersection	1000 -			1.0	-		12		100	2.2	1	
nt Delay, s/veh	1328.5											
Novement	EBL	EBT	EBR	WBL	WBT	WBR	NBL	NBT	NBR	SBL	SBT	SBR
Lane Configurations	5	P		1	ħ		٦	朴		٦	<b>A</b> 1>	
Traffic Vol, veh/h	155	24	140	204	24	161	130	570	168	192	505	110
Future Vol, veh/h	155	24	140	204	24	161	130	570	168	192	505	110
Conflicting Peds, #/hr	0	0	0	0	0	0	0	0	0	0	0	0
Sign Control	Stop	Stop	Stop	Stop	Stop	Stop	Free	Free	Free	Free	Free	Free
RT Channelized		2.6.5	None		120	None		=10.14	None		1	None
Storage Length	300	-	-	200	-		325	-		0		
Veh in Median Storag	ie, # 🖄	NE()	e si Que		0		-	0	1.14	1	0	
Grade, %	-	0	-	-	0	-	-	0	-	-	0	-
Peak Hour Factor	92	92	92	92	92	92	92	92	92	92	92	92
Heavy Vehicles, %	25	0	25	0	0	0	25	8	0	0	10	25
Mvmt Flow	168	26	152	222	26	175	141	620	183	209	549	120
										-		
Major/Minor	Minor2	1 - E.		linor1	-	1	Aajor1	- 21-22-	1.1	Asjor2		
Conflicting Flow All	1632	2112	335	1700	2081	402	669	0	0	803	0	0
Stage 1	1027	1027	m-lie	994	994		1112			-	-	
Stage 2	605	1085		706	1087	~		14	- 2		-	
Critical Hdwy	8	6.5	7.4	7.5	6.5	6.9	4.6			4.1		100
Critical Hdwy Stg 1	7	5.5	-	6.5	5.5	-	-		-		-	-
Critical Hdwy Stg 2	7	5.5		6.5	5.5			-				
Follow-up Hdwy	3.75	4	3.55	3.5	4	3.3	2.45		-	2.2	-	12
Pot Cap-1 Maneuver	~ 53	52	598	~61	54	604	778			830		
Stage 1	212	314		267	326	-	-	50	4	-		-
Stage 2	399	295		397	295	08 O 🙀				-		
Platoon blocked, %	_							-	-		-	
Mov Cap-1 Maneuver	r ~ 10	32	598	~ 11	33	604	778			830		1.
Mov Cap-2 Maneuver	r ~ 10	32	-	~ 11	33		-		4	-	-	
- Stage 1	174	235		~219	267			-	•			199.
Stage 2	209	242		~ 197	221		-	-			-	-
					Sec.		$f_{f}(z)$	e de la	13.7	e, inte		
Approach	EB		1	WB	24	100	NB		1	SB	1911	
HCM Control Delay, \$	3893.8		SZ	1936.5	12125	- Chira	1.6		-	2.6		
HCM LOS	F			F			1.0			Are W		
	2.00	ш°., А	100			200	11.16				127	- States
Minor Lane/Major Mv	mt	NBL	NBT	NPR	CRI n1	EBLn2V	AL a 1V	Ce IQU	SBL	SBT	COD	
Capacity (veh/h)	nit	778	NDT	NOR		167	11	186	830	501	SBR	
HCM Lane V/C Ratio		0.182			16.848							
HCM Control Delay (s		10.7	1105.0		7860.6	and the second se	the second se	the state of the second	10.8		-	
HCM Lane LOS	-	B	4		F	144.03 F	9200 F	141.5 F	B		100	
HCM 95th %tile Q(vel	h)	0.7			-	8.9	29.2	9.7	B	-		
	ay .	84			22.0	0.3	20.2	9.1	-			
Notes	1.00	2	2 A 1	127	n de		Ser.			III. Ib.a		n i n

-: Volume exceeds capacity \$: Delay exceeds 300s +: Computation Not Defined \*: All major volume in platoon

HCM 6th TWSC Transight Consulting LLC

# 3: S Hwy 395 & Pilot LI RIRO Dwy 10/31/2017

0/31	/2017	7

int Delay, s/veh	1.8															
Movement	EBL	EBT	EBR	WBL	WBT	WBR	NBL	NBT	NBR	SBL	SBT	SBR		生まし		
Lane Configurations			1			1	ň	4ħ		1	41					_
Traffic Vol, veh/h	0	0	155	0	0	20	85	848	15	0	812	37		-948	- Alerth	
Future Vol, veh/h	0	0	155	0	0	20	85	848	15	0	812	37				
Conflicting Peds, #/hr	1.4	Q.			· 4	. 0		0	· 0	ibri 🖗					× 1	
Sign Control	Stop	Stop	Stop	Stop	Stop	Stop	Free	Free	Free	Free	Free	Free				
RT Channelized			None		Gen of	None		20.0	None	1-21		None	283			F
Storage Length		-	0	-	-	0	125		-	-						
Veh in Median Storage,	# -	0			0		1554	0	-	114	0	664 ÷	152	19 10	Contract.	
Grade, %	-	0	-	-	0	-	-	0	-	-	0	-				
Peak Hour Factor	90	90	90	90	90	90	90	90	90	90	90	90	1- 60	1994		
Heavy Vehicles, %	0	0	1	0	0	0	0	22	0	0	26	0				
Mymt Flow	0	0	172	0	0	22	94	942	17	0	902	41	1 S. I.Y.		12.5	

Major/Minor I	Minor2		10.2	Minor1		8° 3	Major1		N	lajor2					in the second	
Conflicting Flow All	-	-	472		-	480	943	0	0		×.	0				
Stage 1	4.51		1. 8				illi (s		TEIRE		1048			1211	111	
Stage 2	-		-	-	-	-	-	-	-	÷.	-					
Critical Hdwy	5.5		6.92	50.2		6.9	4.1			11 4			100 - 10		37 36	
Critical Hdwy Stg 1	-	-	4	-	÷	×	10	-		-	-					
Critical Hdwy Stg 2	SING	n ne		1.10		1.16	1	12.00	2425	-	1.00	*	an 1 - 20		122	
Follow-up Hdwy	-	÷	3.31		-	3.3	22		-	-	14	-				
Pot Cap-1 Maneuver	0	0	541	0	0	537	736	1.1		0	200	10.22	7.2.2.2			
Stage 1	0	0	-	0	0	-		-	-	0	-	-				
Stage 2	0	0	1.10	0	0	20.34	1.11.2	1100		0	- 3	. 81				
Platoon blocked, %								2	14		14	-				
Mov Cap-1 Maneuver			541	+	1.12	537	736	e .			1.0	- 35				
Mov Cap-2 Maneuver	774	-	-	-		-	-	-	-	-	16 <b>-</b>	-	54 54			
Stage 1		-					111	11.85		1.18	1128.5					
Stage 2	-	-	-	-	-	-	-	-	-	1	1.					
			1195	921		2.24							1.18			
Approach	EB		1221	WB	2.0	125	NB	a an M		SB						
HCM Control Delay, s	14.7			12			1			0		675	1.1.1.1.1.		dati B	
HCM LOS	В			В												
	10	1.1	11.0	1.5	16.58	as po	110	1911						2016		Ϊġ
Minor Lane/Major Mvm	But	NBL	NBT	NBR	EBLn1V	VBLn1	SBT	SBR	10	1	11.11	17			1.24	
Capacity (veh/h)	1.16	736			541	537		1		2013	1			1.8	1005	
HCM Lane V/C Ratio		0.128	-	_	0.318	0.041	-		_		_					
HCM Control Delay (s)	100.0	10.6	1.00	2.	14.7	12		in the i	l a P	SASTO	dist.	3.1		t ive	<142.8	
HCM Lane LOS		В	-	-	В	В	-	1.4								1
HCM 95th %tile Q(veh)		0.4		(1) ¥	1.4	0.1		1.14		10.00	ar <sup>w</sup> 22,	1912	Contract.	19 <sub>55</sub> (1)		

Synchro 10 Report Page 3

## 4: S Hwy 395 & I-84 Westbound Ramps 10

0/3	31/2	201	7
-----	------	-----	---

ntersection	- Juw	0.14	10. X		1.2		1	1000	- 74			-	and the second s	
nt Delay, s/veh	5.3													
lovement	EBL	EBT	EBR	WBL	WBT	WBR	NBL	NBT	NBR	SBL	SBT	SBR	TREE	1.2.2
ane Configurations					र्व	7	3	<b>†</b>			1	7		
Traffic Vol, veh/h	0	0	0	75	0	570	65	378	0	0	837	130	E STATIS	
uture Vol, veh/h	0	0	0	75	0	570	65	378	0	0	837	130		
Conflicting Peds, #/hr		8					2			1	0.00	2	- 4	$\mathcal{D}_{i_1}^{(i_1)} \widetilde{\mathcal{H}}_{I_1}^{(i_2)}(\theta(\theta))$
Sign Control	Stop	Stop	Stop	Stop	Stop	Stop	Free	Free	Free	Free	Free	Free		
RT Channelized	1		None			Free		-	None		111	None	2,24738	
Storage Length			14	180	1	0	115		-	-	-	0	10.22	
/eh in Median Storage,	# -	0	16.4	<b>INTE</b>	0		1	0	100 F		0	-	2010	SA DALES
Grade, %	-	0	-	-	0	-	-	0	-	-	0	-		
Peak Hour Factor	91	91	91	91	91	91	91	91	91	91	91	91		
leavy Vehicles, %	0	0	0	0	0	14	7	25	0	0	16	38		
Vivmt Flow	0	0	0	82	0	626	71	415	0	Ő	920	143	Acres 25	group to
dajor/Minor	15		1	linor1		1	lajor1	2-23	1	lajor2	312	1.53	-	1
Conflicting Flow All				1549	1622		1065	0	2	-	-	0		
Stage 1	1.52	Section 1	10	557	557				1.00			1.18		
Stage 2				992	1065	-		-			4			
Critical Hdwy	1.00			6.4	6.5		4.17	1.14			1000	21.44	122	
Critical Howy Stg 1	-			5.4	5.5	-	-	-	-	-		-		
Critical Hdwy Stg 2	165	1.54	1100	5.4	5.5		-	2.8			S	A NET	1. S. F.	
Follow-up Hdwy				3.5	4		2.263	-	-	-	-	045		1
Pot Cap-1 Maneuver	100	19-9-Q	25	127	104	0	636		0	0		100	10. H C C	
Stage 1				578	515	0		-	0	0		-	19 - 19 - 19	
Stage 2			A COLORED BY	362	302	0	1	. *	0	0			132.51	
Platoon blocked, %								-			-	-		
Mov Cap-1 Maneuver				113	0	Dict:	636		11112		10. 4		1.5.70	
Nov Cap-2 Maneuver				113	0	-	-	-	-	-	-			
Stage 1	11.1	1.10	No.	513	0	•	-			1		i ar	a deboile	and set of the set
Stage 2				362	0	-					-	200		
net de la constante	8.2.2	1.00		dit i		2 JA 11	- 1.5	55	- Barris		100	5.0	1	
Approach	3 5.3	ar de la	10.5	WB			NB	d len		SB		desire	3 10 120	Non-Cort
ICM Control Delay, s	100			95			1.7			0	Desire a			-
HCM LOS				F			1.4							
		1.1	ik is		1-1-2	1.1			12		<b>B</b> LC ST			- 11 - 12 - 13 - 14 - 14 - 14 - 14 - 14 - 14 - 14
Minor Lane/Major Mvmt		NBL	NBTY	VBLn1V	WBLn2	SBT	SBR		- redu		-	deter 1		
Capacity (veh/h)	-	636		113	-	-	14			100	U		-	
HCM Lane V/C Ratio		0.112	-	0.729	14	-	-							
HCM Control Delay (s)	- 22	11.4		95	0	1.1	10.72							
HCM Lane LOS		В	-	F	A		44					No. of the		
HCM 95th %tile Q(veh)	1.00	0.4		4	11 24		4		L.C	a t	3			0.000

# 5: S Hwy 395 & I-84 Eastbound Ramps 10/31/2017

Intercontent	A CONTRACT OF A DATE
Int Delay, s/veh	736.8

Movement	EBL	EBT	EBR	WBL	WBT	WBR	NBL	NBT	NBR	SBL	SBT	SBR	
Lane Configurations		4						1	1	7	+		
Traffic Vol, veh/h	124	0	65	0	0	0	0	319	100	589	323	0	A STREET OF LINE
Future Vol, veh/h	124	0	65	0	0	0	0	319	100	589	323	0	
Conflicting Peds, #/hr	0	0	0	0	0	0	0	0	0	0	0	0	12.2
Sign Control	Stop	Stop	Stop	Stop	Stop	Stop	Free	Free	Free	Free	Free	Free	
RT Channelized			None		1.1.22	None		1.00	None	1.54		None	5 - 49 C - 5 - 24 G
Storage Length	14	•	-		1. 1.	4	2	-	125	420	-	-	
Veh in Median Storage,	# -	0			16979	-		0	28.4	1.	0	-	
Grade, %	-	0	-	-	0	-		0	-	-	0	-	
Peak Hour Factor	85	85	85	85	85	85	85	85	85	85	85	85	No. of Street,
Heavy Vehicles, %	47	50	0	0	0	0	0	2	17	21	3	0	2
Wymt Flow	146	0	76	0	0	0	0	375	118	693	380	0	A SLUT I SUNT

Major/Minor	Minor2	A 190	ICM/TES		Maj	or1		N	fajor2	3.44	allow with a	
Conflicting Flow All	2200	2259	380		_		0	0	493	0	0	
Stage 1	1766	1766		a		-	11-42		1.00		Tok In	State State
Stage 2	434	493				-		-		-	20	
Critical Hdwy	6.87	7	6.2				-	Ciri-	4.31	1.1	. Def	1 C. Martines and
Critical Hdwy Stg 1	5.87	6				-		*		-	÷	
Critical Hdwy Stg 2	5.87	6				-		10 4	1.4	L	III NE CONSTRU	
Follow-up Hdwy	3.923	4.45	3.3			-	367	- 3	2.389	-	-	
Pot Cap-1 Maneuver	~ 36	30	671			0	1.401	-	979		0	
Stage 1	~ 116	105	-			0				-	0	
Stage 2	568	475				0			1.194.0		0	
Platoon blocked, %								-				
Mov Cap-1 Maneuver	- 11	0	671			1.	1.1.4	-	979		- 10 M	
Mov Cap-2 Maneuver	~ 11	0					-	:::		-	( <b>-</b> )	
Stage 1	~ 34	0	1996년 1997년			19800	1844	- ÷				19. Sec. 19.
Stage 2	568	0	-			*	-		-	. ×		
		ç tatiş	10 M 1 1 1 1	( de	5243		fare.	Sec. 1	Mil 1	1.55 (1.6)	and shift in	85.7. 26
Approach	EB		A Lo only	1		NB			SB	101		
HCM Control Delay, \$	5872.9		TRUE ST	12.3		0	252		11	St. III		
HCM LOS	F											
	1154			1992		198	10 C ()	d Sir		1933 (F	1.1.3.1.5.5.	
Minor Lane/Major Mvm	ıt	NBT	NBR EBLn1	SBL	SBT	in sum	din su se		200	1000		Water In
Capacity (veh/h)	64 C.	0,00	- 17	979	Sec.	30.8	( u e			124.84		847886 - 0,9-33
HCM Lane V/C Ratio			- 13.08	0,708								and a second second second
HCM Control Delay (s)	N <sup>T</sup>		\$ 5872.9	17.1		1960	2378	1.22		STE WA	235-13	
HCM Lane LOS			- F	С							A CONTRACTOR OF	
HCM 95th %tile Q(veh	)	184/	- 28.6	6.2	18 X 19	223	1.172		3.25	a de la	SCALE IN	an as the s
Notes	2.3817			Contrary.	e ser ar	SAL				1 1022		AT I STATE
~: Volume exceeds cap	vioan	S' Del	ay exceeds 3	)0s 4	Computa	tion N	lot Defin	hed	*- All m	aior volu	ime in platool	n
Territine exceeds eat	percently.	. DOI	aj enecció d		- southere		of Loom	NOU .	20,000,000	ajor voit	in platool	

Pergenalis	Ell (Mast Logs 58	H Estilizand Pamps	7/8 5	at Logs 1 H	Easthcome Par	Acen Ingo		STants	a Citing 20	5	9	i diam'n 1 ag	a Stay 36
MPUTS	a second and a second	100											
Lane Contiguation			1			- 11					1		
	1.000	5	Terri	-									
Entry Lant(S) Configuration	10x		UK				1.FRI				LIR		
phote: Thes assumes 4 logs.)	Case: 1		Case	1			Casser:	1			Case	1	
RT Appents configuration		Nove #		1	Note			1	None			Ī	None
(Maller: This is in addition to the early investal)		Casar 1			Case:	1	1		Care:	1			Caser 1
Numiner of conflicting size inness Number of conflicting exit tares for typeos tares (if oserd)	8			<u>.</u>				1				8	
Vehiculus Vehange	Uprilli Lorb	1 027 8 020	RD Aur ALUS	E. (tankin)	I (956	R: (Mater)	CD (#7113))	L 6478	T (m8)	IR (ndn)	LD Kerticalum	E. (1/17807)	Terity Rev
Filener (wethold)	and many the		En lin hours.	E LOWER	D (() - 20	to Perati	Co Contrall	IL Red b	292	10	en the second	EL INV BRADI	207 0
TE HW	47	50 6	and the second		and the second	10	Same - W	-	2	11 12	Contractor and	29	3 6
Plat	0.55 2.65	4.85 1985	6.85	Card II	1.000	245	10.05	220	025	3.45	400	0.85	625 . 03
Perfection Valuence (country log)							-						
	10. 1 Sec. 1		The Maria								In the second		
	and the second second		The summer of a								1000		
Campionia			1										
Turne personal, T (b)	6.25		1										
PCE far HW	3		1										
			1				1				1		
Clefinuit Valuem			1				1						
Earrer solution assignments													
Cape & ET, TR (blas to right lane)													
No Victomer im latt lance, night lancer	0.47		@.47%				@ 407				0.47	1055	
Case or 8, 17R (bes to left lane)													
15 volume is left lane, right lane	1500000 K		1. A 1	8.47			6.55	01 477			453	0.47	
Constiti ETRL R (blass to right taxes)													
Ni voluster in Self Izera, right Izere.	0,47		0.47	8.93		1	6 47	100			247	0.52	
Creacity redrife	0.0		1										
Case 1, 5 confi lane													
Calibration parameters			I										
A Entrecepto	1379 54 1079 64		10000	(179.04									
B (nuefficient)	si conecta a conecta		0.0006236					1372.84 5-00-4038			0.0010738		
Canto 2: 2 anoth Taman							1.00						
Cultration perameters	1		1								1		
A Enteroioti persintens	154263 541255		Contraction of the local division of the loc	the state of the s				_			-	_	
B (coefficient)	-0-0094015 0 66094275		10005212	VIDENTE			1044.43	1413-56			- 1340 KD 0 00402H3		
RT bycass, 1 could lower (accounted some as Case 1 placer)													
Calibration partectolars: A (observer)	The second s		and the second second				-				-		
B (coofficient)	1375.84		1079.84				\$379.54 \$1014038				0.079-64 \$ 0010038		
PI typess, 7 cmf mess (processed opin inne, Cone 2 alarter)													
California, 2 california passimilar agint table, California 2 adarea) California pasameters			1				Ell						
A (wercept)	110/030		CHARMONT.				HOMMON				and the second second		
B (coefficient)	0-000647R		2-0606272				9418-56				1479.56		
										2	and and a second second		
SUMMARY													
Entry lane uplame (vehilt)	N6A 198	MA	NKA	ø	PRIA.		NA	511	NA		Hell.	1073	NA
Entry lane rapacity (vehib)	MA 267	PIKA	MISA	748	0004	1	NA	400	NA		NEA	1284	NA
x (v/c ratio)	N/A 0.74	PB5A	NKA	0.00	PRO.		NA	. 111	NKA		INIA	0.00	NA
Lone control delay (shelt)	N/A 48 9	<b>NIA</b>	MGA.	48	PAPA.		NIA	105.3	NVA.		MA	25.4	NA
Lang LOF	NKA E	PAGA	2010	A	Mark.		N/A	1	N/A		NA	D	NA
Approach control delay (JAwith)	48.0		0.0				105.1				75.4		
Approach LOS	E		NA				F				D		
Intersection control delay (siveh)	50.8												
knorsection LOS	F										1		
(Sith percentile group (who	M/A 5.3	NYA	NIA	60	MAA		N/A	17.4	N/A.		AMA	13.5	N/A

Parameter	EBICK	entlant 1.5	Eastbound	Same	1 WE S	and Longin 6-04	Faultenne		prosects	Militia	(D:Leg)		T	91.00	m Legi	
					-									-	-	
events																
Lane Configuration													1			
Entry Lans(s) Configuration	£79K	٠			107A	-			\$19H				LTR	-	5	
(Nittle This outcourses 4 linger.)	Case	1			Coom	1			Casses:	1			Cosa			
R7 byguns configuration			None			1	Nere.				Nore				Nore	
(Note: This is in addition to the entry tane(s)			Cote	. 1			Case	1	1		Case	1.6			Canac	3
Number of conflicting circ lanes		1			1				1	T						
Number of conflicting exit lenes for typess lene (if ever)																
Vahicsfor Volumes	UNRU	1.015	1 6(2)	8(63)	01-405	L del)	Tada	Rada	U 8705	1033	Tota	RIM	10 (+150)	L Cr305	Toris	Rot2
Film centrità		287.52	4.50	34.6			4		A LANDAR		272.04	14:64		534.38	228.36	0.00
19.100	1	47	30		10.0		7040		1 115	41	2	17	A COLOR	21	3	10.8
PHE	0.65	0.95	445	\$15	-646	5.55	4.85	5.85	8.85	445	6.85	0.65	0.05	6.45	8185	1.55
Pedestrian Volumes (crossing leg)																
e.p.	0				0				1.10	¢						
Constants																
Terms period, T ((b))	625															
PCE for HV	12															
Default Values																
E anne underne aussignationet					1											
Case # LT, TR (bias to right lane)																
% Volume in left lane, right lane	B.427	4.50			<b>@</b> .417				9.47	ada -			0.47	250.		
Case Sr E, ETR (tees to self lane)																
*6 volume to left lane, right lens	6165510	40.477			453	0.47			#53	40.477			9.53	8.47		
Caow & LTR, R (bizs to optit lane)		-				-										
% volume in left lune, right lane	@L417	0.52			(D),4477	650			8.47	#39			01.47	6.53		
Capacity models																
Cape 1. 1 cont lane																- 11
Caldradian parameters													-			
A (intersupt)	1379.64					1379-54				107234				COMMENTS OF	-	
E (coefficient)	0.0640258	3.06 10258			0.0510276	24290238			0.0018236	STREET			6-3018234	00810236		
Case 2.2 confl laters																
Calibration parameters		Sec. 19.														
A (edentopit)	T349 #32					3478.56				101256			CSAS. AD			
B (confliction)	0.000/213	5 0059473			0.0009272	51009478			\$10001213	\$1005478			01006213	CODENCTR.		
Rff bygass, I could have (assumed some as Case 1 alway)																
Calibration pursonners	No. of Concession, Name								December 1				in the second			
A (ntercept)	1329.84				1378.64				1575.84				1379.34			
8 (conflicted)	10.0014236				0.0010236				ACCIVITE 1				0.00110258			
RT hyperss, 2 candi tamas (assument right have, Corae 2 alarwe)																
Califications percenteders																11
A (kdescept)	1479.56				1412.55				1419.56				1419.56			
R (confisient)	0.0006475			- 1	S-OBORATE.				0.0508428				8.0008478			
ST DIMARY				_												
Entry lane volume (whith)	PBPA	273	NEP.		NIA	8	Stark.		anto -	200	MIA.		NIA		NEA	
Enery lane capacity (veh/h)	PEA	324	100		PROV.	734	(10)		NIA	423	INKA		MEA	1194		
x (viemilie)	JNKA.	0.64	1997.		MMA.	0.00	PANA		ABA	8 65	Digital.		MIA	0.75	NEA	
Laste control deliny (s/web)	PMA.	54 2	PRIM		POP.	4.9	MON		REAL	26 1	MA		AMA	15.3	MIA	
Lanv LOS	RMA.	F	ALC: NO		1000	A	N/A		NKA	D	NG/A.		N/A	С	NKA	
Approach control delay (s/wih)	542				6.0				26.1				15.3			
Approach LOS	F				PERA				D				С			
elersection control delay (siveh)	24.7			I												
ntersection LOS	C			I												
5th percentile queue (vels)	AVA.	75	A		match.	00	AMA		M66A	45	- BACA		NKA	7.6	March.	

# Existing Conditions with 210% Growth Weekday PM Peak Hour

5: S Hwy	395 8	i I-84	Eastbound	Ramps
			,	11/13/2017

	*		$\mathbf{r}$	-	-		1	1	1	- <b>\</b>	Ŧ	-
Movement	EBL	EBT	EBR	WBL	WBT	WBR	NBL	NBT	NBR	SBL	SBT	SB
Lane Configurations		4						1	7	۲	Ŷ	
Traffic Volume (vph)	83	2	15	0	0	0	0	91	6	219	94	
Future Volume (vph)	83	2	15	0	0	0	0	91	6	219	94	(
deal Flow (vphpl)	1900	1900	1900	1900	1900	1900	1900	1900	1900	1900	1900	1900
Total Lost time (s)		4.5			- HOULDCAN	A D D D D D		4.5	4.5	4.5	4.5	
ane Util, Factor	12.1	1.00	1000			1.1		1.00	1.00	1.00	1.00	12,21
Frpb, ped/bikes		1.00						1.00	1.00	1.00	1.00	
Flpb, ped/bikes	141.55	1.00				S		1.00	1.00	1.00	1.00	
Fil		0.98						1.00	0.85	1.00	1.00	
Fit Protected	1.1.1.1	0.96	1000	1. 1.				1.00	1.00	0.95	1.00	1220
Satd. Flow (prot)		1277						1863	1380	1492	1845	
Fit Permitted	= 3 <sup>14</sup>	0.96	11500	1.11	ing a state	121-23	2.00	1.00	1.00	0.37	1.00	12
Satd. Flow (perm)		1277			The second second			1863	1380	579	1845	
Peak-hour factor, PHF	0.85	0,85	0.85	0.85	0.85	0.85	0.85	0.85	0.85	0.85	0.85	0.8
Growth Factor (vph)	210%	210%	210%	210%	210%	210%	210%	210%	210%	210%	210%	2109
Adj. Flow (vph)	205	5	37	0	0	0	0	225	15	541	232	2107
RTOR Reduction (vph)	0	7	0	0	0	0	0	0	12	0	0	(
Lane Group Flow (vph)	0	240	0	0	Ő	Ő	0	225	3	541	232	(
Confl. Bikes (#/hr)	and the second second							220	3	011	2.96	
Heavy Vehicles (%)	47%	50%	0%	0%	0%	0%	0%	2%	17%	21%	3%	09
Tum Type	Perm	NA						NA	Perm		NA	07
Protected Phases	- WEEK	4	10.515	1.2		0200-		2	Feili	pm+pt	6	-
Permitted Phases	4				ينغيون والأنار			4	2	6	U	
Actuated Green, G (s)	- 11 - 1 - 1 - 1 - 1 - 1 - 1 - 1 - 1 -	17.8				21-1-0		14.2	14.2	40.2	40.2	
Effective Green, g (s)		17.8				10000	-	14.2	14.2	40.2	40.2	100
Actuated g/C Ratio		0.27	96	110.01		41, 104		0.21	0.21	0.60	0.60	1
Clearance Time (s)		4.5						4.5	4.5	4.5	4.5	
Vehicle Extension (s)		3.0	10	12.50	ار بدر ب	6. A.		3.0	3.0	3.0	3.0	
ane Grp Cap (vph)		339						394	292	640	1107	
Is Ratio Prot	1000	000		10.271		10000	-	0.12	232	c0.27	0.13	
//s Ratio Perm		0.19		1.1				V. 12	0.00	c0.24	0.13	-
//c Ratio	100	0.71		100	1.5-1	101-00		0.57	0.00	0.85	0.21	
Uniform Delay, d1		22.2						23.7	20.9	9.4	6.1	
Progression Factor	ر الحمر الحمر ال	1.00		1000	10.0	11 1922		1.00	1.00	1.00	1.00	13-34
incremental Delay, d2		6.6						2.0	0.0	10.0	0.1	
Delay (s)	10.1	28.8	1.1	2.000			- The T	25.7	20.9	19.4	6.2	
Level of Service		C						C	20.9 C	B	A	1.1
Approach Delay (s)		28.8		S. 1973	0.0		1.5	25.4	U	D	15.4	III C
Approach LOS		С			A			C			B	
Intersection Summary	1.633	NY VE I		ni in	E UNE	A Stat	in feld	19 per	2100		- 1.5	
HCM 2000 Control Delay			19.9	Н	CM 2000	Level of S	Service		B			
HCM 2000 Volume to Capacity	ratio		0.85						5	-	1.1	1
Actuated Cycle Length (s)			67.0	S	um of lost	time (s)			13.5			1
ntersection Capacity Utilization	n		58.6%			of Service			B	5 1921	-	15,51
Analysis Period (min)			15		and the second second		and the second second					

HCM Signalized Intersection Capacity Analysis Transight Consulting LLC

# Mitigated UGB Build-Out Weekday PM Peak Hour

2: S Hwy 395 & Stanfield Avenue 11/14/2017

16	_هر		-	-			- <b>S</b>	1
Long Cours	501	FOT	15.071	MOT	A (P)	MINT	001	OPT
Lane Group	EBL	EBT	WBL	WBT	NBL	NBT	SBL	SBT
Lane Group Flow (vph)	168	178	222	201	141	803	209	669
v/c Ratio	0.57	0.64	0.62	0.63	0.44	0.76	0.59	0.66
Control Delay	30.5	21.2	30.6	18.7	15.1	27.9	17.5	24.9
Queue Delay	0.0	0.0	0.0	0.0	0.0	0.0	0.0	0.0
Total Delay	30.5	21.2	30.6	18.7	15.1	27.9	17.5	24.9
Queue Length 50th (ft)	61	12	81	12	32	165	48	133
Queue Length 95th (ft)	145	84	181	85	79	307	109	242
Internal Link Dist (ft)	PRINT,	626	Street.	348	11 23	819	1940	242
Tum Bay Length (ft)	300		200		325			
Base Capacity (vph)	358	435	435	505	384	1614	481	1619
Starvation Cap Reductn	0	0	0	0	0	0	0	0
Spillback Cap Reductn	0	0	0	0	0	0	0	0
Storage Cap Reductn	0	0	0	0	0	0	0	0
Reduced v/c Ratio	0.47	0.41	0.51	0.40	0.37	0.50	0.43	0.41
Intersection Summary			17 S. T	Alaita		ALC: N	24.8	i unit

Synchro 10 Report Page 1 Mitigated UGB Build-Out Weekday PM Peak Hour

EBL 155 155	EBT	EBR	WBL	WBT	LUDD.		1. 4 PT 100				
155 155				1101	WER	NBL	NBT	NBR	SBL	SBT	SBR
155			*	14		ň	朴		h	<b>†</b> ₽	
	47.	140	204	24	161	130	570	168	192	505	110
4750	24	140	204	24	161	130	570	168	192	505	110
1/30	1750	1750	1750	1750	1750	1750	1750	1750	1750	1750	1750
						and the second s					
1.00	1.00	1.0			A COLUMN TWO IS NOT						
		1.0			T., 10.			1.00	and the second se		
and the second se									and the second se		al soll
and the second second		- Inter			1.000			nen-	and the second se		
			the second s	the second s		the second s		0.1123	and the second s		
		TH SW			1- T 10			Call of the			-
		-									
		0.92	the second se		0.92			0.02		successive division in which the real division in which the real division is not the real division in the real din the real din the rea	0.92
											120
					and the second se						120
100		Q	~~~	40	U	141	110	U	209	001	0
25%	nor	25%	0%	ጠዋሬ	0.9/	250%	00/	0.04	0%	100/	25%
		2370			0/0	_		070			2070
		ALC: NOTE: N		A REAL PROPERTY AND INCOME.					_		
	4			Q	Contraction of the		Z.	Concerna de la		D	
	6.7	P		0.0			07.0	11		070	0. Sec. 1
			and the second s								-
		100			Street P			518 L			
											-
					1.1	and the second second		1200			
		1.754			1.1.1.1						
	0.03			0.03			c0.26			0.23	
				Street,			1.00	the second			
	and a state of the				-						
		ii - 14 - 5			8.55			10.00			
C			С			B		1781	B		
	С	1.11	100	С		10 S <sup>40</sup> S	С	18 a.,		С	
x post	V. Kint		da Andri		1						
Well-Selfer			H	CM 2000	Level of	Service	12.27	С	1. 11.	See 18	
icity ratio											
N. SIL		78.5						18.0		1.00	
ation		72.5%	IC	U Level o	of Service	9		С			
3210 D.Y	the state	15	1000	N, INIT	1.918	L. Parts	172.6	174 18	19167	and the	
	1750 4.5 1.00 1.00 1.00 0.95 1330 0.43 609 0.92 168 0 168 0 168 25% pm+pt 7 4 22.7 22.7 0.29 4.5 3.0 300 0.10 0.07 0.56 22.9 1.00 2.4 25.3 C	4.5       4.5         1.00       1.00         1.00       1.00         1.00       1.00         1.00       1.00         1.00       0.37         0.95       1.00         1.330       1257         0.43       1.00         609       1257         0.92       0.92         168       26         0       1.34         168       24         25%       0%         pm+pt       NA         7       4         4       22.7         9.2       0.12         4.5       4.5         3.0       3.0         300       147         0.10       0.03         0.07       0.56       0.30         22.9       31.7         1.00       1.00       2.4         1.1       25.3       32.8         C       C       29.2          C	4.5       4.5         1.00       1.00         1.00       1.00         1.00       1.00         1.00       1.00         1.00       0.37         0.95       1.00         1.330       1257         0.43       1.00         609       1257         0.92       0.92       0.92         168       26       152         0       134       0         168       26       152         0       134       0         168       44       0         25%       0%       25% $pm*pt$ NA       7         7       4       4         22.7       9.2       2.2         0.29       0.12       4.5         4.5       4.5       3.0         3.0       3.0       3.0         300       147       0.10         0.10       0.03       0.07         0.56       0.30       22.9         24       1.1       25.3         25.3       32.8       C         C       C       29.2	4.5       4.5       4.5         1.00       1.00       1.00         1.00       1.00       1.00         1.00       1.00       1.00         1.00       1.00       1.00         1.00       0.37       1.00         0.95       1.00       0.95         1.330       1257       1662         0.43       1.00       0.47         609       1257       814         0.92       0.92       0.92         168       26       152       222         0       134       0       0         168       26       152       222         0       134       0       0         168       44       0       222         0       134       0       0         168       26       152       222         0       134       0       0         168       26       0.29       0.27         7       4       3       3.0         3.0       3.0       3.0       3.0         3.0       3.0       3.0       3.0         3.0       3.0       3.0 <td>4.5       4.5       4.5       4.5         1.00       1.00       1.00       1.00         1.00       1.00       1.00       1.00         1.00       0.037       1.00       0.37         0.95       1.00       0.95       1.00         1.00       0.37       1.00       0.37         0.95       1.00       0.95       1.00         1.330       1257       1.662       1521         0.43       1.00       0.47       1.00         609       1257       814       1521         0.92       0.92       0.92       0.92         168       26       152       222         0       1.34       0       0         168       44       0       222         0       1.34       0       0         25%       0%       2%       0%         pm+pt       NA       pm+pt       NA         7       4       3       8         4       8       22.7       9.2       21.5         20.9       0.12       0.27       0.11         4.5       4.5       4.5       4.5</td> <td>4.5       4.5       4.5       4.5         1.00       1.00       1.00       1.00         1.00       1.00       1.00       1.00         1.00       1.00       1.00       1.00         1.00       1.00       1.00       1.00         1.00       0.37       1.00       0.37         0.95       1.00       0.95       1.00         1330       1257       1662       1521         0.43       1.00       0.47       1.00         609       1257       814       1521         0.92       0.92       0.92       0.92       0.92         168       26       152       222       26       175         0       134       0       0       156       0         168       44       0       222       45       0         25%       0%       2%       0%       0%       0%         pm+pt       NA       pm+pt       NA       7       4       3       8         22.7       9.2       21.5       8.6       0.27       0.11       4.5       4.5       4.5       3.0       3.0       3.0       3.0</td> <td>4.5       4.5       4.5       4.5       4.5         1.00       1.00       1.00       1.00       1.00         1.00       1.00       1.00       1.00       1.00         1.00       1.00       1.00       1.00       1.00         1.00       0.37       1.00       0.37       1.00         0.95       1.00       0.95       1.00       0.95         1.330       1257       1662       1521       1.330         0.43       1.00       0.47       1.00       0.29         609       1257       814       1521       407         0.92       0.92       0.92       0.92       0.92       0.92         168       26       152       222       26       175       141         0       134       0       0       156       0       0         168       44       0       222       45       0       141         25%       0%       0%       0%       0%       25%         pm+pt       NA       pm+pt       NA       pm+pt         7       4       3       8       5         4       8<td>4.5       4.5       4.5       4.5       4.5       4.5         1.00       1.00       1.00       1.00       1.00       1.00       1.00         1.00       1.00       1.00       1.00       1.00       1.00       1.00         1.00       1.00       1.00       1.00       1.00       1.00       1.00         1.00       0.37       1.00       0.87       1.00       0.97         0.95       1.00       0.95       1.00       0.95       1.00         1.30       1.257       1662       1521       1.330       3025         0.43       1.00       0.47       1.00       0.29       1.00         609       1257       814       1521       407       3025         0.92       0.92       0.92       0.92       0.92       0.92       0.92         168       26       152       222       26       175       141       620         0       1.34       0       0       156       0       0       25         168       44       0       222       45       0       141       778         25%       0%       0%       0</td><td>4.5       4.5       4.5       4.5       4.5       4.5         1.00       1.00       1.00       1.00       1.00       1.00       1.00         1.00       1.00       1.00       1.00       1.00       1.00       1.00         1.00       1.00       1.00       1.00       1.00       1.00       1.00         1.00       0.87       1.00       0.87       1.00       0.95       1.00       0.95         0.95       1.00       0.95       1.00       0.95       1.00       0.95       1.00         1330       1257       1662       1521       1330       3025       0.92       0.92       0.92       0.92       0.92       0.92       0.92       0.92       0.92       0.92       0.92       0.92       0.92       0.92       0.92       0.92       0.92       0.92       0.92       0.92       0.92       0.92       0.92       0.92       0.92       0.92       0.92       0.92       0.92       0.92       0.92       0.92       0.92       0.92       0.92       0.92       0.92       0.92       0.92       0.92       0.92       0.92       0.92       0.92       0.92       0.92       0.92<!--</td--><td>4.5       4.5       4.5       4.5       4.5       4.5       4.5         1.00       1.00       1.00       1.00       1.00       0.95       1.00         1.00       1.00       1.00       1.00       1.00       1.00       1.00       1.00         1.00       1.00       1.00       1.00       1.00       1.00       1.00       1.00         1.00       0.037       1.00       0.37       1.00       0.97       1.00         0.95       1.00       0.95       1.00       0.95       1.00       0.95         1.01       0.01       0.01       0.01       0.01       0.02       0.02         0.43       1.00       0.47       1.00       0.29       0.92       0.92       0.92       0.92       0.92       0.92       0.92       0.92       0.92       0.92       0.92       0.92       0.92       0.92       0.92       0.92       0.92       0.92       0.92       0.92       0.92       0.92       0.92       0.92       0.92       0.92       0.92       0.92       0.92       0.92       0.92       0.92       0.92       0.92       0.92       0.92       0.92       0.92       0.92<td>4.5       4.5       4.5       4.5       4.5       4.5       4.5       4.5         1.00       1.00       1.00       1.00       1.00       1.00       0.95       1.00       0.95         1.00       1.00       1.00       1.00       1.00       1.00       1.00       1.00       1.00       1.00       1.00       1.00       1.00       1.00       1.00       1.00       1.00       1.00       1.00       1.00       1.00       1.00       1.00       1.00       1.00       1.00       1.00       1.00       1.00       1.00       1.00       0.97       1.00       0.97       1.00       0.97       1.00       0.97       1.00       0.97       1.00       0.97       1.00       0.97       1.00       0.97       1.00       0.97       1.00       0.97       1.00       0.97       1.00       0.97       1.00       0.97       1.00       0.97       1.00       0.97       1.00       0.97       1.00       0.97       1.00       0.97       1.00       0.97       1.00       0.97       1.00       0.92       1.00       0.92       0.92       0.92       0.92       0.92       0.92       0.92       0.92       0.92       0.92</td></td></td></td>	4.5       4.5       4.5       4.5         1.00       1.00       1.00       1.00         1.00       1.00       1.00       1.00         1.00       0.037       1.00       0.37         0.95       1.00       0.95       1.00         1.00       0.37       1.00       0.37         0.95       1.00       0.95       1.00         1.330       1257       1.662       1521         0.43       1.00       0.47       1.00         609       1257       814       1521         0.92       0.92       0.92       0.92         168       26       152       222         0       1.34       0       0         168       44       0       222         0       1.34       0       0         25%       0%       2%       0%         pm+pt       NA       pm+pt       NA         7       4       3       8         4       8       22.7       9.2       21.5         20.9       0.12       0.27       0.11         4.5       4.5       4.5       4.5	4.5       4.5       4.5       4.5         1.00       1.00       1.00       1.00         1.00       1.00       1.00       1.00         1.00       1.00       1.00       1.00         1.00       1.00       1.00       1.00         1.00       0.37       1.00       0.37         0.95       1.00       0.95       1.00         1330       1257       1662       1521         0.43       1.00       0.47       1.00         609       1257       814       1521         0.92       0.92       0.92       0.92       0.92         168       26       152       222       26       175         0       134       0       0       156       0         168       44       0       222       45       0         25%       0%       2%       0%       0%       0%         pm+pt       NA       pm+pt       NA       7       4       3       8         22.7       9.2       21.5       8.6       0.27       0.11       4.5       4.5       4.5       3.0       3.0       3.0       3.0	4.5       4.5       4.5       4.5       4.5         1.00       1.00       1.00       1.00       1.00         1.00       1.00       1.00       1.00       1.00         1.00       1.00       1.00       1.00       1.00         1.00       0.37       1.00       0.37       1.00         0.95       1.00       0.95       1.00       0.95         1.330       1257       1662       1521       1.330         0.43       1.00       0.47       1.00       0.29         609       1257       814       1521       407         0.92       0.92       0.92       0.92       0.92       0.92         168       26       152       222       26       175       141         0       134       0       0       156       0       0         168       44       0       222       45       0       141         25%       0%       0%       0%       0%       25%         pm+pt       NA       pm+pt       NA       pm+pt         7       4       3       8       5         4       8 <td>4.5       4.5       4.5       4.5       4.5       4.5         1.00       1.00       1.00       1.00       1.00       1.00       1.00         1.00       1.00       1.00       1.00       1.00       1.00       1.00         1.00       1.00       1.00       1.00       1.00       1.00       1.00         1.00       0.37       1.00       0.87       1.00       0.97         0.95       1.00       0.95       1.00       0.95       1.00         1.30       1.257       1662       1521       1.330       3025         0.43       1.00       0.47       1.00       0.29       1.00         609       1257       814       1521       407       3025         0.92       0.92       0.92       0.92       0.92       0.92       0.92         168       26       152       222       26       175       141       620         0       1.34       0       0       156       0       0       25         168       44       0       222       45       0       141       778         25%       0%       0%       0</td> <td>4.5       4.5       4.5       4.5       4.5       4.5         1.00       1.00       1.00       1.00       1.00       1.00       1.00         1.00       1.00       1.00       1.00       1.00       1.00       1.00         1.00       1.00       1.00       1.00       1.00       1.00       1.00         1.00       0.87       1.00       0.87       1.00       0.95       1.00       0.95         0.95       1.00       0.95       1.00       0.95       1.00       0.95       1.00         1330       1257       1662       1521       1330       3025       0.92       0.92       0.92       0.92       0.92       0.92       0.92       0.92       0.92       0.92       0.92       0.92       0.92       0.92       0.92       0.92       0.92       0.92       0.92       0.92       0.92       0.92       0.92       0.92       0.92       0.92       0.92       0.92       0.92       0.92       0.92       0.92       0.92       0.92       0.92       0.92       0.92       0.92       0.92       0.92       0.92       0.92       0.92       0.92       0.92       0.92       0.92<!--</td--><td>4.5       4.5       4.5       4.5       4.5       4.5       4.5         1.00       1.00       1.00       1.00       1.00       0.95       1.00         1.00       1.00       1.00       1.00       1.00       1.00       1.00       1.00         1.00       1.00       1.00       1.00       1.00       1.00       1.00       1.00         1.00       0.037       1.00       0.37       1.00       0.97       1.00         0.95       1.00       0.95       1.00       0.95       1.00       0.95         1.01       0.01       0.01       0.01       0.01       0.02       0.02         0.43       1.00       0.47       1.00       0.29       0.92       0.92       0.92       0.92       0.92       0.92       0.92       0.92       0.92       0.92       0.92       0.92       0.92       0.92       0.92       0.92       0.92       0.92       0.92       0.92       0.92       0.92       0.92       0.92       0.92       0.92       0.92       0.92       0.92       0.92       0.92       0.92       0.92       0.92       0.92       0.92       0.92       0.92       0.92<td>4.5       4.5       4.5       4.5       4.5       4.5       4.5       4.5         1.00       1.00       1.00       1.00       1.00       1.00       0.95       1.00       0.95         1.00       1.00       1.00       1.00       1.00       1.00       1.00       1.00       1.00       1.00       1.00       1.00       1.00       1.00       1.00       1.00       1.00       1.00       1.00       1.00       1.00       1.00       1.00       1.00       1.00       1.00       1.00       1.00       1.00       1.00       1.00       0.97       1.00       0.97       1.00       0.97       1.00       0.97       1.00       0.97       1.00       0.97       1.00       0.97       1.00       0.97       1.00       0.97       1.00       0.97       1.00       0.97       1.00       0.97       1.00       0.97       1.00       0.97       1.00       0.97       1.00       0.97       1.00       0.97       1.00       0.97       1.00       0.97       1.00       0.97       1.00       0.92       1.00       0.92       0.92       0.92       0.92       0.92       0.92       0.92       0.92       0.92       0.92</td></td></td>	4.5       4.5       4.5       4.5       4.5       4.5         1.00       1.00       1.00       1.00       1.00       1.00       1.00         1.00       1.00       1.00       1.00       1.00       1.00       1.00         1.00       1.00       1.00       1.00       1.00       1.00       1.00         1.00       0.37       1.00       0.87       1.00       0.97         0.95       1.00       0.95       1.00       0.95       1.00         1.30       1.257       1662       1521       1.330       3025         0.43       1.00       0.47       1.00       0.29       1.00         609       1257       814       1521       407       3025         0.92       0.92       0.92       0.92       0.92       0.92       0.92         168       26       152       222       26       175       141       620         0       1.34       0       0       156       0       0       25         168       44       0       222       45       0       141       778         25%       0%       0%       0	4.5       4.5       4.5       4.5       4.5       4.5         1.00       1.00       1.00       1.00       1.00       1.00       1.00         1.00       1.00       1.00       1.00       1.00       1.00       1.00         1.00       1.00       1.00       1.00       1.00       1.00       1.00         1.00       0.87       1.00       0.87       1.00       0.95       1.00       0.95         0.95       1.00       0.95       1.00       0.95       1.00       0.95       1.00         1330       1257       1662       1521       1330       3025       0.92       0.92       0.92       0.92       0.92       0.92       0.92       0.92       0.92       0.92       0.92       0.92       0.92       0.92       0.92       0.92       0.92       0.92       0.92       0.92       0.92       0.92       0.92       0.92       0.92       0.92       0.92       0.92       0.92       0.92       0.92       0.92       0.92       0.92       0.92       0.92       0.92       0.92       0.92       0.92       0.92       0.92       0.92       0.92       0.92       0.92       0.92 </td <td>4.5       4.5       4.5       4.5       4.5       4.5       4.5         1.00       1.00       1.00       1.00       1.00       0.95       1.00         1.00       1.00       1.00       1.00       1.00       1.00       1.00       1.00         1.00       1.00       1.00       1.00       1.00       1.00       1.00       1.00         1.00       0.037       1.00       0.37       1.00       0.97       1.00         0.95       1.00       0.95       1.00       0.95       1.00       0.95         1.01       0.01       0.01       0.01       0.01       0.02       0.02         0.43       1.00       0.47       1.00       0.29       0.92       0.92       0.92       0.92       0.92       0.92       0.92       0.92       0.92       0.92       0.92       0.92       0.92       0.92       0.92       0.92       0.92       0.92       0.92       0.92       0.92       0.92       0.92       0.92       0.92       0.92       0.92       0.92       0.92       0.92       0.92       0.92       0.92       0.92       0.92       0.92       0.92       0.92       0.92<td>4.5       4.5       4.5       4.5       4.5       4.5       4.5       4.5         1.00       1.00       1.00       1.00       1.00       1.00       0.95       1.00       0.95         1.00       1.00       1.00       1.00       1.00       1.00       1.00       1.00       1.00       1.00       1.00       1.00       1.00       1.00       1.00       1.00       1.00       1.00       1.00       1.00       1.00       1.00       1.00       1.00       1.00       1.00       1.00       1.00       1.00       1.00       1.00       0.97       1.00       0.97       1.00       0.97       1.00       0.97       1.00       0.97       1.00       0.97       1.00       0.97       1.00       0.97       1.00       0.97       1.00       0.97       1.00       0.97       1.00       0.97       1.00       0.97       1.00       0.97       1.00       0.97       1.00       0.97       1.00       0.97       1.00       0.97       1.00       0.97       1.00       0.97       1.00       0.92       1.00       0.92       0.92       0.92       0.92       0.92       0.92       0.92       0.92       0.92       0.92</td></td>	4.5       4.5       4.5       4.5       4.5       4.5       4.5         1.00       1.00       1.00       1.00       1.00       0.95       1.00         1.00       1.00       1.00       1.00       1.00       1.00       1.00       1.00         1.00       1.00       1.00       1.00       1.00       1.00       1.00       1.00         1.00       0.037       1.00       0.37       1.00       0.97       1.00         0.95       1.00       0.95       1.00       0.95       1.00       0.95         1.01       0.01       0.01       0.01       0.01       0.02       0.02         0.43       1.00       0.47       1.00       0.29       0.92       0.92       0.92       0.92       0.92       0.92       0.92       0.92       0.92       0.92       0.92       0.92       0.92       0.92       0.92       0.92       0.92       0.92       0.92       0.92       0.92       0.92       0.92       0.92       0.92       0.92       0.92       0.92       0.92       0.92       0.92       0.92       0.92       0.92       0.92       0.92       0.92       0.92       0.92 <td>4.5       4.5       4.5       4.5       4.5       4.5       4.5       4.5         1.00       1.00       1.00       1.00       1.00       1.00       0.95       1.00       0.95         1.00       1.00       1.00       1.00       1.00       1.00       1.00       1.00       1.00       1.00       1.00       1.00       1.00       1.00       1.00       1.00       1.00       1.00       1.00       1.00       1.00       1.00       1.00       1.00       1.00       1.00       1.00       1.00       1.00       1.00       1.00       0.97       1.00       0.97       1.00       0.97       1.00       0.97       1.00       0.97       1.00       0.97       1.00       0.97       1.00       0.97       1.00       0.97       1.00       0.97       1.00       0.97       1.00       0.97       1.00       0.97       1.00       0.97       1.00       0.97       1.00       0.97       1.00       0.97       1.00       0.97       1.00       0.97       1.00       0.97       1.00       0.92       1.00       0.92       0.92       0.92       0.92       0.92       0.92       0.92       0.92       0.92       0.92</td>	4.5       4.5       4.5       4.5       4.5       4.5       4.5       4.5         1.00       1.00       1.00       1.00       1.00       1.00       0.95       1.00       0.95         1.00       1.00       1.00       1.00       1.00       1.00       1.00       1.00       1.00       1.00       1.00       1.00       1.00       1.00       1.00       1.00       1.00       1.00       1.00       1.00       1.00       1.00       1.00       1.00       1.00       1.00       1.00       1.00       1.00       1.00       1.00       0.97       1.00       0.97       1.00       0.97       1.00       0.97       1.00       0.97       1.00       0.97       1.00       0.97       1.00       0.97       1.00       0.97       1.00       0.97       1.00       0.97       1.00       0.97       1.00       0.97       1.00       0.97       1.00       0.97       1.00       0.97       1.00       0.97       1.00       0.97       1.00       0.97       1.00       0.97       1.00       0.92       1.00       0.92       0.92       0.92       0.92       0.92       0.92       0.92       0.92       0.92       0.92

c Critical Lane Group

HCM Signalized Intersection Capacity Analysis Transight Consulting LLC



Surface (Chapter State
and the second
2/19/2018
And a second
US 395/1-84 Eastbound Ramps
Company ING TRUCK DIE 11

State of the state					
Baraz ini	I VI STATE	Bacyton Baron factor			
Wassant 1:	Eight-Hour Vehicular Volume	7096	1		
Warranse 2:	Four-Hour Vehicular Volume	70%	7.996		
Warrant 3:	Peak Hour	70%	14		

Volume #djustment Factor	-83
Nenth-South Agenosch	
East-Wash Approach	Alligor
Arbijor Strant Nen. Thru Lanes:	100
Minor Street No. Thru Lanes:	1.1.1
Speed Factor (Speed Schmoth)	
Population Factor (Population <10.000b)	1.1.1.1.1.1.1.1.1.1.1.1.1.1.1.1.1.1.1.1.
Warrand Factor:	70%
Peak Rour/Dully Count:	State 1996

Manar Month	40	All out to be	440
Rural Interstate:	1.1	Rural Interstate	
Runal Principal Americal	1	Russi Principal Actanial	
Rund Minor Americal		Bural Minor Artenal	
Runal Major Collector		Riural Majon Collector	
Regal Minton Collector		<b>Rural Minne Cellecter</b>	
Ellithere Independentie		Liniame limiter state	
Urban Other Frony & Expany	r	Unitedam Children Financy die Evenand	97
<b>Entbare Permaignel Autorial</b>		Eletanos Prentitud Anterioli	
Ulthan Miner Anterial		Unham Milmon Arternal	
Case: 7		Case: 1	

Ford Nun Traffic Villages						
Martine	Mean S	ing				
1 1 May 1 1 1 1 1 1 1 1 1 1 1 1 1 1 1 1 1 1 1	12					

and the second	Playing Centres 1945	15 EU
NB	18	
58	Statements of Statements	
68	and the state	
WB	i i i i i i	

	1. Mar	Traffic Qui and Profile			. thing faiting	Charles 19-10-2	
	R 2. 19 3	Man Sintel		- Marie Sintel		March Investment	Section 1
Duffe	Seren 1	Section and	1.2	ALBO I	PL NO CO	Come of the room	e un anno a
\$2:00 AM	Highest Hour	147	477	152	0	1.00	1.00
2	Highest Hour	146	472	152	0	0.99	1.00
3	Highest Hour	133	429	137	0	0.90	Q.90
4	Highest Hour	119	386	132	0	0.81	0.87
5	Highest Hour	99	322	117	9	0.67	0.77
6	Highest Hour	98	316	114	0	0.66	0.75
7	Highest Hour	93	300	108	o	0.63	0.71
8	Highest Hour	83	268	104	Ð	0.56	0.69
9	Highest Hour	81	263	99	0	0.55	0.65
10	Highest Hour	80	257	97	0	0.54	0.64
11	Highest Hour	76	247	93	0	0.52	0.61
12	Highest Hour	75	241	92	σ	0.51	0.60
13	Highest Hour	73	236	BB	0	0.49	0.58
14	Highest Hour	73	236	79	0	0,49	0.52
15	Highest Hour	60	193	62	0	0.40	0.41
16	Highest Hour	51	166	55	0	0.35	0.36
17	Highest Hour	43	139	42	0	0,29	0,28
18	Highest Hour	33	107	35	0	0,22	0,23
19	Highest Hour	30	97	29	0	0.20	0,19
20	Highest Hour	16	52	21	0	9.11	0,14
21	Highest Hour	10	32	u	0	0.07	0.07
22	Highest Hour	8	27	9	0	0.06	0,06
23	Righest Hour	5	16	5	0	0.03	0.04
24	Highest Hour	5	16	5	0	0.03	0.04



Project 4:		a series of the series of					
Project Name:		CONTRACTOR OF	-10. million				
Analyst							
Date:		2/19/2018					
North-South Stre	et	de une prime	Contraction of the				
Fast-West Street		Hardbelle surgery	and so the second s				
intersection		US 395/Stanfiel	d Avenue				
Scenario:		PERCENT CONTRACTOR		SP 2 0 1			
	No. Ada	- find We as	0-0	1.617			
With the	0.000	MAR IG	diaman function	March .			
Warrant 1:	Eight-Hour Veh	icskar Volume	75%				
Warrand 2.	FORT HOLE Veta	nular Volume	7696	DIT 3			
Warrant 3:	Peak Hour		70%	the second			
Vakame Adjustan North South App East-West Appro	proach			Minor			
Major Street No.	. Three Conserve			1 - 10 - 1			
Merce Values Ser	Brulanes						
Speed Factor (Sp							

	1 4 K K			
Paral Internisie	2 miles	Fara Interna	2 4 4 H 4	
Tural Principal Au	wint 1	Aural Driveland	Distantial I	
ම කඩ මිනිතාග මැගීන		Runal Liferon A	100.00	
For al Major Cole	citos	Rund Major Collector		
Revall Minor Colle		Rutal Minute Collector		
Unibase Instantation		Urban Intersta	the state	
Uniteer a Diffeer Fran	e Br Social	Urban Other I	tary & Estatuty	
Orthan Stringgal A	or there a state	Union Princip	N Estatud	
Aniham Mintor Arts	натай	(Urban Mirlor	Attria	
Case		Caser	141	

Warrant Factor:

-		The Party number of the Pa	
No.	SHORE (	LOUIS ME	a part of
10	30	2.201 00	10. 981
100	20	84	1 A A

	and the second	and the second second
.58	o car i un	
58		
15	and the second second	
(and		

	SALES INTO IN	Dallic violent Platfin			Provide Providence	NOWNERLED	
		MAN DOWN		Man Deer Merscheit		Anna State Prate	and the second
- Andrew	plane	NO.	100			and the second	Strap Sheep Pizza
12.00 AM	Highest Hour	351	336	16	0	1.00	1.92
2	Highest Hour	347	305		0	9.59	0.95
3	Highest Hour	316	277	80	0	0.90	0.93
4	Highest Hour	254	243	27	0	18.0	0.89
5	Highest Hour	237	208	76	0	0.67	0.88
6	Highest Hour	235	201	16		0.65	0.86
9	Highest Hour	221	194	72	0	0.63	0.24
.6	Highest inour	197	173	11	0	0.56	0.83
7	Higherst Hour	193	170	ŧŋ.	0	0.55	0.10
10	Highest Nour	102	165	64	0	0.54	0.75
11	Highiest Hour	101	159	62	0	0.52	0.72
12	Mighest Maine	177	156	61	0	0.51	0.71
13	Highest Hour	174	157	58	0	0.49	0.68
14	Highest Hour	174	152	50	0	0.49	0.59
15	Highest Hour	142	125	40	0	0.40	0,47
15	Highest Hour	122	107	jan .	0	0.35	0.44
17	Highest Hour	103	90	25	9	0,29	0.31
18	Highest Hour	79	69	27	0	0.22	0.25
19	Highert Houx	21	62	31	a	0.20	0.13
201	Highlist Now	38	33	8	Ó	0.11	0.09
21	Highest Hour	24	21	2	0	0.07	0.08
22	Highest Hour	20	17	3	0	0.05	0.05
23	Highest Hour	12	10	2	0	0.0)	0.03
24	Highest Hour	12	10	2	0	0.03	0.03

# CITY OF STANFIELD



160 S Main Street PO Box 369 Stanfield, OR 97875

Tom McCann Mayor W. Blair Larsen City Manager Cíty Hall: 541-449-3831 Fax: 541-449-1828

# PLANNING STAFF REPORT

#### **GENERAL INFORMATION**

Date:	12/17/2018
<u>File No.</u> :	01-2019
Applicant:	City of Stanfield, Windblown Ranch
<u>Owner(s):</u>	Windblown Ranch, LLC, Union Pacific Railroad
Location:	Out: Township 4N, Range 29, Section 31, Tax Lot 1300 and portions of Tax Lot 1100; Township 4N, Range 29, Section C, Tax Lot 1101 and portions of Tax Lots 1100 and 1302.
	In: Township 3N, Range 29, Section 04, Tax Lots 1900, 2000, 2100, 2200, 2300, 2400.
	(See attached Map and Survey Report)
Notice to DLCD:	1/2/2019
Notice Mailed to Interested Parties:	1/14/2019
<u>Newspaper Notice</u> :	2/1/2019
Joint City-County Planning Commission Public Hearing:	2/13/2019
<u>City Council</u> <u>Public Hearing</u> :	2/19/2019
<u>County Commission</u> <u>Public Hearing</u> :	3/20/2019
Assigned Staff:	Blair Larsen, City Manager

#### PROPOSAL

An adjustment to the City of Stanfield Urban Growth Boundary (UGB) to remove 110 acres of industrial land and 28 acres of open space from within the UGB and replace it with 110 acres of land that will be rezoned for future industrial use. As part of the UGB adjustment, the 110 acres industrial land removed will be rezoned from city zone General Industrial and General Industrial/Transportation Industrial to county zone Exclusive Farm Use (EFU). The 28 acres of Open Space removed from the City's UGB will also be rezoned to county zone EFU. The 110 acres added to the UGB will be rezoned from county zone EFU to city zone General Industrial. The City's and County's Comprehensive Plan Map will be updated to reflect the proposed change. The City's Comprehensive Plan Map will be amended to include the area removed from the City's UGB and designate the land as "North-South Agriculture." In addition to the UGB change, the 110 acres added to the UGB will be annexed into the city limits of the City of Stanfield.

#### SUMMARY

The City of Stanfield, in cooperation with Windblown Ranch, LLC, proposes an urban growth boundary adjustment that would remove 110 acres of land from the UGB and replace it with 110 acres in a different location, adjacent to the current UGB. The attached maps and legal descriptions (Exhibits A, B, C and D) depict the current and proposed UGB. The proposed amendment would remove property owned by Union Pacific Railroad in the northwestern part of the City of Stanfield's UGB and replace it with property owned by Windblown Ranch, LLC that is adjacent to the southern edge of the City of Stanfield's UGB and current city limits at the northeastern corner of the Stanfield I-84/US 395 Interchange.

This action was initiated by the property owner, Windblown Ranch, LLC, who requested the UGB amendment. The attached Consent to Boundary Amendments demonstrates their approval and cooperation in this process (See Exhibit E). The other property owner, Union Pacific Railroad, has affirmed their neutrality in this matter. (see Exhibit F)

The stated reason for the UGB amendment request is as follows: "to support efforts to make the properties more attractive to industrial site selectors and the industries they represent, and to provide the City of Stanfield with large, industrial parcels that are ready for development." Specifically, the City receives leads from the State of Oregon for potential industrial developers, however, these industries are looking for larger parcels located nearer to City utilities than the industrial lands currently available within the City's UGB.

Two zone changes are necessary if the UGB adjustment is approved, and are part of this staff report and public hearings process. The 138 acres of land to be removed from the UGB would need to be rezoned to the appropriate county zone—in this case, county zone Exclusive Farm Use (EFU), as this is the zoning designation of the adjacent lands that are in Umatilla County's jurisdiction. The 110 acres of land to be added to the UGB will be rezoned from county zone EFU to city zone General Industrial, and annexed into the city limits (See Exhibit G for the City's Current Proposed Zoning Maps).

#### STAFF FINDINGS

The following findings are intended to support the proposed UGB adjustment and plan amendment by demonstrating compliance with the City of Stanfield Comprehensive Plan and Development Code.

Several sections of the City of Stanfield Comprehensive Plan and Development Code are applicable to this proposal in regard to the procedures to be followed in considering the zone change and map amendment. Those sections can be found in Appendix A of this report.

The following sections of the City of Stanfield Development Code are applicable to this proposal.

1. City of Stanfield Development Code 4.1.200: Description of Permit/Decision-making Procedures.

All land use and development permit applications, except building permits, shall be decided by using the procedures contained in this Chapter. General procedures for all permits are contained in Section 4.1.7. Specific procedures for certain types of permits are contained in Section 4.1.2 through 4.1.6. The procedure "type" assigned to each permit governs the decision-making process for that permit. There are four types of permit/decision-making procedures: Type I, II, III, and IV. These procedures are described in subsections A-D below. In addition, Table 4.1.200 lists all of the City's land use and development applications and their required permit procedure(s).

**D.** <u>Type IV Procedure (Legislative)</u>. Type IV procedures apply to legislative matters. Legislative matters involve the creation, revision, or large-scale implementation of public policy (e.g., adoption of land use regulations, zone changes, and comprehensive plan amendments that apply to entire districts). Type IV matters are considered initially by the Planning Commission with final decisions made by the City Council.

**Finding 1:** This proposal is a Type IV Procedure (Legislative), as it requires both a land use map change and an amendment to the Comprehensive Plan. As such, it is subject to the process outlined in the City's Development Code, Section 4.1.600 which can be found in Appendix A. The purpose of the Public Hearings scheduled for February 13, 2019 before the Planning Commission and February 19, 2019 before the City Council is to make a decision on the proposed amendments.

#### 2. City of Stanfield Development Code 4.7.200 and 4.7.600

a. 4.7.200 Legislative Amendments

Legislative amendments are policy decisions made by City Council. They are reviewed using the Type IV procedure in Chapter 4.1, Section 5, and shall conform to Section 4.7.600

b. 4.7.600: Transportation Planning Rule Compliance.

- A. When a development application includes a proposed comprehensive plan amendment or land use district change, the proposal shall be reviewed to determine whether it significantly affects a transportation facility, in accordance with Oregon Administrative Rule (OAR) 660-012-0060. Significant means the proposal would:
  - 1. Change the functional classification of an existing or planned transportation facility. This would occur, for example, when a proposal causes future traffic to exceed the capacity of "collector" street classification, requiring a change in the classification to an "arterial" street, as identified by the City's Transportation System Plan; or
  - 2. Change the standards implementing a functional classification system; or
  - 3. Allow types or levels of land use that would result in levels of travel or access what are inconsistent with the functional classification of a transportation facility; or
  - 4. Reduce the performance standards of the facility below the minimum acceptable level identified in the Transportation System Plan.
- B. Amendments to the comprehensive plan and land use standards that significantly affect a transportation facility shall assure that allowed land uses are consistent with the function, capacity, and level of service of the facility identified in the Transportation System Plan. This shall be accomplished by one of the following:
  - 1. Limiting allowed land uses to be consistent with the planned function of the transportation facility; or
  - 2. Amending the Transportation System Plan to ensure that existing, improved, or new transportation facilities are adequate to support the proposed land uses consistent with the requirement of the Transportation Planning Rule; or,
  - 3. Altering land use designations, densities, or design requirements to reduce demand for automobile travel and meet travel needs through other modes of transportation.

**Finding 2:** The proposed UGB adjustment would impact the transportation system, however the impact would be compatible with the current and planned streets in the existing Stanfield Transportation System Plan (See Exhibits H and I). A traffic study conducted by Transight Consulting, LLC (see Exhibit J) found that the regional transportation impacts would be neutral to positive overall, but the UGB adjustment would affect travel patterns. The area that the proposal removes from the Urban Growth Area would have relied more on US 395 in the northern part of Stanfield for highway access, while the area that the proposal adds will rely more on the US 395/I-84 interchange in the southern part of Stanfield for highway access. The study details the adjustments needed to serve the new area (such as a signalized interchange at Stanfield Avenue and US 395 and a needed turn lane onto the planned eastward extension of Stanfield Avenue).

3. City of Stanfield Comprehensive Plan

The sections of the City of Stanfield Comprehensive Plan which are relevant and applicable to the proposed UGB adjustment, zone change, and map amendment are discussed below. Specific items within these chapters which are not relevant to this proposal are not listed in order to achieve maximum clarity and efficiency. Further, the proposal has been determined to have no significant impact on the following sections, in regard to any of the listed values, policies, or programs within each section:

- Section 1. Authority
- Section 2. Technical Reports
- Section 3. Plan Implementation Measures
- Section 4. Availability of Plan
- Section 5, Part D. Natural Resources, Open Spaces, Scenic and Historic Areas (Goal 5)
- Section 5, Part E. Air, Water, and Land Resources Quality (Goal 6)
- Section 5, Part F. Areas Subject to Natural Disasters and Hazards (Goal 7)
- Section 5, Part G. Floodplain Management (Goal 7 Continued)
- Section 5, Part H. Recreational Needs (Goal 8)
- Section 5, Part I. Housing (Goal 10)
- Section 5, Part K. Public Facilities and Services (Goal 11)
- Section 5, Part M. Energy Conservation (Goals 5 and 13)

The replacement of 110 acres of industrial land with 110 acres of industrial land in a different location has no impact on any of the above sections.

a. Section 5, Part A. Citizen Involvement (Goal 1): To maintain a citizen involvement program that ensures opportunity for citizens to participate in all phases of the planning process

**Finding 3A:** This UGB amendment will follow the City of Stanfield Code requirements for a legislative process which includes published newspaper notices, a joint public hearing before the City and County Planning Commissions, a public hearing before the City Council and a public hearing before the County Commission. The process for this UGB adjustment meets the goal for citizen involvement.

b. Section 5, Part B. Land Use Planning (Goal 2): To maintain a land use planning process and policy framework as a basis for all decisions and actions related to the use of land and to assure an adequate factual basis for such decisions and actions.

**Finding 3B:** The City is basing this urban growth boundary amendment on information provided by site selectors representing companies seeking industrial land in our region. Multiple sources have indicated a need for large parcels of land zoned for industrial development that is close to existing City and private utility lines. A recent visit to the site from a site selector for a manufacturing company has confirmed the desirability of this land for this purpose. The landowner of the property that would be brought into the Urban Growth Area by this change is in agreement that this UGB change is in the best interest of future development of his property. The owner of the land that is proposed to be removed from the Urban Growth

Area has taken a completely neutral position. This UGB adjustment meets the goal of establishing an adequate factual basis for land use planning.

- c. Section 5, Part C. Agricultural Lands (Goal 2): To preserve and maintain agricultural lands. It shall be City policy:
  - i. To provide for adequate residential, commercial, and industrial development within the urban growth boundary.
  - ii. To encourage restriction of non-farm development outside the urban growth boundary.
  - iii. To ensure compatibility of urban areas with nearby agricultural activity by requiring recommended setbacks from farmland and a vegetative buffer along the perimeter of the urban growth boundary where farmlands adjoin.
  - iv. To prevent fragmentation of farmable land within the city and urban growth area prior to conversion to urban development.
  - v. To support and protect continued agricultural activities within the city and urban growth area, while also mitigating conflicts between urban and agricultural areas.

**Finding 3C:** This proposal seeks to meet the City's policy "to provide for adequate industrial development within the urban growth boundary—" the available industrial lands within the current urban growth boundary do not provide parcels in the size that industrial developers are looking for that are close to City water and sewer infrastructure. The proposed UGB change consists of an "acre-for-acre swap" and will not decrease the amount of agricultural land located outside the UGB. The proposal does not encourage non-farm development outside the UGB and the subject property is contiguous with the existing UGB boundary, and thereby does not lead to fragmentation of farmable land. This UGB adjustment meets the goal of preserving agricultural land as there will be no net decrease of land zoned for agricultural use and industrial development will continue to occur inside the UGB.

- d. Section 5, Part J. Economic Development (Goal 9): To diversify and improve the economy of the community.
  - i. Objectives:
    - 1. To encourage commercial and industrial development.
    - 2. To improve the range and increase the number of retail and service commercial businesses and professional services.
    - 3. To ensure the provision of attractive, functional and convenient shopping areas.
    - 4. To cooperate with and encourage the use of local manpower training agencies and programs to expand job opportunities, reduce unemployment, reduce out-migration of youth, accommodate the growth of the local labor force, and maximize the utilization of local manpower as job opportunities increase.
  - ii. Policy Groups:
    - 1. Industrial development

- a. Seek to attract a variety of new industries that produce minimal environmental pollution but also accommodate heavy industries.
- b. Minimize or mitigate high noise levels, heavy traffic volumes, and other undesirable attributes of heavy commercial and industrial development.
- c. Work with the Port of Umatilla, Department of Economic and Community Development (OECDD) and the Union Pacific Railroad to develop and fill an industrial part and large industrial sites on railroad land within the urban growth boundary.
- d. Consider extension of the urban growth area westward into the Hinkle railyard area at the discretion of the Union Pacific Railroad and subject to development of a feasible public services plan for the area.
- e. Cooperate with the Union Pacific Railroad, City of Hermiston, Umatilla County, Port of Umatilla, and OECDD to develop an overall development scheme for the Hinkle-Feedville area.
- f. Protect industrial development from the encroachment of incompatible uses, and buffer industrial areas from residential neighborhoods.
- g. Work with property owners and interested agencies to develop an improvement and development plan for the Foster Townsite and adjoining industrial areas.
- h. Provide community facilities necessary to serve industry.
- i. Segregate industrial and heavy commercial development into the northwest of the urban growth area and Foster Townsite area, but consider additional nodes for this type of development along Highway 395, if service and/or ownership constraints prevent adequate land area being made available within a reasonable period of time.

**Finding 3D:** This proposal encourages industrial development by making large parcels near water, sewer and transportation infrastructure available for such development. The City believes that this action will make it easier to attract a variety of new industries. This belief has already been confirmed by one recent site visit from a firm interested in building a manufacturing facility in the area. While the area being removed from the City's urban growth area is owned by Union Pacific, they have shown no interest in developing it or even making it more attractive to other potential developers. Despite the City's adopted policies to cooperate and work with Union Pacific, nothing can be done without their interest and cooperation.

It is the City's belief that this proposal fits into the policy to "consider additional notes for this type of development along Highway 395, if service and/or ownership constraints prevent adequate land area being made available within a reasonable period of time." The Comprehensive plan was adopted in July, 2003, and service and property owner constraints have prevented the development of the Union Pacific land that the City now seeks to remove

from its Urban Growth Boundary. The last 17 years have been more than a reasonable period of time for that land to be made available for industrial development.

e. Section 5, Part L. Transportation (Goal 12) Overall Goal: To provide and encourage a safe, convenient, and economic transportation system.

**Finding 3E:** The City and Property Owner conducted a traffic study for this UGB adjustment to examine the impact on US 395, as required by the Oregon Department of Transportation. This traffic study examined how any additional traffic would fit with the City's current Transportation System Plan (TSP) and found that the regional transportation impacts would be neutral to positive overall, but the UGB adjustment would affect travel patterns. The area that the proposal removes from the Urban Growth Area would have relied more on US 395 in the northern part of Stanfield for highway access, while the area that the proposal adds will rely more on the US 395/I-84 interchange in the southern part of Stanfield for highway access. The study details the adjustments needed to serve the new area (such as a signalized interchange at Stanfield Avenue and US 395 and a needed turn lane onto the planned eastward extension of Stanfield Avenue), which are all included in the City's TSP already. The final report is attached as Exhibit J. This proposal fits the policies included in this part of the Comprehensive Plan, as well as the City's Transportation System Plan.

- f. Section 6. Plan Implementation Measure Review: The City Comprehensive Plan and implementation measures shall be reviewed at least biannually to determine conformity with changes in:
  - i. Oregon Revised Statutes and Administrative rules;
  - ii. Oregon Case Law;
  - iii. Oregon Statewide Planning Goals;
  - iv. Requirements of the City;
  - v. Needs of residents or landowners within the city or urban growth areas; and
  - vi. Concerns of the County and other affected governmental units.

**Finding 3F:** This proposal conforms to this policy. The goal of the proposal – to provide large, developable parcels of industrial land close to City infrastructure – meets the needs of residents and local landowners who are seeking jobs and developable land for their industrial needs.

- g. Section 5, Part N. Urbanization (Goal 14): Goal: To provide for an orderly and efficient transition from rural to urban land use.
  - i. Objectives:
    - 1. To encourage development to occur within a relatively compact urban area.
    - 2. To manager growth so that urban areas are developed when urban services (water and sewer service) are available. Land adjacent to the city limits are preferred so that services are extended in a logical and orderly fashion.
    - 3. Preserve large parcels of land (ten acres or greater) within the urban growth boundary for future urban development.
    - 4. To jointly manager the land within the urban growth area (UGA) in concert with Umatilla County.

- 5. To prevent leap-frog development and premature parcelization of land.
- ii. Growth Controls:
  - 1. Adopt a 10-acre minimum lot size, "Urban Holding Zone" to be applied to lands mapped as EFU, Farm Residential or Urban Holding;
  - Proposed annexation areas must demonstrate that sufficient public facilities (water-including source supply, sewerincluding treatment facilities, storm drainage, and transportation systems) are available or will be installed in conjunction with any land development;
  - 3. Allow development adjacent to existing or approved developments only. "Cherry stem" annexations are prohibited except where improvements to be constructed as a result contribute to the orderly and efficient urbanization of the intervening land uses;
  - 4. Adopt special standards for the Urban Holding Zone to address existing non-conforming lots of record. Require development or further subdivision of those lands to include property owner agreement.
  - 5. Minimum average lot area for Urban Holding areas shall be ten (10) acres, until City public facilities and services are available and adequate to serve the proposed use on the property. At that time, the lot must be annexed into City limits to receive public facilities and services.

**Finding 3G:** The area proposed to be excluded from the Urban Growth area has no development, and has no access to public facilities. The area proposed to be brought within the Urban Growth Boundary is located close to existing City water and sewer main lines along Highway 395, and borders the existing City Limits. This area has no existing development. The property owner's intention is to maintain the existing property lines until development occurs and City utilities are extended to the property itself. There is sufficient capacity in the City's water and sewer systems to service the area, and the traffic study (see Exhibit J) shows how existing transportation infrastructure meets the needs of future development, and what modifications may be necessary when development occurs. This proposal satisfies all the requirements of the City's urbanization policy, as set forth in the Comprehensive Plan.

h. Section 7. Plan Amendment. This section outlines the process for amendments to the Comprehensive Plan, all of which have been codified into the Stanfield Development Code (See Appendix A).

**Finding 3H:** The process followed for this proposal conforms to the requirements for Comprehensive Plan and Zoning Map amendments outlined in the Stanfield Comprehensive Plan and Stanfield Development Code.

The following section of the City of Stanfield Comprehensive Plan must be amended if this proposal is approved:

- i. Section 5, Part J: Economic Development (Goal 9)
  - i. Policy Groups:
    - 1. a. Industrial Development
      - a. Segregate industrial and heavy commercial development into the northwest of the urban growth area and Foster Townsite area, but consider additional small nodes for this type of development along Highway 395, if service and/or ownership constraints prevent adequate land area being made available within a reasonable period of time.

**Finding 3I:** This proposal requires an amendment to the Comprehensive Plan and Map, which are both legislative amendments. As such, it is subject to the process outlined in the City's Development Code, which can be found in Appendix A. The purpose of the Public Hearings scheduled for February 13, 2019 before the Planning Commission and February 19, 2019 before the City Council is to make a decision on the proposed amendments.

The proposed amendment to the City's comprehensive plan would change Section 5, Part J, Industrial Development Policy Group so that it reads:

Segregate industrial and heavy commercial development into the northwest of the urban growth area, and-Foster Townsite area, and Highway 395/Interstate 84 Interchange, but consider additional nodes for this type of development along Highway 395, if service and/or ownership constraints prevent adequate land area being made available within a reasonable period of time.

- 4. State Planning Goals
  - a. Goal 1: Citizen Involvement
    - i. To ensure the opportunity for citizen involvement in all phases of the planning process.

**Finding 4A:** This UGB amendment will follow the City of Stanfield Code requirements for a legislative process which includes published newspaper notices, a joint public hearing before the City and County Planning Commissions, a public hearing before the City Council, and a public hearing before the County Commission. The process for this UGB adjustment meets the goal for citizen involvement.

- b. Goal 2: Land Use Planning
  - i. To establish a land use planning process and policy framework as a basis for all decisions and actions related to the use of land and to assure an adequate factual base for such decisions and actions.

**Finding 4B:** The City is basing this urban growth boundary amendment on information provided by site selectors representing companies seeking industrial land in our region. Multiple sources have indicated a need for large parcels of land zoned for industrial development that is close to existing City and private utility lines. A recent visit to the site from a site selector for a manufacturing company has confirmed the desirability of this land for this purpose. The landowner of the property that would be brought into the Urban Growth Area by this change is in agreement that this UGB change is in the best interest of future development of his property. The owner of the land that is proposed to be removed from the Urban Growth

Area has taken a completely neutral position. This UGB adjustment meets the goal of establishing an adequate factual basis for land use planning.

c. Goal 3: Agricultural Land

i. To preserver and maintain agricultural lands.

**Finding 4C:** The proposed UGB change consists of an "acre-for-acre swap" and maintains the amount of agricultural land located outside the UGB. As shown in Exhibit K, the soil classification of the land to be brought into the UGB and the land to be taken out of the UGB are similar, and none of the lands involved in the proposal contain high-value soil types (high-value soils in Umatilla County are defined as Land Capability Class I and II). In addition, the subject property does not contain irrigation water rights. Therefore, it is naturally less productive than other nearby agriculturally-zoned properties that do have irrigation water rights.

The proposal will continue to make it possible for non-farm development to be encouraged inside the UGB. Also, the subject property is contiguous with the existing UGB boundary, and thereby does not lead to fragmentation of farmable land. This UGB adjustment meets the goal of preserving agricultural land as there will be no net decrease of land zoned for agricultural use and industrial development will continue to occur inside the UGB.

d. Goal 4: Forest Lands

i. To preserve forest lands for forest use.

**Finding 4D:** The proposed UGB adjustment does not include any forest land; therefore it is consistent with Goal 4.

e. Goal 5: Open Space, Scenic and Historic Areas, and Natural Resources

i. To conserve open space and protect natural and scenic resources.

**Finding 4E:** The subject property has not been included in any inventory of needed open space or scenic areas, nor has it been identified in either the City of Stanfield or Umatilla County Comprehensive Plans as having any historic or cultural resources which need to be preserved and/or protected. Therefore, the proposed UGB adjustment is consistent with Goal 5.

f. Goal 6: Air, Water, and Land Resources Quality

i. To maintain and improve the quality of the air, water, and land resources of the state.

**Finding 4F:** The City of Stanfield has sufficient regulatory measures in place so as to ensure that subsequent development of the subject properties will not produce any unanticipated impacts resulting from the proposed UGB adjustment. As this is a UGB adjustment, with no net gain in developable land, there will be no greater air, water, and land resources quality than would be without the amendment. Therefore, the proposed UGB adjustment is consistent with Goal 6.

g. Goal 7: Areas Subject to Natural Disasters and Hazards

i. To protect life and property from natural hazards.

**Finding 4G:** The UGB adjustment area is up the grade from the Umatilla River and is well out of any flood zone. There are no potential hazards identified in the area, beyond what could be

typically expected from any property in the Northeastern Oregon region. This proposed UGB adjustment is consistent with Goal 7.

#### h. Goal 8: Recreational Needs

i. To satisfy the recreational needs of the citizens of the state.

**Finding 4H:** There are no recreational needs identified in or near the UGB adjustment area on either the City or County Comprehensive Plans, the City Parks Master Plan, or any other local, state, or federal document. The adjacent properties already within the UGB are designated for commercial development. The proposed UGB adjustment is consistent with Goal 8 as there are no identified recreational needs associated with the subject sites.

i. Goal 9: Economy of the State

i. To diversify and improve the economy of the state.

**Finding 4I:** The Statewide Economic Development Goal requires that local land use plans "provide for an adequate supply of sites of suitable sizes, types, locations, and service levels for a variety of industrial and commercial uses consistent with plan policies." Goal 9 is intended to be applied on a community-wide basis and requires that future economic growth be accommodated, in part, by ensuring that there is sufficient suitable land planned and zoned for commercial and industrial uses. The proposed UGB expansion is consistent with Goal 9 as it is creating a site of size and shape deemed suitable for industrial development.

j. Goal 10: Housing

i. To provide for the housing needs of the citizens of the state.

**Finding 4J:** There is no impact on Goal 10 as this UGB adjustment involves only land currently zoned for industrial development and land that will be zoned industrial.

- k. Goal 11: Public Facilities and Services
  - i. To plan and develop a timely, orderly, and efficient arrangement of public facilities and services to serve as a framework for urban and rural development.

**Finding 4K:** Since this is a UGB adjustment, with no net gain or loss of land, there are no additional infrastructure impacts associated with the action. In fact, there could be a reduction of needed infrastructure, as the land proposed to be added to the Urban Growth Area is closer to existing utility lines and would require less additional infrastructure than the land proposed to be removed from the UGA. Consequently, there is no additional facilities planning that needs to take place with this proposed UGB adjustment, and it is, therefore, consistent with Goal 11.

I. Goal 12: Transportation

**Finding 4L:** Since this is a UGB adjustment, with no net gain or loss of land, there is no additional impact on the transportation system. The City and Property Owner conducted a traffic study for this UGB adjustment to examine the impact on US 395, as required by the Oregon Department of Transportation. The final report is attached as Appendix B. This proposed UGB adjustment is consistent with Goal 12.

#### m. Goal 13: Energy Conservation

**Finding 4M:** Since this is a UGB adjustment, with no net gain or loss of land, there is no net increase on energy usage. This proposed UGB adjustment is consistent with Goal 13

#### n. Goal 14: Urbanization

**Finding 4N:** As the land proposed to be added to the Urban Growth Area is closer to transportation and utility infrastructure, the proposed UGB Amendment will allow the subject sites to develop industrial uses in a more orderly and efficient manner than would be likely in the current configuration. It facilitates the transition from rural land to urban industrial land and is therefore consistent with Goal 14.

o. Goals 15-19: Willamette Greenway, Estuarine Resources, Coastal Shorelines, Beaches and Dunes, and Ocean Resources

**Finding 4O:** The locations of the affected properties are distant from shorelines and rivers, and therefore Goals 15 through 19 are not applicable.

- 5. Oregon Administrative Rules: 660-024-0070 UGB Adjustments
  - (1) A local government may adjust the UGB at any time to better achieve the purposes of Goal 14 and this division. Such adjustment may occur by adding or removing land from the UGB, or by exchanging land inside the UGB for land outside the UGB. The requirements of section (2) of this rule apply when removing land from the UGB. The requirements of Goal 14 and this division [and ORS 197.298] apply when land is added to the UGB, including land added in exchange for land removed. The requirements of ORS 197.296 may also apply when land is added to a UGB, as specified in that statute. If a local government exchanges land inside the UGB for land outside the UGB, the applicable local government must adopt appropriate rural zoning designations for the land removed from the UGB prior to or at the time of adoption of the UGB amendment and must apply applicable location and priority provisions of OAR 660-024-0060 through 660-020-0067.

**Finding 5A:** This proposed UGB adjustment is consistent with item (1) as it exchanges land inside the UGB for land outside the UGB to better achieve the purposes of goal 14. The 110 acres portion of the Union Pacific land to be removed from the UGB is currently zoned for industrial development. In order to meet the requirement to "adopt appropriate rural zoning designations," the 110 acres to be removed from the UGB will be rezoned to the County EFU designation.

(2) A local government may remove land from a UGB following the procedures and requirements of ORS 197.764. Alternatively, a local government may remove land from the UGB following the procedures and requirements of 197.610 to 197.650, provided it determines:

**Finding 5B:** The City is submitting this proposed UGB amendment in accordance with the procedures and requirements of 197.610 to 197.650, as justified below.

(a) The removal of land would not violate applicable statewide planning goals and rules;

**Finding 5C:** As demonstrated in the findings above, the proposed UGB adjustment is consistent with each of the statewide planning goals.

(b) The UGB would provide a 20-year supply of land for estimated needs after the land is removed, or would provide roughly the same supply of buildable land as prior to the removal, taking into consideration land added to the UGB at the same time;

**Finding 5D:** The proposed UGB adjustment is a 110-acre for 110-acre swap with no net gain or loss in developable land; therefore the 20-year land supply is unchanged.

(c) Public facilities agreements adopted under ORS 195.020 do not intend to provide for urban services on the subject land unless the public facilities provider agrees to removal of the land from the UGB and concurrent modification of the agreement;

**Finding 5E:** No urban services are currently provided to the area proposed to be removed from the UGB, nor would they be provided once it is removed until such time as this area is brought back into the UGB.

(d) Removal of the land does not preclude the efficient provision of urban services to any other buildable land that remains inside the UGB; and

**Finding 5F:** The subject properties are on the edge of the UGB and there are no properties within the UGB to the south or west of the area to be removed.

(e) The land removed from the UGB is planned and zoned for rural use consistent with all applicable laws.

**Finding 5G:** As discussed previously, the 110 acres to be removed from the UGB will be rezoned to County zone EFU, the rural designation that it had prior to being included in the UGB. This criteria will be met as the zone change will take place concurrently with the UGB adjustment.

(3) Notwithstanding sections (1) and (2) of this rule, a local government considering an exchange of land may rely on the land needs analysis that provided a basis for its current acknowledged plan, rather than adopting a new need analysis, provided:

(a) The amount of buildable land added to the UGB to meet:

(A) A specific type of residential need is substantially equivalent to the amount of buildable residential land removed, or

(B) The amount of employment land added to the UGB to meet an employment need is substantially equivalent to the amount of employment land removed, and

(b) The local government must apply comprehensive plan designations and, if applicable, urban zoning to the land added to the UGB, such that the land added is designated:

(A) For the same residential uses and at the same housing density as the land removed from the UGB, or

(B) For the same employment uses as allowed on the land removed from the UGB, or

(C) If the land exchange is intended to provide for a particular industrial use that requires specific site characteristics, only land zoned for commercial or industrial use may be removed, and the land added must be zoned for the particular industrial use and meet other applicable requirements of ORS 197A.320(6).

**Finding 5H:** The amount of buildable land proposed to be added (110 acres) is substantially equivalent to the amount of buildable land proposed to be removed from the UGB (110 acres). The land to be removed is currently zoned for industrial development; the land to be added will also be zoned for industrial development. These criteria are met; therefore no new population forecast or lands need analysis is required.

6. Soil Conditions (See Exhibit K) of the lands proposed to be excluded from and added to the Urban Growth Boundary.

**Finding 6:** As shown on the included maps, the soil types found on the land proposed to be added to the City's Urban Growth Boundary are the same or poorer quality than the soil types found on the land proposed to be removed from the City's UGB. The proposal would result in either a neutral effect on available soil types in agriculturally zoned areas around the City, or a slight improvement.

#### EVALUATION

- 1. The City's recently completed water improvements project expanded the City's water system to the I-84 interchange, which opens up these properties for development. The Owners are interested in developing their properties, and, realizing that annexation would be required in order to obtain City services, they would like these properties annexed into the City to prepare the sites for future development.
- 2. No development is currently planned for the properties, however industrial developers are beginning to show interest. It is believed that inclusion in the Urban Growth Boundary and annexation will make the properties more marketable.

# CONCLUSIONS AND RECOMMENDATION

Based on the above stated findings and evaluation, the staff submits the following conclusions:

- 1. The request is consistent with Statewide Planning Goals Stanfield Comprehensive Plan, and Oregon Revised Statutes and Administrative Rules.
- 2. There are no necessary improvements to be made until the property is developed further.
- 3. The City Manager recommends approval of the annexation applications.

# Appendix A

Sections of the City of Stanfield Comprehensive Plan and Development Code are applicable to this proposal in regard to the procedures to be followed in considering the zone change and map amendment:

1. City of Stanfield Comprehensive Plan, Section 7. Plan Amendment

a. SECTION 7. PLAN AMENDMENT

Amendments to the Comprehensive Plan may be initiated through the City Planning Department by property owners and residents within or adjacent to the city limits or urban growth boundary, by Umatilla County and by affected agencies or organizations. Amendments may also be initiated by the City Council, Planning Commission, City Administrator, or City Planner. All amendments shall be forwarded to LCDC in accordance with applicable State Statutes and Administrative Rules, and to Umatilla County in accordance with the Stanfield Planning Area Joint Management Agreement.

The City of Stanfield will process, review and act on a requested Plan amendment per the following procedures:

A. The Planning Commission shall set a public hearing date and give notice thereof through a newspaper of general circulation in the city at least ten (10) days prior to the hearing and if applicable, notice shall be mailed to:

1. Property owners within 250 feet of land subject to a proposed amendment to Comprehensive Plan map A, C, or D; and

2. Affected governmental units which may be impacted by or who have requested opportunity to review and comment on proposed amendments.

B. Copies of proposed amendments shall be made available for review at least ten (10) days prior to the Planning Commission hearing.

C. Within ten (10) days after the close of the public hearing, the Planning Commission shall make findings of fact and recommend to the City Council adoption, revision or denial of proposed amendments.

D. Upon receipt of the Planning Commission recommendation the City Council, shall set a public hearing date and give notice thereof through a newspaper of general circulation in the city at least ten (10) days prior to the hearing and if applicable, notice shall be mailed to:

1. Property owners within 250 feet of land subject to a proposed amendment to Comprehensive Plan map A, C, or D; and

2. Affected governmental units which may be impacted by or who have requested the opportunity to review and comment on proposed amendments.

E. Copies of proposed amendments and the Planning Commission recommendation shall be made available for review at least ten (10) days prior to the City Council hearing.

F. Within ten (10) days after the close of the hearing, the City Council shall make findings of fact and adopt, adopt with changes, or deny the proposed amendments. Adoption of plan amendments is effective upon:

1. City adoption in the case of amendment of a Comprehensive Plan map for an area within the city limits.

2. County co-adoption in the case of amendment of plan goals, objectives, policies, or plan maps for the urban growth area; or the urban growth boundary location.

Formal LCDC acknowledgment may subsequently be required for some plan amendments, but they are effective locally per the above.

G. Notice of plan amendment decisions and copies of any plan amendments adopted by the City shall be sent to Umatilla County, LCDC, the applicant, the news media, and all persons or agencies that testified at the public hearings or in writing.

H. The applicant for an amendment bears the legal burden of proof regarding the amendment and the financial responsibility of defending an appeal of the City's approval of the amendment. The City may, however, elect to participate fully or partially in terms of staff and costs associated with the defense of such an appeal.

2. City of Stanfield Development Code Chapter 4

## 4.1.200 Description of Permit/Decision-making Procedures.

All land use and development permit applications, except building permits, shall be decided by using the procedures contained in this Chapter. General procedures for all permits are contained in Section 4.1.7. Specific procedures for certain types of permits are contained in Section 4.1.2 through 4.1.6. The procedure "type" assigned to each permit governs the decision-making process for that permit. There are four types of permit/decision-making procedures: Type I, II, III, and IV. These procedures are described in subsections A-D below. In addition, Table 4.1.200 lists all of the City's land use and development applications and their required permit procedure(s).

- A. <u>Type I Procedure (Ministerial).</u> Type I decisions are made by City Manager, or someone he or she officially designates, without public notice and without a public hearing. The Type 1 procedure is used when there are clear and objective approval criteria, and applying city standards and criteria requires no use of discretion;
- **B.** <u>Type II Procedure (Administrative).</u> Type II decisions are made by City Manager or designee with public notice and an opportunity for a public hearing if appealed. The appeal of a Type II decision is heard by the Planning Commission;
- C. <u>Type III Procedure (Quasi-Judicial)</u>. Type III decisions are made by the Planning Commission after a public hearing, with appeals reviewed by the City Council. Type III decisions generally use discretionary approval criteria.

**D.** <u>**Type IV Procedure (Legislative).**</u> Type IV procedures apply to legislative matters. Legislative matters involve the creation, revision, or large-scale implementation of public policy (e.g., adoption of land use regulations, zone changes, and comprehensive plan amendments that apply to entire districts).

Type IV matters are considered initially by the Planning Commission with final decisions made by the City Council.

#### 4.1.600 Type IV Procedure (Legislative)

A. <u>Pre-Application Conference</u>. A pre-application conference is required for all Type IV applications. The requirements and procedures for a pre-application conference are described in Section 4.1.7.C.

#### **B.** Application Requirements.

- 1. Application forms. Type IV applications shall be made on forms provided by the City Manager.
- 2. Submittal Information. The application shall contain:
  - a. The information requested on the application form;
  - b. A map and/or plan addressing the appropriate criteria and standards in sufficient detail for review and decision (as applicable);
  - c. The required fee; and
  - d. 10 copies of a letter or narrative statement that explains how the application satisfies each and all of the relevant approval criteria and standards.

#### D. Notice of Hearing.

- 1. Required hearings. A minimum of two hearings, one before the Planning Commission and one before the City Council, are required for all Type IV applications, except annexations where only a hearing by the City Council is required.
- 2. Notification requirements. Notice of public hearings for the request shall be given by the City Manager in the following manner:
  - a. At least 20 days, but not more than 40 days, before the date of the first hearing on an ordinance that proposes to amend the comprehensive plan or any element thereof, or to adopt an ordinance that proposes to rezone property, a notice shall be prepared in conformance with ORS 227.175 and mailed to:
    - (1) Each owner whose property would be rezoned in order to implement the ordinance (i.e., owners of property subject to a comprehensive plan amendment shall be notified if a zone change would be required to implement the proposed comprehensive plan amendment);
    - (2) Any affected governmental agency.
    - (3) Recognized neighborhood groups or associations affected by the ordinance;
    - (4) Any person who requests notice in writing;

- (5) For a zone change affecting a manufactured home or mobile home park, all mailing addresses within the park, in accordance with ORS 227.175.
- (6) Owners of airports shall be notified of a proposed zone change in accordance with ORS 227.175;
- b. At least 10 days before the scheduled Planning Commission public hearing date, and 10 days before the City Council hearing date, notice shall be published in a newspaper of general circulation in the City.
- c. The City Manager shall:
  - (1) For each mailing of notice, file an affidavit of mailing in the record as provided by Subsection a; and
  - (2) For each published notice, file in the record the affidavit of publication in a newspaper that is required in subsection b.
- d. The Department of Land Conservation and Development (DLCD) shall be notified in writing of proposed comprehensive plan and development code amendments at least 45 days before the first public hearing at which public testimony or new evidence will be received.
- e. Notifications for annexation shall follow the provisions of this Chapter and ORS 199.
- 3. Content of notices. The mailed and published notices shall include the following information:
  - a. The number and title of the file containing the application, and the address and telephone number of the City Manager's office where additional information about the application can be obtained;
  - b. A description of the location of the proposal reasonably calculated to give notice of the location of the geographic area;
  - c. A description of the proposal in enough detail for people to determine that a change is proposed, and the place where all relevant materials and information may be obtained or reviewed;
  - d. The time(s), place(s), and date(s) of the public hearing(s); a statement that public oral or written testimony is invited; and a statement that the hearing will be held under this title and rules of procedure adopted by the Council and available at City Hall (See subsection E below); and
  - e. Each mailed notice required by section D shall contain the following statement: "Notice to mortgagee, lienholder, vendor, or seller: The Stanfield Development Code requires that if you receive this notice it shall be promptly forwarded to the purchaser."
- 4. Failure to receive notice. The failure of any person to receive notice shall not invalidate the action, providing:
  - a. Personal notice is deemed given where the notice is deposited with the United States Postal Service;

b. Published notice is deemed given on the date it is published.

# E. Hearing Process and Procedure.

- 1. Unless otherwise provided in the rules of procedure adopted by the City Council:
  - a. The presiding officer of the Planning Commission and of the City Council shall have the authority to:
    - (1) Regulate the course, sequence, and decorum of the hearing;
    - (2) Direct procedural requirements or similar matters; and
    - (3) Impose reasonable time limits for oral presentations.
  - b. No person shall address the Commission or the Council without:
    - (1) Receiving recognition from the presiding officer; and
    - (2) Stating their full name and address.
  - c. Disruptive conduct such as applause, cheering, or display of signs shall be cause for expulsion of a person or persons from the hearing, termination or continuation of the hearing, or other appropriate action determined by the presiding officer.
- 2. Unless otherwise provided in the rules of procedures adopted by the Council, the presiding officer of the Commission and of the Council, shall conduct the hearing as follows:
  - a. The presiding officer shall begin the hearing with a statement of the nature of the matter before the body, a general summary of the procedures, a summary of the standards for decision-making, and whether the decision which will be made is a recommendation to the City Council or the final decision of the Council;
  - b. The City Manager's report and other applicable staff reports shall be presented;
  - c. The public shall be invited to testify;
  - d. The public hearing may be continued to allow additional testimony or it may be closed; and
  - e. The body's deliberation may include questions to the staff, comments from the staff, and inquiries directed to any person present.
- **F.** <u>Continuation of the Public Hearing</u>. The Planning Commission or the City Council may continue any hearing, and no additional notice of hearing shall be required if the matter is continued to a specified place, date, and time.
- G. <u>Decision-Making Considerations</u>. The recommendation by the Planning Commission and the decision by the City Council shall be based on consideration of the following factors:
  - 1. Approval of the request is consistent with the Statewide Planning Goals;

2. Approval of the request is consistent with the Comprehensive Plan; and

3. The property and affected area is presently provided with adequate public facilities, services and transportation networks to support the use, or such facilities, services and transportation networks are planned to be provided concurrently with the development of the property.

# H. Approval Process and Authority.

- 1. The Planning Commission shall:
  - a. After notice and a public hearing, vote on and prepare a recommendation to the City Council to approve, approve with modifications, approve with conditions, deny the proposed change, or adopt an alternative; and
  - b. Within 14 business days of determining a recommendation, the presiding officer shall sign the written recommendation, and it shall be filed with the City Manager.
- 2. Any member of the Planning Commission who votes in opposition to the Planning Commission's majority recommendation may file a written statement of opposition with the City Manager before the Council public hearing on the proposal. The City Manager shall send a copy to each Council member and place a copy in the record.
- 3. If the Planning Commission fails to adopt a recommendation to approve, approve with modifications, approve with conditions, deny the proposed change, or adopt an alternative proposal, within 60 days of its first public hearing on the proposed change, the City Manager shall:
  - a. Report the failure together with the proposed change to the City Council; and
  - b. Provide notice and put the matter on the City Council's agenda, a public hearing to be held, and a decision to be made by the Council. No further action shall be taken by the Commission.
- 4. The City Council shall:
  - a. Approve, approve with modifications, approve with conditions, deny, or adopt an alternative to an application for legislative change, or remand the application to the Planning Commission for rehearing and reconsideration on all or part of the application;
  - b. Consider the recommendation of the Planning Commission; however, it is not bound by the Commission's recommendation; and
  - c. Act by ordinance, which shall be signed by the Mayor after the Council's adoption of the ordinance.

## I. Vote Required for a Legislative Change.

1. A vote by a majority of the qualified voting members of the Planning Commission present is required for a recommendation for approval, approval with modifications, approval with

conditions, denial or adoption of an alternative.

- 2. A vote by a majority of the qualified members of the City Council present is required to decide any motion made on the proposal.
- J. <u>Notice of Decision</u>. Notice of a Type IV decision shall be mailed to the applicant, all participants of record, and the Department of Land Conservation and Development, within five business days after the City Council decision is filed with the City Manager. The City shall also provide notice to all persons as required by other applicable laws.
- K. <u>Final Decision and Effective Date.</u> A Type IV decision, if approved, shall take effect and shall become final as specified in the enacting ordinance, or if not approved, upon mailing of the notice of decision to the applicant.

#### L. Record of the Public Hearing.

- 1. A verbatim record of the proceeding shall be made by stenographic, mechanical, or electronic means. It is not necessary to transcribe an electronic record. The minutes and other evidence presented as a part of the hearing shall be part of the record;
- 2. All exhibits received and displayed shall be marked to provide identification and shall be part of the record;
- 3. The official record shall include:
  - a. All materials considered by the hearings body;
  - b. All materials submitted by the City Manager to the hearings body regarding the application;
  - c. The verbatim record made by the stenographic, mechanical, or electronic means; the minutes of the hearing; and other documents considered;
  - d. The final ordinance;
  - e. All correspondence; and
  - f. A copy of the notices that were given as required by this Chapter.

# 4.7.200 Legislative Amendments.

Legislative amendments are policy decisions made by City Council. They are reviewed using the Type IV procedure in Chapter 4.1, Section 5 and shall conform to Section 4.7.600.

#### 4.7.600 Transportation Planning Rule Compliance.

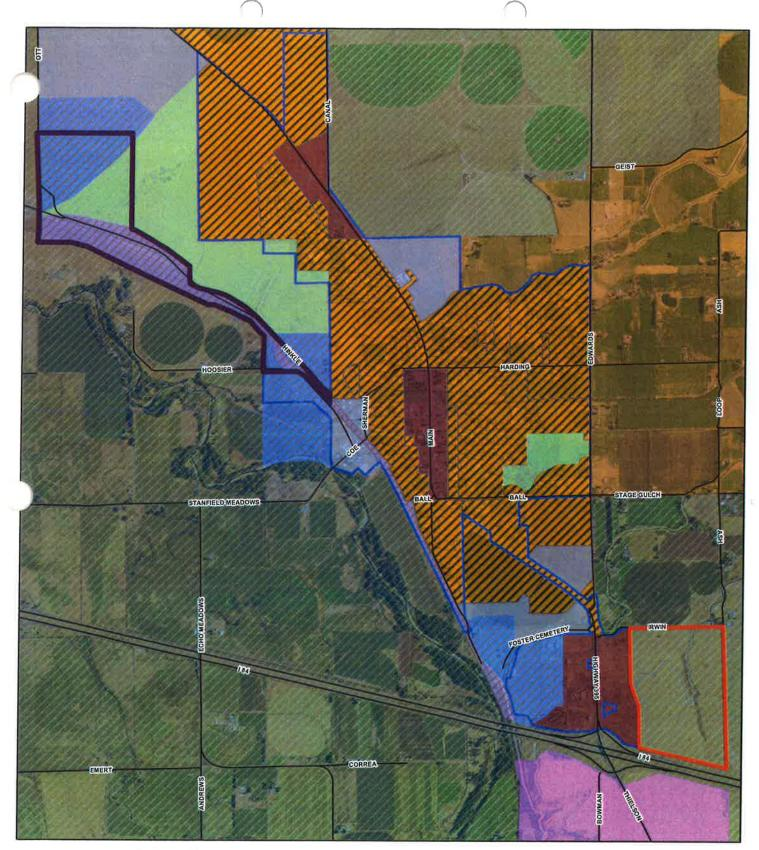
**A.** When a development application includes a proposed comprehensive plan amendment or land use district change, the proposal shall be reviewed to determine whether it significantly affects a transportation facility, in accordance with Oregon Administrative Rule (OAR) 660-012-0060. Significant means the proposal would:

1. Change the functional classification of an existing or planned transportation facility. This would occur, for example, when a proposal causes future traffic to exceed the capacity of "collector" street classification, requiring a change in the classification to an "arterial" street, as identified by the City's Transportation System Plan; or

- 2. Change the standards implementing a functional classification system; or
- 3. Allow types or levels of land use that would result in levels of travel or access what are inconsistent with the functional classification of a transportation facility; or
- 4. Reduce the performance standards of the facility below the minimum acceptable level identified in the Transportation System Plan.

**B**. Amendments to the comprehensive plan and land use standards that significantly affect a transportation facility shall assure that allowed land uses are consistent with the function, capacity, and level of service of the facility identified in the Transportation System Plan. This shall be accomplished by one of the following:

- 1. Limiting allowed land uses to be consistent with the planned function of the transportation facility; or
- 2. Amending the Transportation System Plan to ensure that existing, improved, or new transportation facilities are adequate to support the proposed land uses consistent with the requirement of the Transportation Planning Rule; or,
- 3. Altering land use designations, densities, or design requirements to reduce demand for automobile travel and meet travel needs through other modes of transportation.



# STANFIELD AREA CURRENT COMPREHENSIVE MAP

## GB Swap Area

**I**IN

City Zoning ТООТ General Industrial Ореп Space 🚧 Residential


Light Industrial Transportation Industrial 🔤 Downtown District Stanfield City Limits Echo UGB

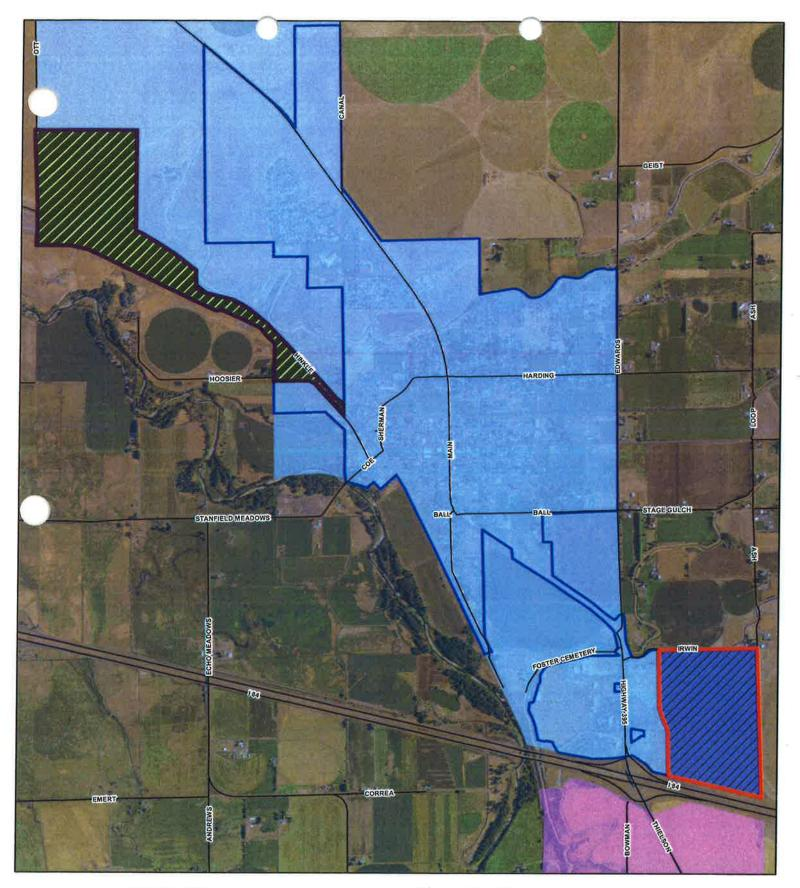
County Comprehensive

- 🔯 Industrial
- segion North/South Ag Region

	Feet		
0	500 1,000	2,000	
	- 3		N

West County Irrigation District Mep Disclaimer: No warranty is made by Umatilla County as to the accuracy, reliability or completeness of this data Parcel data should be used for reference purposed only. Created by J. Potter, Umatila County Planning Departmet Created 11/7/2018





# STANFIELD AREA PROPOSED COMPREHENSIVE MAP




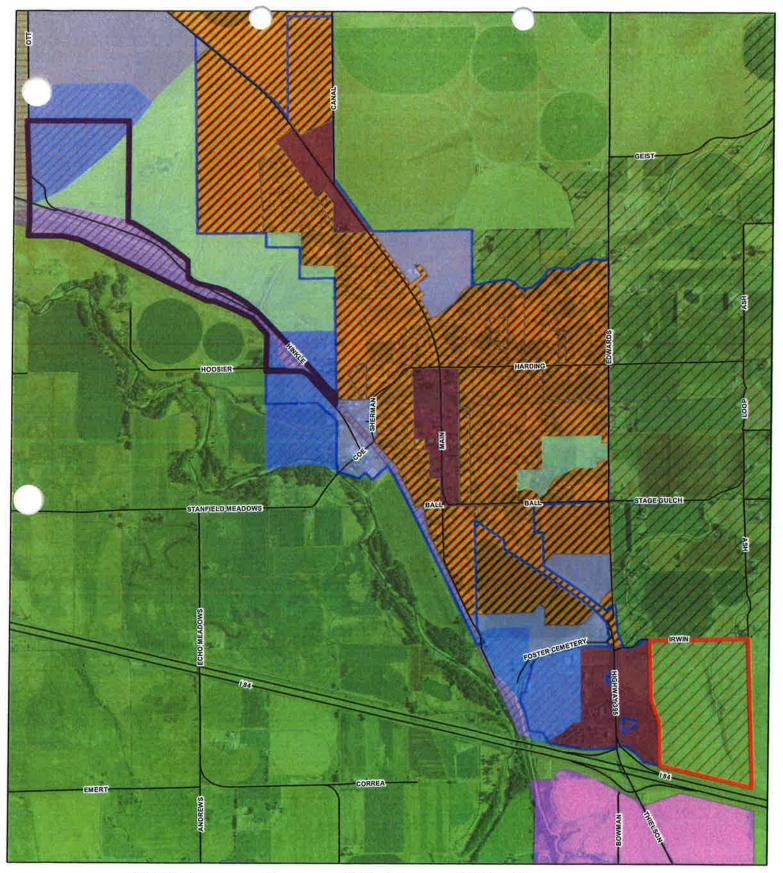
]IN

City Zoning 🗾 General Industrial C Stanfield City Limits Echo UGB

County Comprehensive Plan Stanfield UGB 🛛 🜌 North South Ag Region


Feet 2,000 500 1,000 0 Map Disclaimer: No warranty is made by Unaulta County as to the accuracy, reliability or completeness of this date. Parcel data should be used for reference purposes only. Created by J. Potterf, Umatilla County Planning Department Created 11/5/2018

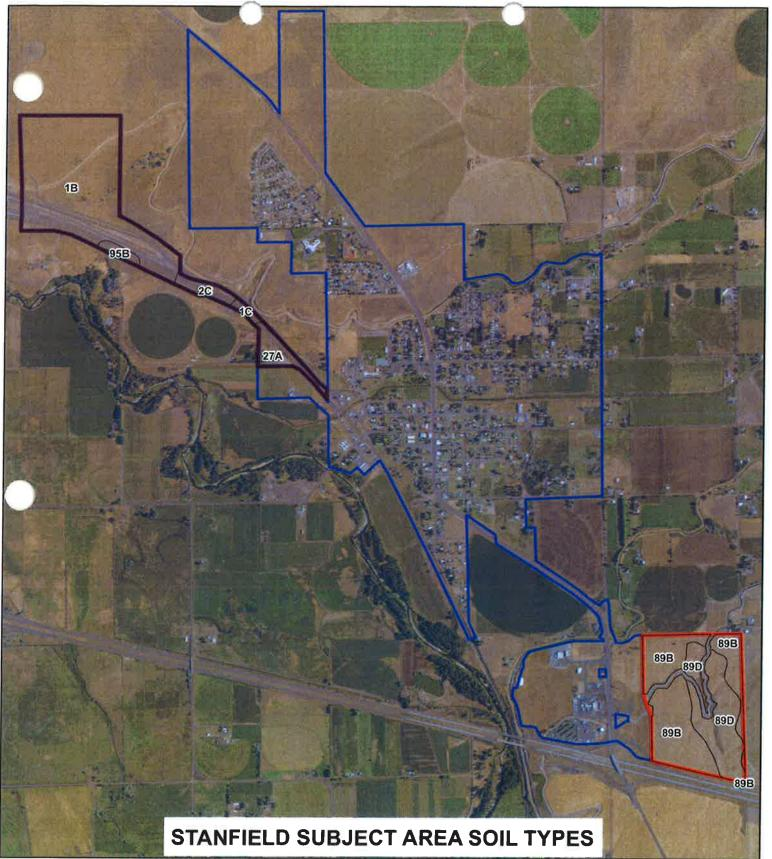




# STANFIELD AREA CURRENT ZONING MAP







	SOIL MAP	SOIL NAME	LAI	LAND CAPABILITY CLASS		
	SYMBOL	SUIL NAME				
	89B	SHANO	DRY: IVe	1	IRRIGATED: Ile	
	89D	SHANO	DRY: IVe	1	IRRIGATED: IVe	
į.,	1B	ADKINS	DRY: IVe	1	IRRIGATED: Ile	
	1C	ADKINS	DRY: IVe	1	IRRIGATED: IVe	
	27A	ESQUATZEL	DRY: Ilic	1	IRRIGATED:	
	2C	ADKINS	DRY: IVe	1	IRRIGATED: IVe	
	958	TAUNTON	DRY: Vle	1	IRRIGATED: IVe	







Feet 500 1,000 2,000 0 N

Map Disclaimer: No warranty is made by Umatilla County as to the accuracy, reliability or completeness of the data. Parcel data should be used for reference publications fray. Created by J. Polterf, Umatilla County Planning Department Created 11/5/2018



# PLAN AMENDMENT #P-123-19

# TA OPERATING LLC, APPLICANT PETRO STOPPING CENTERS LP, OWNERS

Amend the Exception for Local Access Improvements set forth in Umatilla County Ordinance 2003-09, which is a part of the County's Transportation System Plan.

# Umatilla County

Department of Land Use Planning

DIRECTOR ROBERT WALDHER

# MEMO

LAND USE PLANNING, ZONING AND PERMITTING

CODE ENFORCEMENT

SOLID WASTE COMMITTEE

SMOKE MANAGEMENT

GIS AND MAPPING

RURAL ADDRESSING

LIAISON, NATURAL RESOURCES & ENVIRONMENT TO: Umatilla County Board of Commissioners (BCC)FROM: Bob Waldher, DirectorDATE: March 12, 2019

# RE: March 20, 2019 BCC Hearing Plan Amendment, #P-123-19 Amendment of County Ordinance 2003-09 and Umatilla County TSP

# **Background Information**

The applicant, TA Operating, LLC, requests to amend County Ordinance 2003-09 and the Umatilla County Transportation System Plan (TSP), consistent with the Land Use Board of Appeals' (LUBA) opinion in *Space Age Fuel*. The attached Findings and Conclusions document includes a historical overview of the travel center project, LUBA Remand, and Ordinance 2003-09, which is included in this amendment request.

Essentially, the applicant proposes an amendment of Ordinance 2003-09 (see original ordinance attached) to adopt a new map (see 'Exhibit A' attached), amend the text of the ordinance, and include the findings supporting an amendment to the County's Transportation System Plan.

## Criteria of Approval

The criteria of approval for amendments are found in Umatilla County Development Code 152.750-152.755.

# Conclusion

The process of approval by the County involves review by the County Planning Commission with a recommendation to the Board of County Commissioners (BCC). The Planning Commission recommended approval of the request at a public hearing on February 28, 2019. The BCC must make a decision whether or not to approve amendment of the ordinance.

Staff recommends approval of the proposed amendment to Ordinance 2003-09, as it appears to be consistent with applicable law and is necessary to resolve LUBA's order on remand.

M D C O D N

Memo BCC Public Hearing – March 20, 2019

# Attachments

The following attachments have been included for review by the Board of Commissioners:

- Preliminary Findings and Conclusions
- Exhibit A Modified Access Alternative
- Original Ordinance 2003-09
- Traffic Memo

# BEFORE THE UMATILLA COUNTY BOARD OF COMMISSIONERS AND PLANNING COMMISSION PLAN AMENDMENT P-123-19

A request by TA Operating, LLC, to amend County Ordinance 2003-09 by adopting a revised local connectivity map and related text, to guide future improvements to Westland Road between Westport Lane and I-84.

APPLICANT'S PROPOSED AMENDMENT AND SUPPORTIVE FINDINGS

#### 1. Introduction

This office represents TA Operating, LLC ("TA"). TA is the successor in interest to Petro Shopping Centers ("Petro"), which received approval in 2006 to construct a travel center on its property, located at the northwest corner of the intersection of Westland Road and I-84. On January 12, 2004, the County adopted Ordinance 2003-09 ("Ord. 03-09"), which amended the County's Transportation Plan by adopting the Westland Road/I-84/I-82 Interchange Area Transportation Plan (IATP). **Exhibit 1.** The IATP refined local transportation connectivity plans in around the interchange, as explained by its introductory paragraph:

"The purpose of the Umatilla County Westland Road/1-84/1-82 Interchange Area Transportation Plan is to supplement and refine the Umatilla County Transportation System Plan in the project planning area. The goal of the project is to develop a sub-area study that addresses the specific land use and transportation issues in the Westland Road/1-84/1-82 interchange area. The result of the project will be a list of transportation improvements needed to support the 20-year employment growth in the study area and land use policy recommendations."

Ord. 03-09 also adopted an exception to the County's spacing standard for the first full local street intersection and freeway ramps, which is 1,320 feet. This standard is identical to the desired spacing for interchanges set forth in the 1999 Oregon Highway Plan. The exception, which was adopted by the County at the request of Petro, would allow TA to develop motor vehicle and truck access points somewhat closer than 1,320 feet to the I-84 ramps. The local access layout allowed by the exception was shown in a map attached to the ordinance, labeled "Figure 13." The specific terms of the exception are explained in detail below.

On December 19, 2006, Petro received conditional use approval for a proposed travel center. This approval included a truck fueling complex, truck service and repair facility, truck wash, automotive fueling station, an 18,000-square foot restaurant/retail store, 298 truck parking spaces, 215 automobile parking spaces, eight RV parking spaces, and related accessory uses and improvements. The truck fueling center, service facility, and truck wash will be located on the western portion of the property, zoned Light Industrial ("LI"), and the automotive fueling center and restaurant/retail store will be located on the eastern portion, zoned Tourist Commercial

("TC"). The truck facilities will have an access point off Westland Road separate from the automobile fueling center and restaurant/retail store. The Planning Commission approved the proposed development on January 31, 2006.

Space Age Fuels appealed the Planning Commission decision to the Board of County Commissioners (the "Board"), arguing among other things that the proposed use is a "truck stop" that is not permitted in either the LI or TC zones. The Board ultimately voted to approve the development, subject to a condition that Petro sign a development agreement obligating Petro to mitigate traffic impacts on a nearby intersection, as required by Ord. 2003-09.

Space Age appealed the CUP approval to LUBA, which rejected all of Space Age's arguments that the travel center was not permitted in the LI and TC zones. LUBA remanded the case, however, holding that a Development Agreement must be approved before the new access management standards of Ord. 2003-09 become effective. *Western Express and Space Age Fuels v. Umatilla County*, 54 Or LUBA 571, 597 (2007) ("Western Express").

After LUBA's decision, the Board approved a Development Agreement consistent with LUBA's opinion. Space Age again appealed the decision approving the Development Agreement to LUBA, arguing that the Development Agreement, which proposed a different alignment of NW Livestock Road from that shown in Ord. 2003-09, was inconsistent with that ordinance. On September 1, 2015, LUBA remanded the Development Agreement to the Board with orders to make findings addressing UCDC 152.753(B)(1) and the Development Agreement's consistency with Ord. 2003-09.

Crucially, LUBA explained that Ord. 03-09 must be amended to resolve the 2015 remand order:

"We agree with petitioner that the development agreement that was required by Paragraph 2 of Ordinance 2003-09 to make the "local access improvements outlined on Figure 13" part of the TSP is not any old development agreement. Rather, it calls for a development agreement for the improvements shown on Figure 13. Petitioner appears to be correct that the challenged development agreement calls for improvements that in some respects differ significantly from those envisioned by Ordinance No. 2003-09. We do not mean to foreclose the possibility that the county might be able to demonstrate that the improvements authorized by the disputed development agreement are consistent with those authorized by Ordinance 2003-09. But petitioner appears to be correct that at least the realignment of Livestock Road is sufficiently different from the realignment called for by Ordinance 2003-09 that Ordinance 2003-09 would first have to be amended to authorize that change. If so the county must first amend Ordinance <u>2003-09 before executing the development agreement to comply with Paragraph 2</u> of Ordinance 2003-09."

Space Age Fuel, Inc. v. Umatilla County, 72 Or LUBA 92, 100-01 (2015) ("Space Age Fuel").<sup>1</sup> Since LUBA's 2015 decision, realignment and improvements of Livestock Road has continued, making the reality on the ground somewhat inconsistent with the realignment shown on Figure 13. No party has challenged these improvements.

During discussions regarding LUBA's remand, staff requested that TA move its proposed truck entrance northward to mirror the new intersection of Westland and Livestock Roads. Such an alignment would meet the 1,320 foot minimum spacing requirement. TA does not object to doing so; however, this realignment would also be inconsistent with Figure 13, potentially worsening the error LUBA identified in its 2015 opinion. Therefore, TA proposes this amendment to adopt a new map that would (1) acknowledge the current location of Livestock Road and (2) provide for a truck/light industrial entrance directly across from the Westland/Livestock intersection.

# 2. Description of the Proposed Amendment

As explained above, Ord. 03-09 included two relevant decisions. The first was an adoption of the IATP as part of its Transportation System Plan ("TSP") and Comprehensive Plan (the "Plan"). The IATP included a proposal for the improvement of a new northerly extension of Livestock Road as a local street:



<sup>&</sup>lt;sup>1</sup> In a footnote, LUBA also explained: "The proposed realignment of Livestock Road to a point north of TA's property presumably is what eliminated the need for the four-leg intersection at the auto entrance opposite the location specified for the Livestock Road realignment shown on Figure 13 and eliminated the need for the left turn lane for southbound traffic at that entrance. The differences in Ordinance No. 2003-09 and the executed development agreement regarding Sable Road are less clear to us, but the county must consider whether that difference is sufficiently significant to require an amendment to Ordinance 2003-09 as well." *Id.* n. 9.

Second, Ord. 03-09 provided, in paragraph 2, that the TSP will be amended to allow an exception from these spacing standards if and when a development agreement between TA and the County is executed:

"At such time as a development agreement is executed with the property owner, outlining improvements and responsibilities (including realigned Livestock Road), the Umatilla County Transportation System Plan and the Umatilla County Comprehensive Plan will be amended to provide an exception to the Westland Area Plan north of I-84 to allow for local access improvements outlined in Figure 13 of Exhibit 62, with additional access on east to be granted at industrial area access."

By its own terms, Ord. 03-09 provided for an automatic amendment of the TSP if and when a development agreement is established between TA and the County. The Oregon Land Use Board of Appeals ("LUBA") interpreted this exemption as follows:

"Read literally, paragraph 2 states that the TSP and plan "will be amended" to provide for the exception to TSP standards, which certainly suggests that Ordinance 2003-09 did not actually amend the TSP and comprehensive plan to include those exceptions. Even if paragraph 2 is not read literally, and the phrase "will be amended" is understood to mean something like "will be effective," it seems clear their effectiveness as approval criteria is conditional upon execution of the development agreement."

## Western Express and Space Age Fuels v. Umatilla County, 54 Or LUBA 571, 597 (2007).

In 2017, the City approved a Goal Exception and Plan Amendment to allow construction of the Vadata, Inc. data center on land located directly east of the TA parcel. This project is accessed through a newly-paved northerly extension of Livestock Road, which TA understands will be improved to provide a new intersection with Westland Road approximately 1,550 feet north of the nearest I-84 ramp. This improvement has already been partially constructed, and we understand from County staff that the existing Livestock/Westland intersection to the south will be closed.

TA proposes that Ord. 03-09 be amended to adopt a new map ("Exhibit A") to replace Figure 13 and include the findings supporting an amendment to the County's Transportation System Plan, as well as the following text of the IATP and Ord. 03-09. **Exhibit 2**. Proposed amendments to this text are shown below.

"2. At such time as a development agreement is executed with the property owner, outlining improvements and responsibilities (including realigned Livestock Road), the <u>The</u> Umatilla County Transportation System Plan and the Umatilla County Comprehensive Plan will <u>are hereby</u> be amended to provide an exception to the Westland Area Plan north of I-84 and <u>County</u> <u>intersection spacing standards</u> to allow for local access improvements outlined in <u>Exhibit A, attached hereto</u>. Figure 13 of Exhibit 62 with additional access on east to be granted at industrial area access. Such amendment shall be deemed effective at such time as a development agreement is executed with the property owner, outlining the scope and responsibilities for the improvements shown in Exhibit A necessary to accommodate the proposed development. This exception shall not be required should a development proposal comply with the standard spacing requirements of the County Transportation System Plan.

Whatever its final form, the amendments should allow for the intersection spacing shown in Exhibit A without further amendments to the plan, made effective upon execution of a development agreement.

# 3. Proposed Findings for Plan and TSP Amendment

Ord. 03-09 already amended the Plan and TSP to allow a reduction in access spacing, and no change to the motor vehicle access point is contemplated or proposed. The purpose of this amendment is solely to move the northerly access point into conformance with the County's standard spacing requirements and clarify the current location of Livestock Road. TA provides the following findings to explain how the proposed amendment is consistent with goals and policies that would be applicable to a TSP amendment:

# a. Goals and Objectives of the Umatilla County Transportation Plan.

*A. Goal 1* – *Preserve the function, capacity, level of service and safety of the local streets, county roads and state highways.* 

# 1. Objectives.

a. Develop access management standards.

RESPONSE: The proposed amendment does not change County access management standards, although it does bring the spacing alignment contemplated in Ord. 03-09 closer to conformance with County and ODOT access management spacing standards by moving the TA Petro truck access and Livestock/Westland Road intersection past the 1320-foot minimum road spacing requirement applicable to interchanges. The County can find that this objective does not apply to the proposed amendment.

# b. Develop alternative, parallel routes.

RESPONSE: The proposed amendment does not provide an additional alternative parallel route. However, the County can find that because the proposed amendment merely acknowledges the existing location of the Westland/Livestock Road intersection and requires any future TA Petro truck access to mirror that intersection, it does not detract from this objective and is, on balance, equally supportive of it.

7

# c. Promote alternative modes of transportation.

RESPONSE: The proposed amendment does not provide an alternative mode of transportation. However, the County can find that because the proposed amendment merely acknowledges the existing location of the Westland/Livestock Road intersection and requires any future TA Petro truck access to mirror that intersection, it does not detract from this objective and is, on balance, equally supportive of it.

# *d. Promote transportation management demand management programs.*

RESPONSE: The proposed amendment does not provide a transportation demand management program. However, the County can find that because the proposed amendment merely acknowledges the existing location of the Westland/Livestock Road intersection and requires any future TA Petro truck access to mirror that intersection, it does not detract from this objective and is, on balance, equally supportive of it.

# e. Promote transportation system management.

RESPONSE: The County can find that because the proposed amendment merely acknowledges the existing location of the Westland/Livestock Road intersection and requires any future TA Petro truck access to mirror that intersection, it will improve the transportation system and therefore, is consistent with this objective.

# f. Develop procedures to minimize impacts to and protect transportation facilities, corridors, or sites during the development review process.

RESPONSE: The proposed amendment will require any new TA access point to mirror the Westland/Livestock Road intersection, which will have a more positive impact on the interchange area than would the current alignment of the truck access shown on Figure 13 of Ord. 03-09. Therefore, the County can find that the proposed amendment is consistent with this objective.

**B.** Goal 2 – Insure that the road system within the County is Adequate to Meet Public Needs, Including those of the Transportation Disadvantaged.

1. Objectives.

c. Evaluate the transportation needs and land use characteristics of the unincorporated communities within the county to insure adequate mobility for these areas.

RESPONSE: The proposed amendment will acknowledge an existing improvement—the realignment of Livestock Road—that was intended to ensure adequate and safe mobility for the unincorporated area of the County. Similarly, the amendment will require the TA Petro truck

#### schwabe.com

access to be in a location mirroring the new Westland/Livestock Road intersection, ensuring that that access will be consistent with the new intersection spacing. Therefore, the County can find that the proposed amendment is consistent with this objective.

*C. Goal 3* – Improve Coordination among the Cities of Umatilla County, the Oregon Department of Transportation (ODOT), the U.S. Forest Service (USFS), the Federal Highway Administration (FHWA) and the County.

RESPONSE: The County will provide notice of the proposed amendment to affected agencies. The proposed amendment is equally supportive of this policy.

# b. Umatilla County Westland Road / I-84 / I-82 Interchange Area Transportation Plan.

# **IATP Goals**

A. Goal 1 – Balance land use and transportation planning to develop and interchange plan that can achieve acceptable traffic operations along the area's transportation system and provide for safe access to adjacent land uses.

RESPONSE: The proposed amendment is consistent with this Goal because, by moving the intersection of Westland/Livestock Road intersection and the TA Petro truck access to the north, it will result in improved interchange operation over the intersection currently shown in Ord. 03-09.

**B.** Goal 2 – Maximize transportation management techniques in the study area to mitigate future traffic impacts generated by future developments and to minimize the necessary transportation infrastructure investment.

RESPONSE: The new Westland/Livestock Road intersection has already been improved. The new TA Petro truck access point shall be located directly across Westland Road to create a four-way intersection. The County can find that this will substantially improve turning movements and queuing over the existing access plan shown on Figure 13 because it increases the distance between this intersection and the I-84 interchange ramps.

*C. Goal 3* – Solicit significant public input throughout the study process to assure ownership of the plan by study area, stakeholders, property owners and public.

RESPONSE: The IATP was established with considerable public involvement, as explained in the IATP itself. IATP at I-12. The County can find that an additional study process is not necessary for the proposed amendment because it merely acknowledges existing transportation improvements and ensures that any future alignment of the TA Petro truck access mirrors the new Westland/Livestock Road intersection.

**D.** Goal 4 – Develop a comprehensive list of deficiencies in the project area that should be addressed by the study.

RESPONSE: A complete list of deficiencies was created for the IATP. The proposed amendment neither adds nor subtracts from that list; therefore, the County can find that it has no impact on the above policy.

*E.* Goal 5 – Develop future improvement alternatives that address short and long term capacity deficiencies, connectivity and safety around the two study interchanges and study area roadways and intersections.

RESPONSE: Ord. 03-09 and Figure 13 were developed to allow alternative access spacing. The proposed amendment preserves the existing access spacing alternative for the passenger vehicle access point to the south but moves the northerly TA truck access point northward to comply with access spacing standards. This change will improve capacity, connectivity, and safety adjacent to the I-84/Westland Road interchange by providing additional queuing space for trucks entering and exiting I-84 at interchange.

F. Goal 6 – Develop conceptual twenty year land use plans in the study area to support the traffic forecasting task and to develop a basis for a sensitivity analysis for the range of impacts that could occur in the study area.

RESPONSE: The proposed amendment does not change any existing land use plans and therefore has no effect on the above policy.

# **Oregon Highway Plan**

The Interchange Management Plan provides that, although Umatilla County does not have to strictly comply with ODOT spacing standards, it may be prudent to use policy 3C of the Oregon Highway Plan (OHP) as a guideline for the development of the Westland Road Interchange Area Transportation Plan. This proposal is consistent with a number of ODOT spacing standards as explained below:

Action 3C2 – To improve an existing interchange or construct a new interchange.

• These standards do not retroactively apply to interchanges existing prior to adoption of this Oregon Highway Plan, except or until any redevelopment, change of use or highway construction, reconstruction, or modernization project affecting these existing interchanges occur. Is the goal at that time to meet the appropriate spacing standards, if possible, but at the very least, to improve the current conditions by moving in the direction in the spacing standards;

RESPONSE: The proposed amendment is consistent with this policy because it shows how the new Westland/Livestock Road intersection meets County and ODOT spacing requirements.

• Necessary supporting improvements, such as roadway networks, channelization, medians and access control in the Interchange Management Area must be

identified in the local comprehensive plan and committed with an identified funding source, or must be in place;

RESPONSE: The proposed amendment is consistent with this policy because it accurately identifies the correct location of the Westland/Livestock Road intersection. It also demonstrates the channelization plan adjacent to that intersection.

• Access to cross streets shall be consistent with established standards for a distance on either side of the ramp connections so as to reduce conflicts and manage ramp operations;

RESPONSE: The proposed amendment is consistent with this policy because it shows how the new Westland/Livestock Road intersection meets County and ODOT spacing requirements.

• When possible, access control shall be purchased on cross roads for a minimum distance of 1,320 feet (400 meters) from a ramp intersection or the end of a free-flow ramp terminal merge lane taper.

RESPONSE: ODOT does not own and has not sought to purchase additional access control along Westland road. However, the re-aligned Westland/Livestock Road intersection will exceed the 1,320 foot spacing requirement.

<u>Action 3C3</u> – Establish criteria for when deviations to the Interchange Access Management Spacing Standards may be considered. The kinds of considerations likely to be included are:

- Location of existing parallel roadways;
- Use of traffic controls;
- Potential queuing, increase delays and safety impacts; and
- Possible use of non-traversal medians for right-in right-out movements.

RESPONSE: The proposed amendment does not request an additional deviation from Access Management Spacing Standards beyond that already approved as part of Ord. 03-09. In fact, it removes the need for a deviation for the TA Petro truck access point, while leaving in place the existing deviation allowance for the passenger vehicle access.

<u>Action 3C4</u> – When new approach roads or intersections are planned or constructed near existing interchanges, property is redeveloped or there is a change of use, wherever possible, the following access spacing and operation standards should be applied within the Interchange Access Management Area (measurements are from ramp intersection or the end of a free-flow ramp terminal merge lane taper).

• Approach roads on the crossroads at no closer than 750 feet (230 meters), and between 750 feet (230 meters) and 1,320 feet (400 meters) shall be limited to right-in right-out. This may require construction of a non-traversable median or median barrier.

The full intersection on a crossroad shall be no closer than 1,320 feet (400

meters).

RESPONSE: The proposed amendment is consistent with these policies because it acknowledges the County's reconstruction of Livestock Road in an alignment consistent with current ODOT spacing standards. In particular, the amendment acknowledges the fact that the new intersection of Westland Road and Livestock Road has been relocated to the north more than 1,320 feet and is, therefore, more consistent with ODOT spacing standards than the previous exception scheme identified in Ordinance 03-09.

# c. Statewide Planning Goal 12

Post-acknowledgement plan amendments to a local government transportation plan must be consistent with OAR 660-012-0060, commonly known as the "Transportation Planning Rule" ("TPR"). The essential function of the TPR is to determine whether a proposed amendment will have a "significant effect" on an existing or planned transportation facility. The relevant provisions of the TPR are addressed below.

# 660-012-0060

# Plan and Land Use Regulation Amendments

(1) If an amendment to a functional plan, an acknowledged comprehensive plan, or a land use regulation (including a zoning map) would significantly affect an existing or planned transportation facility, then the local government must put in place measures as provided in section (2) of this rule, unless the amendment is allowed under section (3), (9) or (10) of this rule.

RESPONSE: The proposed amendment concerns two existing transportation facilities: Westland Road and Livestock Road. The location shown for the new TA Petro truck access is not a "planned transportation facility" because it is located on private land, would serve only a private development, and is not publicly funded. Therefore, the County can find that the TPR applies to the existing alignments of Westland Road and Livestock Road.

A plan or land use regulation amendment significantly affects a transportation facility if it would:

(a) Change the functional classification of an existing or planned transportation facility (exclusive of correction of map errors in an adopted plan);

RESPONSE: Westland Road is designated as a Rural Major Collector and the proposed amendment would not change that designation. Livestock Road is designated as Local Street,

and the proposed amendment, while it acknowledges Livestock Road's realignment, does not change its functional classification.

# (b) Change standards implementing a functional classification system; or

RESPONSE: The proposed amendment adopts a new map showing where Westland Road has been realigned and consequential traffic control elements that will allow that intersection to function if and when additional development in the vicinity increase trips on the transportation system.

(c) Result in any of the effects listed in paragraphs (A) through (C) of this subsection based on projected conditions measured at the end of the planning period identified in the adopted TSP. As part of evaluating projected conditions, the amount of traffic projected to be generated within the area of the amendment may be reduced if the amendment includes an enforceable, ongoing requirement that would demonstrably limit traffic generation, including, but not limited to, transportation demand management. This reduction may diminish or completely eliminate the significant effect of the amendment.

(A) Types or levels of travel or access that are inconsistent with the functional classification of an existing or planned transportation facility;

RESPONSE: The IATP assumes that the TA Petro parcel will be developed with approximately 10,000 sq. ft. of retail uses and approximately 450,000 sq. ft. of industrial uses under a worstcase scenario. The proposed amendment neither re-zones this parcel nor approves a specific development proposal for it. The proposed amendment increases the spacing between the TA Petro truck access point and the I-84 interchange ramps, and does not allow an additional access beyond the number contemplated in the IATP. Therefore, the County can find that the proposed amendment will not result in "types or levels of travel or access" that are inconsistent with the functional classification of Westland or Livestock Road.

(B) Degrade the performance of an existing or planned transportation facility such that it would not meet the performance standards identified in the TSP or comprehensive plan; or

RESPONSE: The County can find that recognizing the compliance of the Westland Road/Livestock Road intersection with the County's spacing standards will provide equal or better performance on both of those roadways, as explained by the enclosed memorandum from Kittelson & Assoc. **Exhibit 3.** 

# (C) Degrade the performance of an existing or planned transportation facility that is otherwise projected to not meet the performance standards identified in the TSP or comprehensive plan.

RESPONSE: The previous location of the Westland Road/Livestock Road intersection was not projected to fail County performance standards. This section does not apply.

# (4) Determinations under sections (1)–(3) of this rule shall be coordinated with affected transportation facility and service providers and other affected local governments.

RESPONSE: The proposed amendment affects only the transportation system in unincorporated Umatilla County. The County should provide notice of the proposed amendment to ODOT, which should be allowed to provide comments, because it will increase the existing and planned spacing between Livestock Road and the TA Petro truck access, and the I-84 interchange ramps.

# d. Other Statewide Planning Goals

# i. Goal 1 - Citizen Involvement

RESPONSE: The County can find that is has a complete citizen involvement program in its acknowledged Plan and land use regulations and that the procedures for post-acknowledgement plan amendments are set forth in ORS 197.610–620 and ORS 197.763. The County can find that this proposal's conformance with these citizen involvement procedures ensures its compliance with Goal 1.

# ii. Goals 2 – Land Use Planning

RESPONSE: The County can find that this amendment proposal is consistent with Goal 2 because it is consistent with the County's Comprehensive Plan and TSP, and Kittelson's supporting analysis (**Exhibit 3**) constitutes an "adequate factual base" supporting the amendment.

# iii. Goal 3 – Agricultural Lands

RESPONSE: The County can find that goal does not apply because the proposed amendment does not affect an agricultural land, nor does it change the functional classification of a rural roadway.

# iv. Goal 4 - Forest Lands

RESPONSE: The County can find that this goal does not apply because the proposed amendment does not affect designated forest lands.

# v. Goal 5 – Open Spaces, Scenic and Historic Areas and Natural Resources

RESPONSE: The County can find that this goal does not apply because there are no Goal 5 resources identified within the area shown by proposed Exhibit A.

# vi. Goal 6 – Air, Water and Land Resource Quality

RESPONSE: The County can find that this goal does not apply because there is no evidence that the proposed amendment will have any adverse impact on air, water, or land resource quality.

Goal 6 only requires that it is reasonable to expect that federal and/or state permits associated with the improvements contemplated by the proposed amendment can be obtained. There is no evidence that necessary permits cannot be obtained for construction of the proposed improvements.

# vii. Goal 7 - Natural Hazards

RESPONSE: The County can find that this Goal does not apply because there are no natural hazards present within the area shown by proposed Exhibit A.

# viii. Goal 8 – Recreation

RESPONSE: The County can find that this Goal does not apply because the proposed amendment does not affect a recreational resource.

# ix. Goals 9 - Economy of State

RESPONSE: The County can find that the proposed amendment furthers Goal 9 because it will facilitate development of vacant land near an important interchange, increasing the availability of goods and services for the travelling public and related employment.

# x. Goal 10 – Housing

RESPONSE: The County can find that this goal does not apply because it will not affect the supply of land for housing.

## xi. Goal 11 – Public Facilities and Services

RESPONSE: The County can find that this goal does not apply because it addresses public services other than transportation.

## xii. Goal 12 - Transportation

RESPONSE: The Requirements of Goal 12 are addressed in detail above. For those reason, the County can find that the proposed amendment furthers Goal 12.

# xiii. Goal 13 - Energy

RESPONSE: Goal 13 is a planning goal that does not apply directly to transportation planning. The only Goal 13 guideline that has any bearing on transportation planning is Guideline 3, which states that "[1]and use planning should, to the maximum extent possible, combine increasing density gradients along high capacity transportation corridors." The proposed amendment is not directed at residential development; therefore the County can find that Goal 13 does not apply. Even if Goal 13 did apply, the County can find that it requires energy conservation based on "sound economic principles" and that on balance, the Goal 9 benefits provided by future development of TA's property and the Goal 12 benefits of better intersection spacing outweigh

any potential increases in energy consumption created by development of surrounding lands or increased traffic.

#### xiv. Goal 14 – Urbanization

RESPONSE: The County can find that this Goal does not apply because the proposed amendment will not change any zoning, adopt a Goal exception, or amend an urban growth boundary.

# xv. Goals 15 – 19

RESPONSE: These goals protect the Willamette River and coastal resources. They do not apply to the proposed amendment.

#### 4. Conclusion

As demonstrated above, the proposed amendment is consistent with applicable law and is necessary to resolve LUBA's order on remand. For these reasons, the County should adopt the proposed amendment.

#### **DECISION**

Based upon the foregoing Findings of Fact and Conclusions of Law, where it has been demonstrated the request is necessary to resolve Land Use Board of Appeal's order on remand, the applicant's request is approved.

DATED this \_\_\_\_\_ day of \_\_\_\_\_, 20\_\_\_\_

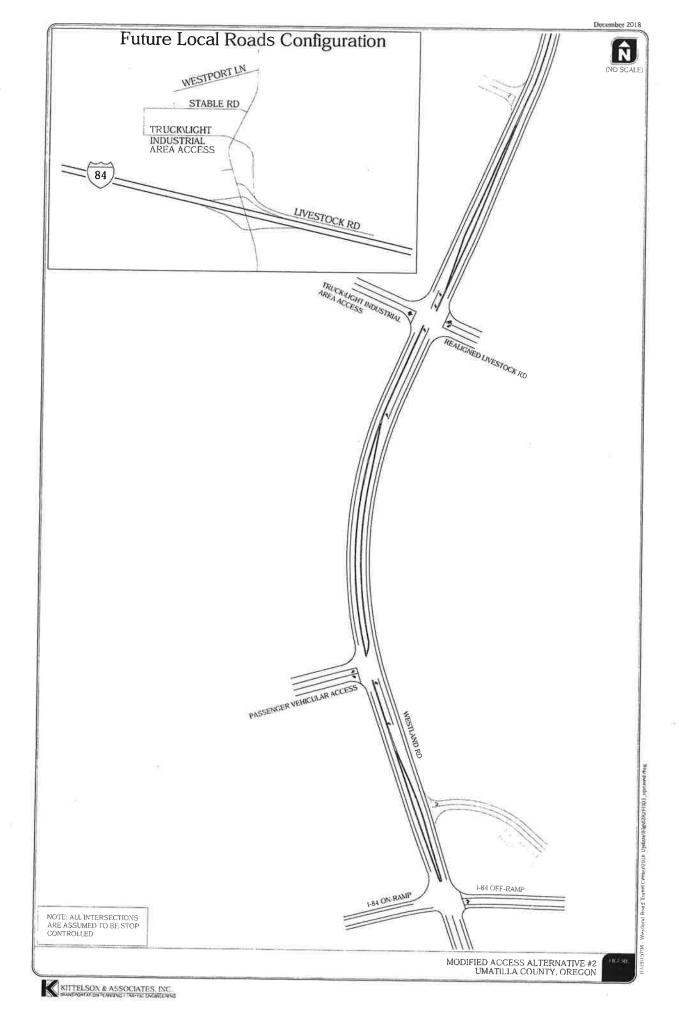
UMATILLA COUNTY BOARD OF COMMISSIONERS

William J. Elfering, Commissioner

John Shafer, Commissioner

George L. Murdock, Commissioner

PDX\112921\175043\GST\24390490.1



	2	

#### THE BOARD OF COMMISSIONERS OF UMATILLA COUNTY

#### STATE OF OREGON

In the Matter of Amending Umatilla County Transportation System Plan and Comprehensive Plan for Westland Road/I-84/ I-82 Interchange Area

ORDINANCE NO. 2003-09

WHEREAS pursuant to Chapter 660, Division 12, of the Oregon Administrative Rules, and specifically OAR 660-12-0045, Umatilla County, as part of its Comprehensive Plan, adopted by Ordinance No. 2003-03, a Transportation System Plan for Umatilla County; and

WHEREAS the Umatilla County Transportation System Plan ("TSP") is to guide the management of existing transportation facilities and the design and the implementation of future facilities for the next 20 years; and

WHEREAS Umatilla County identified the area of Westland Road/I-84/I-82 for further study and transportation planning;

WHEREAS Umatilla County received a Transportation and Growth Management (TGM) Grant to complete a transportation plan study and proposal for the Westland Road/I-84/I-82 interchange area; and

WHEREAS input from the property owners in the study area, local stakeholders, members of the Planning Commission and Board of Commissioners, was requested and received, in a study and plan for the area; and

WHEREAS the study resulted in a proposed amendment to the TSP to include the Westland Road/I-84/I-82 Interchange Area Transportation Plan to address traffic impacts, access management issues and potential transportation infrastructure investment requirements created by existing and future land use developments within the area bordered by the Westland Road/Agnew Road intersection on the north, the Umatilla River and Cottonwood Bend Road to the east, Noble Road on the south and I-82 on the west, encompassing an area of approximately 640 acres; and

WHEREAS the Westland Road/I-84/I-82 Interchange Area Transportation Plan was presented at a workshop before the

ORDINANCE NO. 2003-09 - Page 1 of 3

Umatilla County Planning Commission on May 29, 2003, and public hearings before the Planning Commission were held on June 26, 2003, and August 28, 2003; and

WHEREAS the Umatilla County Planning Commission recommended to the Board of Commissioners approval of the study and amendment to the TSP and the Comprehensive Plan; and

WHEREAS on June 30, 2003, a public hearing was held by the Board of Commissioners to hear the Westland Road/I-84/I-82 Interchange Area Transportation Plan and to consider the amendment to the TSP, and the hearing was continued to September 22, 2003, December 3, 2003, and January 12, 2004; and

WHEREAS on January 12, 2004, the Board of Commissioners closed public testimony and voted to accept the Umatilla County Westland Road/I-84/I-82 Interchange Area Transportation Plan prepared by H. Lee & Associates, dated August 28, 2003, identified as Exhibit 53, with two changes; and

WHEREAS a change to the Plan to allow for an exception area to the TSP standards for the area North of the intersection was accepted by the Board of Commissioner on a 3-0 vote, to incorporate the proposed Petro/Kittleson Plan outlined in Figure 13 of Exhibit 62, with an added east entrance at the Truck/light industrial area access; and

WHEREAS a change to the Plan to allow for a hardship variance to the TSP standards for the area South of the intersection was accepted by the Board of Commissioner on a 2-1 vote, to incorporate the Kittleson proposal outlined in Figure 1C of Exhibit 59.

NOW, THEREFORE the Board of Commissioners of Umatilla County ordains as follows:

1. The Westland Road/I-84/I-82 Interchange Area Transportation Plan is accepted and adopted, and the Umatilla County Transportation System Plan and the Umatilla County Comprehensive Plan are amended to include the Interchange Area Transportation Plan. A copy of the Interchange Area Transportation Plan is attached to this ordinance and incorporated by this reference.

2. At such time as a development agreement is executed with the property owner, outlining improvements and responsibilities (including realigned Livestock Road), the Umatilla County

ORDINANCE NO. 2003-09 - Page 2 of 3

20

Transportation System Plan and the Umatilla County Comprehensive Plan will be amended to provide an exception to the Westland Area Plan north of I-84 to allow for local access improvements outlined in Figure 13 of Exhibit 62, with additional access on east to be granted at industrial area access.

3. A hardship variance to the TSP standards for the area South of the intersection is granted, to incorporate the Kittleson proposal outlined in Figure 1C of Exhibit 59.

DATED this 12th day of January, 2004.

UMATILLA COUNTY BOARD OF COMMISSIONERS

Dennis D. Doherty, Chair

Holeman, Commissioner

¢

William S. Hansell, Commissioner

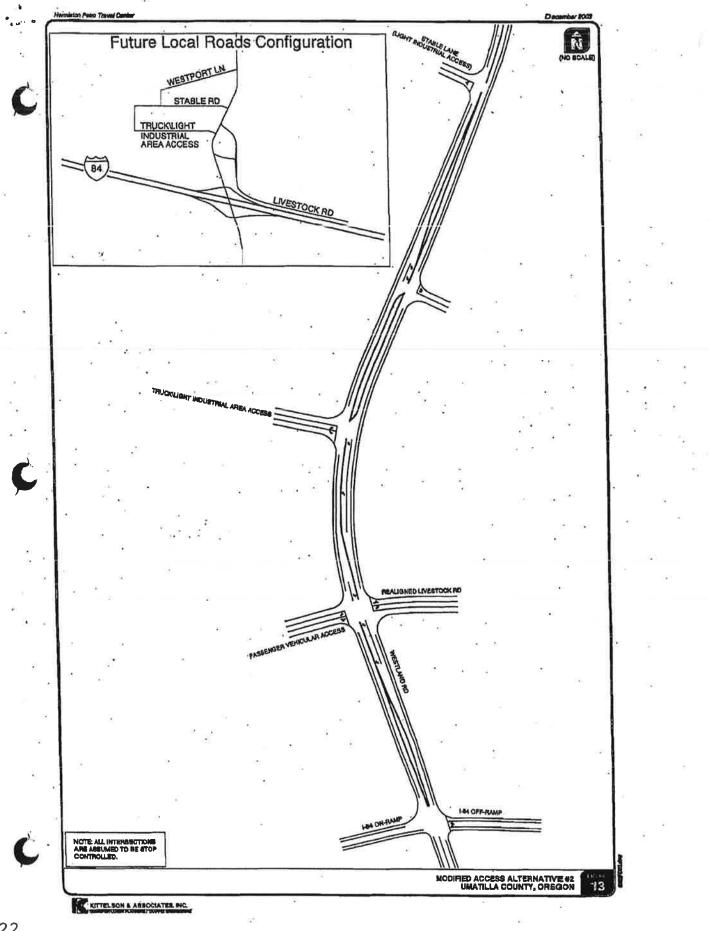
ATTEST : OFFICE OF COUNTY RECORDS

Records Officer





ORDINANCE NO. 2003-09 - Page 3 of 3



.



503 228 5230 503 273 8169

# MEMORANDUM

Date	October 23, 2018	Project #: 19796
To	Robert Waldher and Tom Fellows	STERED PROFESSION
Cr*	Umatilla County, Oregon Garrett H. Stephenson, Schwabe Williamson & Wyatt	OREGON
Hom.	Patrick Marnell, PE & Chris Brehmer, PE	Pr Stor 13, 2019 5
Project	Westland Road TA Travel Center	TCH STANLEY WAT
Subject -	Potential Livestock Road/Westland Road Intersection Relocation	EXPIRES: 12/31/2018

This memorandum summarizes benefits associated with a potential relocation of the existing Livestock Road/Westland Road intersection to a location farther north along Westland Road. The benefits realized directly relate to improved access management as described in detail below. For reference, Exhibit 1 illustrates the existing alignment of Livestock Road and a potential realignment that would combine the Livestock Road/Westland Road intersection with an existing private access.



Exhibit 1: Existing and Proposed Livestock Road/Westland Road Intersection Location

# BACKGROUND INFORMATION

Umatilla County and the Oregon Department of Transportation (ODOT) have each identified access management techniques and requirements to guide public roadway design as well as access to private properties. Generally speaking, access management can be described as a process by which jurisdictions can manage congestion, reduce crash rates, and preserve the capacity of major roadways. While there are several access management strategies, one of the simplest techniques is simply increasing the spacing between interchanges and adjacent intersections (Reference 1).

Locations where roadways cross, merge, or diverge result in one or more conflict points. Locations with higher numbers of conflict points are more complex for drivers to navigate than

locations with lower numbers of conflict point. In general, the potential for crashes increases as the number of conflict points at a given location increases.

By increasing the distance between adjacent intersections or interchanges, conflict points can be physically separated, creating a transportation system that is less complex for drivers to navigate. The separation of conflict points and reduction in complexity typically results in lower crash rates and greater efficiency for the system.

## ODOT AND COUNTY ACCESS SPACING STANDARDS

ODOT standards identify minimum spacing requirements between freeway interchange ramp terminals and adjacent intersections. Where new intersections are planned, ODOT's standard is to locate full-access intersections a minimum of 1,320 feet (1/4 mile) from adjacent ramp terminals (Oregon Administrative Rule 734-051-4020).

When modifying existing intersections that are located closer than the 1,320 feet spacing standard, ODOT's access management strategy is to "meet the appropriate spacing standards, if possible, but at the very least to improve current conditions by moving in the direction of the access management standards" (Action 3A.2 of the 1999 Oregon Highway Plan - Reference 2).

The Umatilla County Transportation System Plan (TSP - Reference 3) identifies both roadway functional classification and a corresponding access spacing standard. Table 7-2 of the TSP identifies Westland Road as a Major Collector (Livestock Road is not listed in the table). TSP Table 7-5 identifies recommended access management standards and, for major collectors, lists a ¼ mile spacing goal for public roads and 500-foot goal for private drives. TSP Table 7-6 provides minimum access spacing standards for two-lane County crossroads at interchanges that supersede the standards in TSP Table 7-5. The County standards in Table 7-5 are consistent with ODOT standards and seek a minimum ¼ mile spacing goal for public roads and no access allowed within 1,320 feet of the ramp terminals.

## POTENTIAL LIVESTOCK ROAD REALIGNMENT IMPLICATIONS

The existing Livestock Road/Westland Road intersection is located approximately 220 feet north of the Westland Road/I-84 Westbound Ramp, well short of the desired 1,320 foot County and ODOT minimum access spacing. The proposed intersection realignment to the new location shown in Exhibit 1 would situate the intersection roughly 1,500 feet north of the Westland Road/I-84 Westbound Ramp.

The proposed new location would comply with (and exceed) both Umatilla County and ODOT access spacing goals for Westland Road. From general access management experience, the relocation can be anticipated to result in lower crash rates and greater through movement efficiency along Westland Road. Key benefits of the potential relocation Livestock Road/Westland Road intersection include:

Satisfaction of County TSP and ODOT minimum access spacing requirements;

- Greater separation of conflicts points at the I-84 interchange ramp terminal and Livestock Road/Westland Road intersection;
  - The increased separation should be especially beneficial in terms of improving interaction between westbound left-turning truck and agricultural equipment on NW Livestock Road (involving large vehicles that must accelerate from a stopped condition while beginning to climb an uphill grade) and northbound Westland Road traffic traveling from or through the I-84 Westbound Ramp.
- A reduction in the existing number of conflict points along the subject segment of Westland Road as a function of combining the Livestock Road/Westland Road intersection with an existing driveway;
- Improved Livestock Road westbound approach geometry to Westland Road (reduced horizontal approach curvature and intersection skew as well as reduced vertical grades on Westland Road that impact acceleration as compared to the current location); and
- Increased intersection sight distance facing to the left on Livestock Road approaching Westland Road (due to increased separation from the I-84 interchange and the vertical curve of the Westland Road bridge structure over I-84).

In closing, the proposed realignment of Livestock Road is anticipated to enhance safety and efficiency along Westland Road. Further, the proposed realignment in not anticipated to cause significant adverse effects on the existing or planned transportation system. Please contact us if you have questions or if you would like to discuss further.

#### REFERENCES

- **1.** National Cooperative Highway Research Program Synthesis 332: Access Management on Crossroads in the Vicinity of Interchanges, Transportation Research Board, 2004.
- 2. 1999 Oregon Highway Plan (including amendments November 1999 through May 2015), Oregon Department of Transportation, 2015.
- 3. Umatilla County Transportation System Plan, Umatilla County, 2002.

26

ŝ

# **DRAFT MINUTES**

# TEXT AMENDMENT #T-19-078, PLAN AMENDMENT #P-122-19 & ZONING MAP AMENDMENT #Z-313-19

Co-adopt City of Stanfield Urban Growth Boundary Adjustment

-AND-

# PLAN AMENDMENT #P-123-19

Amend the Exception for Local Access Improvements set forth in Umatilla County Ordinance 2003-09, which Ordinance is a part of the County's Transportation System Plan

# PLANNING COMMISSION HEARING February 28, 2019

#### DRAFT MINUTES UMATILLA COUNTY PLANNING COMMISSION Meeting of Thursday, February 28, 2019, 6:30 p.m. Umatilla County Justice Center, Media Room, 4700 NW Pioneer Place, Pendleton, OR

** ** ** ** ** ** **	אים
COMMISSIONERS	
PRESENT:	Suni Danforth, Chair, Gary Rhinhart, Vice Chair, Hoot Royer, Jon Salter
	(Attended via Phone) Molly Tucker Hasenbank, Tami Green
<b>ABSENT:</b>	Tammie Williams, Cecil Thorne, Don Wysocki
STAFF:	Bob Waldher, Planning Director; Carol Johnson, Senior Planner; Doug Olsen, County
	Counselor; Elizabeth Ridley, Planner/GIS; Tierney Dutcher, Administrative Assistant

#### CALL TO ORDER

Chair Danforth called the meeting to order at 6:30 p.m. and read the Opening Statement.

### CONTINUED HEARING

# <u>COUNTY TEXT AMENDMENT #T-19-078, PLAN AMENDMENT #P-122-19, & ZONING</u> <u>MAP AMENDMENT #Z-313-19, to Co-adopt City of Stanfield Urban Growth Boundary (UGB)</u> <u>Adjustment.</u>

The City of Stanfield requests the County co-adopt a proposed change to the city's UGB that would remove 110 acres of industrial land and 28 acres of open space from within the UGB and replace it with 110 acres of land to be rezoned from Exclusive Farm Use (EFU) to City Industrial, and annexed into the City. The criteria of approval are found in Umatilla County Development Code 152.750-152.755 and the Joint Management Agreement between the City and County.

#### **STAFF REPORT**

Robert Waldher, Planning Director, stated that this is a continued hearing due to weather conditions on February 13<sup>th</sup>, 2019. We had scheduled a joint hearing with the City of Stanfield Planning Commission. The City of Stanfield requests that the County co-adopt a proposed change to the City's UGB. The change would remove land from the UGB located along the west boundary of the City's UGB. Mr. Waldher projected a map (included in Commissioner's packets) to demonstrate that the request includes adding an equal amount of land to the UGB from the southeast side of the City. Mr. Waldher stated that the proposal will remove 110 acres of industrial land and 28 acres of open space from within the UGB and replace it with 110 acres of land to be rezoned from EFU to City Industrial, and annexed into the City.

Mr. Waldher stated that the UGB amendment is requested to support efforts to make the City Industrial Zone property more attractive to industrial site selectors and the industries they represent. Additionally, they will provide the City of Stanfield with large industrial parcels that are located closer to city utilities and ready for development. As part of the Joint Management Agreement (JMA) with

the City of Stanfield, the Planning Commission is asked to make a recommendation to the Board of County Commissioners (BCC) on co-adoption of the changes.

Mr. Walder stated that Mr. Blair Larson, Stanfield City Manager, was unable to attend this hearing this evening. However, Mr. Waldher attended the City's Planning Commission hearing on February 13<sup>th</sup>, 2019 where they unanimously voted to make a recommendation to the City Council to approve the co-adoption. There was no opposition the request at the hearing and the public participation period has ended. The co-adoption request will go for a second reading on March 5<sup>th</sup>, 2019.

Commissioner Rhinhart asked if the State of Oregon has minimum requirements for designated open space in the UGB. Mr. Waldher stated that he is not sure about state requirements for open space. He explained that the land received an open space designation because it is not suitable for any development. Commissioner Rhinhart asked if the parcels that will be added to the UGB have irrigation. Mr. Waldher stated that they do not have any record of the property having water rights. He added that when proposals like this are brought before the State they are expected to include information showing that the property being added and the property being removed have similar soil types. These properties have similar soils and they are not high-value.

Chair Danforth called for any abstentions, bias, conflicts of interest, declarations of ex-parte contact or objections to jurisdiction. There were none.

#### TESTIMONY

**Support Testimony:** Arthur Prior, 32327 Oregon Trail Rd., Echo, Oregon. Mr. Prior stated that he is the owner of Windblown Ranch and would like to add his support of the change. Commissioner Rhinhart asked if he initially approached the City with this request, or if the City initiated this UGB change. Mr. Prior stated that he has had communication with Stanfield City Manager, Blair Larson for the past 6 years regarding this request. He said the City of Stanfield brainstormed and came up with this plan and he feels it would be a benefit to him.

Public Agencies: No additional comments.

Chair Danforth closed the hearing for deliberation

#### **DELIBERATION & DECISION**

Commissioner Rhinhart made a motion to recommend approval to the Board of Commissioners for Umatilla County Text Amendment #T-19-078, Plan Amendment #P-122-19 and Zoning Map Amendment #Z-313-19 to co-adopt the City of Stanfield UGB Amendment. Commissioner Salter seconded the motion. Motion passed with a vote of 6:0.

#### **NEW HEARING**

# PLAN AMENDMENT #P-123-19, to amend the Exception for Local Access Improvements set forth in Umatilla County Ordinance 2003-09, which Ordinance is a part of the County's Transportation System Plan.

The applicant, TA Operating, LLC, requests to amend County Ordinance 2003-09 and the Umatilla County Transportation System Plan, consistent with the Land Use Board of Appeals' opinion on Space Age Fuel. The proposed amendment addresses concerns found in Express and Space Age Fuels v. Umatilla County, 54 Or LUBA 571,597 (2007) and Space Age Fuel, Inc. v. Umatilla County, 72 Or LUBA 92, 100-01 (2015). The criteria of approval for amendments are found in Umatilla County Development Code (UCDC) 152.750-152.755.

Chair Danforth read the Opening Statement and called for any abstentions, bias, conflicts of interest, declarations of ex-parte contact or objections to jurisdiction. There were none.

#### **STAFF REPORT**

Robert Waldher, Planning Director, stated that the Applicant, TA Operating LLC, requests to amend County Ordinance 2003-09 in the Umatilla County Transportation System Plan (TSP). The travel center was approved in 2006 for the property located at the northwest intersection of Westland Road and Interstate 84. Subsequently, the Planning Commission approved the request on January 31, 2006. The decision was appealed to the BCC, but the Board ultimately approved the development subject to conditions that Petro sign a Development Agreement obligating Petro to mitigate traffic impacts on nearby intersections. Space Age Fuel submitted an appeal for the Conditional Use Permit to the State of Oregon Land Use Board of Appeals (LUBA). The case was remanded back to the County because it was determined that a Development Agreement must be approved before the new access management standards of Ordinance 2003-09 become effective. After LUBA's determination, the BCC approved a Development Agreement proposed a different alignment of Northwest Livestock Road from that shown in Ordinance 2003-09. On September 1, 2015 LUBA remanded the Development Agreement to the BCC with orders to make findings addressing UCDC 152.753(B)(1) and the Development Agreement's consistency with Ordinance 2003-09.

Mr. Waldher referred to the Future Local Roads Configuration map on page 17 of the Commissioner Packets and explained that Livestock Road is proposed to be realigned. The intersection of Livestock and Westland Road would be used as the truck entrance for the truck stop.

Mr. Waldher stated that Staff recommendation is to approve the proposed amendment to Ordinance 2003-09 because it appears to be applicable with land use law. Additionally, the amendment is necessary to resolve LUBA's remand. The Planning Commission is tasked with making a recommendation to the BCC regarding amendment of Text Ordinance 2003-09 including findings supporting an amendment to Umatilla County's TSP and adopt a new map.

Commissioner Rhinhart stated that he believes there will be push back from land owners in attempting to realign Livestock Road. Mr. Waldher stated that he has consulted with the Umatilla County Public Works Director, Tom Fellows, and he supports the amendment. Livestock Road will be improved and the intersection will be moved further away from the interchange coming off of Interstate 84 which will help avoid stacking of vehicles at that location. Commissioner Rhinhart asked if these changes will have an effect on Lamb Road, to the north. Mr. Waldher stated that he is not aware of any change that will be made to Lamb Road. County Counselor, Doug Olsen, stated that when this development was originally proposed in 2006 there was not much development to the north and there was concern about the Lamb Road intersection. Today, that has changed and there is a lot more development in the area so some of the decisions made at that time are no longer applicable.

#### TESTIMONY

**<u>Applicant Testimony:</u>** Garrett Stephenson, Attorney, Schwabe, Williamson & Wyatt, 1211 SW 5<sup>th</sup> Avenue, Suite #1900, Portland, Oregon. Mr. Stephenson stated that he is an attorney representing TA Operating, LLC. He stated that there are two LUBA remands to address in this request. As the development needs in the area have changed over time the maps no longer match up. He stated that this amendment will benefit the County because it will force an update to the County TSP and therefore, better reflect what exists at the location today.

Mr. Stephenson stated that the goal for the hearing tonight is not to resolve the LUBA remands. The applicant will appear before the Planning Commission at a later date with a site plan and remand application. LUBA requires that the map and Text Ordinance 2003-09 be amended in order for the project to be approved. Approval of this request will allow for TA Operating to move forward in the LUBA process.

**Support Testimony:** Chris Brehner, Engineer, Kittelson & Associates, Inc., 851 SW 6<sup>th</sup> Avenue, Suite #600, Portland, Oregon. Mr. Brehner stated that he has been assisting with the transportation side of the request. He believes that the decision to change the map and allow for the realignment of Livestock Road up to the new connection is something the County should pursue regardless of the TA Operating project. The new alignment will allow vehicles to move in and out of the area in a safer way.

**Neutral Testimony:** Jayne and Terry Clarke, 1325 NW Horn Avenue, Pendleton, Oregon. Mr. Rhinhart stated that he is neutral on this issue. Mr. Clarke stated that they represent JTJ Enterprises, LLC, an adjacent property owner, as well as Pioneer Asphalt, Inc., which uses NW Livestock Road. His biggest concern is how this may impact his business. He stated that the realignment of NW Livestock Road will add a quarter mile to the haul off their property. In the spring and fall months they make approximately 200-300 trips daily so this will create an additional expense. They are willing to look past the additional expense associated with the change but they don't want to bear the cost in improving NW Livestock road. He believes the financial burden should be put on the developer. Mr. Olsen stated that there has been no mention of surrounding property owners being involved with improvement of the road. Mr. Clarke asked for some reassurance that he will not be responsible. Mr.

Olsen stated that there has been no mention of moving toward creating a Local Improvement District. He added that if they do in the future it would be required to go to public hearing and the Clarkes would have an opportunity to express opposition at that time.

**<u>Applicant Rebuttal:</u>** Garrett Stephenson, Attorney, Schwabe, Williamson & Wyatt, 1211 SW 5<sup>th</sup> Avenue, Suite #1900, Portland, Oregon. Mr. Stephenson stated that he understands the Clarke's concern, but does not believe this map change will change the funding structure. He stated that the funding will be embodied in the requirement for the Development Agreement. Additionally, he believes the Development Agreement previously adopted by the County is more like this new map in terms of requirements for TA Operating.

Public Agencies: No additional comments.

Chair Danforth closed the hearing for deliberation.

#### **DELIBERATION & DECISION**

Chair Danforth stated that she feels this request is somewhat of a LUBA housekeeping issue before handling the matter of the LUBA decisions. She believes the goal is to get all parties on the same page and using the same map. She stated that she is happy the Clarkes have come to make their concerns known. Commissioners Tucker Hasenbank and Green both agreed it was good that the Clarkes were able to attend the hearing and express their opinion. Commissioner Rhinhart moved to recommend approval of Umatilla County Plan Amendment #P-123-19, to amend the Exception for Local Access Improvements set forth in Umatilla County Ordinance 2003-09, to the Board of County Commissioners. Commissioner Royer seconded the motion. Motion passed with a vote of 6:0.

## **NEW HEARING**

#### **UMATILLA COUNTY DEVELOPMENT CODE UPDATES, TEXT AMENDMENT #T-19-079.**

- 1. Update Chapter Title UCDC Section 152.001
- 2. Update and Add to Definition Section 152.003
- 3. Clarify Statutory Provision Chapter Citing Section 152.004
- 4. Clarify Fence Section 152.019
- 5. Add Barnhart IAMP to Section 152.019
- 6. Update Dimensional Standards Section 152.119
- Clarify Rural Residential Limitations for poultry Sections 152.133(B), 152.158(B), 152.163(B) and 152.338(B)
- Update Rural Residential Height Limitations Sections 152.134 (C)(2), 152.159(C)(2), 152.164(C)(2) and 152.339(C)(2)
- 9. Update Residential Forest Zones Sections 152.171, 152.216 and 152.231
- 10. Update AR Overlay Zone 152.486
- 11. Clarify Subdivision and Land Partition Replats Section 152.695

- 12. Clarify Classification of Land Division Types Section 152.643
- 13. Update Required Survey Section 152.644
- 14. Update Delegation of Authority for Land Divisions, Section 152.645
- 15. Update Land Division Types Section 152.646
- 16. Update Property Line Adjustment Procedure Section 152.724
- 17. Update Temporary Hardship Homes Section 152.576
- 18. Update Churches Conditional Use Section 152.617(K)
- 19. Renumber Road Standard Section 152.648
- 20. Remove Duplicate Variance Section in UCDC 152.651
- 21. Clarify Language for the Type I Land Division Section 152.665
- 22. Clarify Type I Land Division Tentative Plan Contents Section 152.666
- 23. Clarify Type I Land Division Approval Section 152.667
- 24. Clarify Type I Land Division Hearing Section UCDC 152.668
- 25. Update Type I Land Division Final Plat Section 152.699
- 26. Update Type II Land Division Standards Section 152.684
- 27. Update Type II Land Division Final Plat Section 152.686
- 28. Update Property Line Adjustment Standards Section 152.722
- 29. Update Property Line Adjustment Procedures upon Approval Section 152.724
- 30. Remove unused Type VI Land Division Sections 152.725 152.739
- 31. Relocate Corrections and Amendments to Plats to Section 152.725

Chair Danforth read the Opening Statement and called for any abstentions, bias, conflicts of interest, declarations of ex-parte contact or objections to jurisdiction. There were none.

#### **STAFF REPORT**

Carol Johnson, Senior Planner, stated that while processing applications and reading through the Development Code staff sometimes comes across language that no longer makes sense for one reason or another. We note these changes and set them aside until we bring a group of them before the Board as a Text Amendment for approval. The purpose of this request is to update pieces of the Development Code in an ongoing effort to clarify the language and make it easier to interpret. The Planning Commission is tasked with making a recommendation to the Umatilla County Board of County Commissioners.

#### TESTIMONY

**Public Agencies:** Dave Krumbine, Umatilla County Surveyor submitted comments. Mrs. Johnson stated that the change Mr. Krumbine requested is located at the top of page 10 of the Proposed Code Updates document, update #11 (Clarify Replats for Subdivisions and Land Divisions; UCDC Section 152.695). He is requesting to add an additional sentence after the strikethrough text, before the part that states, "This subchapter is intended to implement the requirements of <u>ORS 92.180</u> through 92.190." For clarification purposes, Mr. Krumbine asked that we add a sentence stating, "A Replat

includes a change in an exterior boundary of a Subdivision or Partition Plat." Additionally, on page 21, update #25 (Update Type I Land Division Final Plat; UCDC Section 152.669(A)(2)) and page 31, update #26 (Update Type II Land Division Standards; UCDC Section 152.684(B)(1)) of the Proposed Code Updates document, specifications for submitting the final subdivision or partition plat include, "...leaving a three inch binding edge". Mr. Krumbine asked that this language be removed from both sections. The process has changed and the three inch binding edge is no longer necessary. Mrs. Johnson stated that the changes requested by the County Surveyor will be included in the final document sent to the Board for approval.

Commissioner Rhinhart asked if there are any Legislative changes included in this request. Mrs. Johnson replied no.

Chair Danforth asked for clarification about the language used on page 7, update #6 (Modify Dimensional Standards; UCDC Section 152.119(B)). She stated that buildings and dwellings are not the same. She pointed out the part that reads, "...except buildings may be constructed with two stories, not including a basement." She suggested replacing the word *buildings* with the word *dwellings*.

Chair Danforth called attention to an error on page 23, update #26 (Update Type II Land Division Standards Section 152.684(F)(2), Clean Version (2). The third sentence in the paragraph states, "Circle drives (cul-de-sac) are turnarounds shall be improved...." The word *are* should be changed to *and*. Mrs. Johnson made a note to correct this in the final document sent to the Board.

Chair Danforth asked for clarification on page 23, update #26 (Update Type II Land Division Standards Section 152.684(F)(3)) in the Clean Version of subsection (F)(3). The language states that, "A recorded easement providing access to four or more parcels, or that potentially will serve additional parcels or lots, or will be an extension of a future road plan, shall be required to meet the County Road Standards as provided in UCDC 152.648(D)." Chair Danforth asked how staff would determine if an easement might potentially serve other parcels. Mrs. Johnson stated that there have been challenges with access to properties after multiple land divisions are made over time. If we don't plan ahead for potential development we may end up with a lack of substantial access to internal parcels, resulting in the inability for further development in the area. She added that this does not apply to EFU zoned parcels.

Chair Danforth called attention to an error on page 25, update #26 (Update Type II Land Division Standards Section 152.684(I). The first sentence in the paragraph states, "The land division must considers energy conservation measures...." The word *considers* should be changed to *consider*. Mrs. Johnson made a note to correct this in the final document sent to the Board.

Chair Danforth closed the hearing for deliberation.

#### **DELIBERATION & DECISION**

Commissioner Rhinhart moved to recommend approval of Umatilla County Text Amendment #T-19-079, Umatilla County Development Code updates with additions from the County Surveyor and edits captured at the Planning Commission hearing, to the Board of County Commissioners. Commissioner Tucker-Hasenbank seconded the motion. Motion passed with a vote of 6:0.

#### **MINUTES**

Chair Danforth called for any corrections to the minutes from the January 24, 2019 meeting. Commissioner Salter stated that he was present, but not named in the *Commissioners Present* section. Tierney Dutcher, Administrative Assistant, stated that she would made that change in the final adopted minutes. Chair Danforth moved to approve the minutes as written. Motion carried by consensus.

#### **ADJOURNMENT**

Chair Danforth adjourned the meeting at 9:28 p.m.

Respectfully submitted,

Tierney Dutcher Administrative Assistant